

## Contents

	Foreword	4
	Executive summary	6
In	troduction and preparing a LIP	.12
	Introduction	13
	Local approval process	14
	Statutory consultation	15
	Statutory duties	.17
	Draft SEA	17
	Draft EQIA:	18
	LIP approval	19
	Local context	21
	Changing the Transport Mix	28
	Borough objectives	33
M	ayor's Transport Strategy Outcomes	35
	Outcome 1: London's streets will be healthy and more Londoners will travel actively	.36
	Outcome 2: London's streets will be safe and secure	59
	Outcome 3: London's streets will be used more efficiently and have less traffic o	
	Outcome 4: London's streets will be clean and green	79
	Outcome 5: The public transport network will meet the needs of a growing London	
	Outcome 6: Public transport will be safe, affordable and accessible to all 1	03
	Outcome 7: Journeys by public transport will be pleasant, fast and reliable 1	108

	Outcome 8: Active, efficient and sustainable travel will be the best option in new developments	
	Outcome 9: Transport investment will unlock the delivery of new homes and joint and investment will unlock the delivery of new homes and joint and investment will unlock the delivery of new homes and joint and investment will unlock the delivery of new homes and joint and investment will unlock the delivery of new homes and joint and investment will unlock the delivery of new homes and joint and investment will unlock the delivery of new homes and joint and investment will unlock the delivery of new homes and joint and investment will unlock the delivery of new homes and joint and investment will unlock the delivery of new homes and joint and investment will unlock the delivery of new homes and joint and investment will unlock the delivery of new homes and joint and investment will unlock the delivery of new homes and joint and investment will be a second and investment will be a s	
	Other Mayoral Strategies	. 125
I	he Delivery Plan	. 126
	Introduction	. 127
	Linkages to the Mayor's Transport Strategy priorities	. 127
	TfL Business Plan	. 132
	Sources of funding	. 133
	Long-Term interventions to 2041	. 137
	Three-year indicative Programme of Investment	. 145
	Supporting commentary for the three-year programme	. 147
	Risks to the delivery of the three-year programme	. 151
	Annual programme of schemes and initiatives	. 155
	Risk assessment for the annual programme	. 159
	Monitoring the delivery of the outcomes of the Mayor's Transport Strategy	. 163
	Overarching mode-share aim and outcome Indicators	. 163
	Delivery indicators	. 163
	Local targets	. 163

#### **Foreword**

These are exciting times for the transport sector with potentially large changes in the way we travel over the next two to three decades. Providing residents and visitors to Bromley with high quality transport infrastructure to enable them to make choices about the way they travel is at the centre of this third Local Implementation Plan (LIP3) document. I am determined to see the development of new public transport infrastructure in the Borough, to provide new connectivity to other parts of London and Kent, offering the opportunity for continued economic regeneration in Bromley and improved access for visitors to our Borough. In addition to allowing Bromley residents greater and easier access to jobs in Docklands and East London for example.

In Bromley, transport plays a key role in supporting our own Council objectives such as vibrant town centres, maintaining independence, and healthy residents quality environment. This LIP3 strategy sets out how we will deliver new transport infrastructure to support these outcomes in the short and long term. I am especially keen that new transport infrastructure contributes positively to the qualities that Bromley has and what attracts so many people to live and spend time in the Borough.

Much of what is proposed in the LIP3 builds on the good work we have undertaken as a Council. For example KSIs have been reduced by 55% since 2005. We have achieved all Mayoral targets early although we do not intend to rest on our laurels. Through this LIP we a reaffirming our drive to reduce those being killed and seriously injured on our roads with an ambition to reduce this to zero by 2041. This will be challenging to deliver and needs the efforts of many working together, but is the right approach to take for the future.

**CIIr William Huntington-Thresher** 

**Portfolio Holder for Environment & Community Services** 



## **Executive summary**

This document is Bromley's transport strategy for the next three years and is the Local Implementation Plan (LIP) of the Mayor of London's wider transport objectives for London as set out in the Mayor's Transport Strategy (MTS).

In the context of a growing city, Bromley's population is predicted to increase by almost 30,000 by 2032. This level of population growth will present challenges for the Borough's transport networks, to ensure that residents can still move about safely and efficiently to access employment, education, health provision, retail and leisure opportunities. Providing an efficient transport network has a central role in ensuring the quality of life **Bromley** and promoting economic growth across the Borough and Capital.

If this growth in demand for travel were to be accompanied by an equal growth in-car use, congestion and traffic would get worse, with slower journeys for residents and businesses and air deteriorate. To quality will accommodate this increase in demand requires us to make the most efficient use of the capacity we have on our transport networks, through the use of space-efficient modes. Essentially this means that high quality, attractive alternatives to car travel need to be developed to provide aenuine transport choice and to avoid gridlock in the more built-up parts of the Borough. We need to focus on the most efficient use of the available

capacity and encourage residents to choose the most appropriate mode for their particular journey, thereby enhancing the Borough's quality of life, health and local economy.

The Council's high level objectives are set out in "Building a Better Bromley", these are:

- A Quality Environment
- Regeneration
- Vibrant Thriving Town Centres
- Supporting our Children and Young People
- Supporting Independence
- Safe Bromley
- Healthy Bromley

Transport has a key role to play in delivering these objectives, example providing by attractive walking and cycling infrastructure, residents will be able to undertake exercise as part of their everyday routine, such as travelling to the station, improving their health and reducing the chance of disease, thereby supporting independence and healthy promoting а Bromley. Similarly, whilst the Borough does not have the same air quality problems as inner and central London, the Council will work to maintain and improve its air quality in a targeted way that supports the ambition for a Quality Environment and Healthy Bromley.

The Mayor of London has set an ambitious target for 80 per cent of all trips in London to be made on foot, by cycle or by public transport by 2041, compared to 63 per cent today. This is not a one size fits all target for the

whole of London and instead, there are specific mode share targets for each borough, which contribute to the overall 80% target. In the case of Bromley, the target is for 60% of trips to be made by public transport, walking and cycling by 2041. A shorter-term mode share target is for 47% of trips to be made by those sustainable modes by 2021. percentage represents a 1 point public from the current change transport, walking and cycling mode share of 46%.

As an outer London Borough, a number of destinations in Bromley are with low rural in nature Public Transport Accessibility Levels (PTALs); these areas have higher levels of car ownership and are often dependant on the car for access to employment, education and services. Therefore, without investment in new public transport connectivity, improved weekend and bank holiday services alongside walking and cycling investment, the potential to achieve mode shift will not be met with residents still reliant on private vehicles to make trips that are currently inconvenient and significantly longer by public transport.

The strategy sets out how Bromley will deliver the MTS locally for the benefit of residents in the long term. There is great potential for walking and cycling in Bromley so the Council will seek to work alongside TfL to deliver high-quality strategic cycle network routes in the Borough, something which has already begun with the proposed Quietways. It will also look to deliver a

series of local routes including upgrades to the existing London Cycle Network to create routes that serve town centres, stations and act as feeders to the strategic cycle network. For the user, there will be difference between the quality of these routes with the Council planning both strategic and feeder routes to be included in the new unified Londonclassification wide network cycle proposed in TfL's Cycling Action Plan. complemented be investment in cycle parking and small scale local schemes to reduce barriers to cycling. Town Centres of Cycling Potential have also been identified where localised interventions will be implemented to address barriers to cycling.

Consideration will also be given to how an electric bike hire scheme can be implemented working with private sector partners to open up cycling to a wider range of people and address barriers to cycling locally.

Walking is already a popular mode of transport in the Borough and to unlock further potential for walking the Council will continue to invest in improved footways and new crossing facilities including on the Walk London network to make walking an attractive and enjoyable choice for local trips. Walking investment will also directed towards promoting walking to school to reduce the negative traffic and parking impacts associated with the school run and promote healthy, active lifestyles from a young age. Local Neighbourhood schemes will also be developed to promote active travel and reduce the fear of road danger. At a more transformational level, the Council is also seeking funding for a Liveable Neighbourhood in Shortlands Village that will improve road safety, deliver attractive infrastructure for active travel and improve the public realm of the village centre to support the Building a Better Bromley priority of vibrant centres.

The LIP3 reaffirms the Council's long commitment to make term the Council's roads safer by adopting the Zero KSI ambition of no deaths or serious injuries on the roads by 2041. This is a challenging target and one that the Council can't achieve alone. However the Council will play its part by working to improve safety at cluster sites, especially for vulnerable road users who make gu disproportionately high number of those Killed and seriously Injured (KSI) compared to their mode Through a targeted approach to the use of 20mph speed limits, Bromley aims to use them in the areas of highest risk where active modes are most prevalent. The Council's Road Safety Team will also continue to develop and innovate in its successful and winning education award programme to encourage safe use of roads and smarter travel choices.

Reducing the impact of excess parking are key Council priorities. Therefore to manage demand the Council will continue to develop the car club network to encourage residents to think more about their mode choice and to reduce car ownership and use, by providing residents with the choice of a car when they need one as part of the modal mix. By enabling residents to choose to own fewer cars and enjoy the cost savings this brings, there will be less demand for overstretched supplies of parking, addressing a key resident concern. The Council will also look to work with communities to develop proposals for parking controls such as CPZs or parking charges around stations and town centres to reduce the impact and better manage parking around these high demand areas.

The Council will also seek to develop the car club offer for businesses to allow them a greater choice of low emission vehicles at an affordable cost. Working through Business Improvement Districts, the Council will seek to work with local businesses to make deliveries more efficient and reduce the impact of freight on peak hours' traffic and the reliability of the network.

The Council will focus initiatives to reduce the impact of air pollution in the areas of highest exceedance, primarily within the Air Quality Management Area (AQMA) or where vulnerable people may spend significant amounts of time, for example, schools. These interventions will be developed in detail in the Council's Air Quality Action Plan review which will be assessing how various Air Quality issues miaht be tackled most effectively in future years. From a

transport perspective, the Council will participate in the London anti-idling campaign when funded by the Mayor's Air Quality Fund. The Council has set out its time-line for the continued introduction of alternative fuel vehicles into its own and its contractor's fleets that to reduce emissions where costeffective, practical and reliable. The Council will continue to develop the electric vehicle charging network in Bromley with the roll-out of a range of points including Rapid charge points, Standard chargers and consideration given to Lamp Column chargers. Particular focus will be given to working with Business Improvement Districts to encourage their members to switch to cleaner vehicles and promote alternatives such as public transport for staff travel. This will be backed up by the delivery of Rapid Charge infrastructure at key industrial and town centre locations throughout the Borough.

The Council will also seek to reduce emissions from on street car club vehicles, requiring suppliers to move to hybrid and electric cars and vans. It will also lobby TfL to speed up the greening of its own fleets, notably the bus fleet in outer London. Tree planting as part of transport schemes will also act to provide a green lung to capture pollutants and improve the environment with shade and shelter.

The provision of efficient and highquality public transport is a key priority for the Council, especially the fast rail links to central London from the Borough's town centres. However, a key challenge is to provide additional these services capacity on accommodate growth, especially in Bromley Town Centre. Also, orbital public transport connectivity from many areas of outer London is poor, creating conditions where the car is the default choice for many of these trips. Therefore providing frequent, fast convenient and reliable transport on key orbital routes will play an important role in mode shift and reducing congestion and traffic volumes in the Borough and outer London.

A further key connectivity gap is between Bromley town centre and Canary Wharf /Docklands. Improving connectivity on this corridor is a key priority because it will improve residents' access to jobs and support the Council's regeneration of office space. The Council is, therefore, looking to work with TfL and other industry partners to develop deliverable and cost-effective solutions that offer fast, frequent and convenient public transport services at an affordable cost for funders.

Considering connectivity to the wider south east region, journeys from Bromley to North West Kent are often slow and circuitous. The Council, therefore, supports proposals from Network Rail's Kent Route Study for a direct service between Bromley and Ebbsfleet International. **Improving** connectivity on this corridor by rail will importantly reduce act to car dependency in this part of Kent and

open up employment and leisure opportunities including in the proposed Paramount Leisure Resort on the Swanscombe peninsula.

The way that the rail network has developed has meant that much of it is not accessible to those with mobility issues, heavy luggage or travelling with young children. The Council is supportive therefore strongly measures to make the rail network more accessible and will lobby for funding to make more of the Borough's step-free. This will stations complemented by the Council's own station access improvements on the routes to stations.

Buses form an important part of the Borough's public transport network and could be further developed, incrementally, based on changes in demand. The Council, however. wishes to work closely with TfL to develop the network and new and innovative bus services. The Council will seek to work with TfL to support the potential limited-stop bus corridor identified in the MTS between Beckenham and Bexleyheath, which with the London Tram connects network at Beckenham Junction. The Council will also seek to work with TfL to understand whether there is a case to provide interchange opportunities between this corridor and the Elizabeth Line at Abbey Wood.

To support the development of the Biggin Hill Strategic Outer London Development Centre (SOLDC) including proposals such as a new

Hotel and Aviation Technology and College. to reduce car dependence along with minimising any increase in car-borne trips as a result of the development, the Council will work with TfL to improve bus reliability through Keston Mark junction, making buses more competitive with car journey times, offering an attractive alternative to driving. In addition to this, the Council would like to see whether express or limited-stop services to the SOLDC could reduce car-borne trips that the employment and expected education growth in this area will create.

The Council will also lobby TfL to improve bus services throughout the Borough, notably to improve weekend services, improve connectivity with hospitals, provide good connectivity to new developments and provide new school bus routes. Promoting and expanding public and active travel options for school journeys is essential to reduce school-run trips which cause congestion, local parking issues and safety concerns at the beginning and end of the school day. Based on past experience the Council has observed the difficulty in changing established travel modes. Each year a new cohort of residents reach adulthood and the possibility of switching to car travel. A good experience of public and active travel during education should make these the default travel options later in life. It should also maintain good health.

An efficient, convenient and reliable bus network is essential in providing a good public transport experience in the Borough and in many areas of the Borough that aren't served by rail or tram, buses are the only form of public transport available. In such cases, they play a vital role in reducing car dependence and isolation for those without access to а car. So maintaining and expanding a reliable network is important in providing a quality public transport network. This includes tackling longstanding issues with bus reliability, particularly in rural areas and those areas only served by one or two low-frequency routes. Whilst much of this rests with the operators, the Council will play its part by undertaking schemes to reduce congestion bus and on routes reviewing existing bus priority measures.

Public transport investment will be linked to housing development which

is detailed in the Council's Local Plan. By focusing growth in the areas of highest accessibility the impact on the Bromley's network road can minimised. The Council recognises that achieving its housing targets will be likely to mean some residential development also occurring in areas with lower PTALs. The Council may also seek developer contributions, in line with its adopted Planning Obligations SPD, to improve transport infrastructure serving the development, although, given the pressure that this growth will put upon existing transport networks, the Council will also lobby TfL, Network Rail and other funders to deliver new public transport capacity and connectivity.



#### Introduction<sup>2</sup>

This chapter sets out the local policy context for the third round of LIPs. It Bromlev's detailed covers interpretation at a spatial level of the projects that will be required to achieve the overarching mode share targets and Mayor's Transport Strategy (MTS) outcomes as well as setting out broad approaches and local policies which will help deliver the MTS and inform the development of schemes. The also considers the link chapter between the LIP and other kev frameworks against which the Council plans and delivers local services.

During the development of the LIP, the Council has made use of a wide evidence base and analysis of local and issues. needs The spatial interpretation, policies and approaches set out under each of the MTS outcomes in this chapter have been developed within the wider context of the MTS vision, the MTS Healthy Streets Approach and the MTS policies, proposals and outcomes.

This Local Implementation Plan (LIP) is a statutory document, prepared under Section 145 of the Greater London Authority Act 1999. This sets out how the

Council proposes to implement the Mayor's Transport Strategy (MTS) as well as contributing to other locally and sub-regionally important goals. It has been developed in accordance with Guidance on Developing the Third London Local Implementation Plan and with reference to the MTS itself as well as taking account of the transport elements of the draft London Plan and other relevant Mayoral and local policies.

This document is the third LIP for the London Borough of Bromley and covers the period 2019/20 to 2021/22 including delivery proposals for this period. It also sets targets and outcomes that Bromley is seeking to achieve with the most detailed delivery plan provided for the first year under which the LIP3 will apply, 2019/20. Furthermore, it includes references to longer-term aspirations the Council believes are necessary to achieve the MTS outcomes by 2041.

Bromley's LIP3 identifies how the Council will seek to work in a locally appropriate manner to achieve the MTS objectives of:

- Healthy streets and healthy people
- A good public transport experience
- New homes and jobs

As already described, the Council's mode share target for 2041 is for 60% of resident trips to be made by public transport, walking and cycling by 2041. Whilst this is ambitious it recognises

13

<sup>&</sup>lt;sup>2</sup> Requirement R2: Boroughs are required to include in their LIP an explanation of the statutory background of the LIP process.

the nature of many parts of the Borough, where walking, cycling and public transport is unlikely to be viable modal choices for many residents or is unsuitable for the type of journeys being made. We need to focus on the most efficient use of the available capacity and encourage residents to choose the most appropriate mode for their particular journey, thereby enhancing the Borough's quality of life, health and local economy.

Major transport investment in the next few years makes this target attainable although the quality of infrastructure provided is essential to successfully achieve this short term target.

To achieve the 2041 target will require significant investment in the Borough's public transport and cycling network and the Council has concerns about the limited scope of proposed public transport investment in outer South and South East London especially in relation to new connectivity to the East of London and other town centre destinations in outer London. It is also important to recognise that this also applies to the connectivity destinations and Town Centre's in the London Borough of Bromley residents of surrounding boroughs. Realistically journeys of the shortest distance are more likely to completed by public transport, cycling or walking and so it is a key focus to provide attractive alternatives to switch unnecessary short trips from cars. This LIP, therefore, seeks to support the Building a Better Bromley Priorities of Vibrant Town Centres. and

Regeneration to ensure that the Borough's town centres act as destinations right, their in own reducing the need to travel long distances for employment, leisure and purposes and therefore shopping making active modes a more viable option. For those visiting Borough destinations new public transport, connectivity will be key to supporting regeneration and reducing car trips into town centres.

The document also outlines how the Council will work with TfL and other stakeholders such as Network Rail, to assist with delivering the outcomes, polices and proposals of the MTS in a locally appropriate way that supports the quality of life, health and economy of the Borough.

## Local approval process<sup>3</sup>

As part of the development of the LIP3 document, a small working group of Members chaired by the Chairman of the Environment & Community Services PDS met to inform and debate approaches to the challenges and objectives as set out by the Mayor.

The LIP3 was considered by the Environment Policy Development and Scrutiny Committee on 10<sup>th</sup> October

\_

<sup>&</sup>lt;sup>3</sup> Requirement R3: The boroughs are required to outline the democratic processes taken to approve the submission of the LIP at a borough level.

2018 who endorsed it and recommended that the Portfolio Holder Environment permit public consultation to take place. Through this recommendation amendments to the LIP consultation were delegated to the Executive Director in consultation Portfolio Holder with the for Environment.

Following the consultation a report was taken to the February Environment and Community Services PDS committee which summarised the results of the consultation, and sought any further feedback from committee members.

The consultation results have been published on the Council's webpage for the LIP3. This report includes a response to the key issues raised by respondents to the consultation as well as the responses to organisational consultation responses. The LIP changes to the LIP has been approved by the delegation recommended via the October PDS.

## Statutory consultation<sup>4</sup>

The GLA Act 1999 places a duty on all boroughs, when preparing a LIP, to

<sup>4</sup> Requirement R4: Boroughs are required to provide evidence to show that all statutory consultees and any other organisations/groups have been engaged with during the formal statutory consultation period. They must also demonstrate how the views of their consultees have been taken into account.

consult with the following organisations:

- The relevant Commissioner or Commissioners of Police for the City of London and the Metropolis
- TfL
- Such organisations representing disabled people as the boroughs consider appropriate
- Other London boroughs whose area is, in the opinion of the council preparing the LIP, likely to be affected by the plan
- Any other body or person required to be consulted by the direction of the Mayor.

The Council undertook a consultation exercise between 5<sup>th</sup> November 2018 and 13th January 2019, The draft LIP3 had a dedicated webpage on the Council's website (https://www.bromley.gov.uk/localimple mentationplan) where it and associated documents were available to be downloaded, along with details of how to respond to the consultation. Response to the consultation was intended to be as straightforward as possible with a simple online survey, although there was the option to send more detailed comments by email or post should someone wish to.

Additionally, a total of 526 bodies were directly consulted, including the statutory consultees mentioned above. Representatives of all direct consultees were contacted by post or email. It was also made known that the

consultation was available on the Council's website. Consultees were be able to request a printed copy of the documents if they required them.

To generate as much interest as possible amongst the general public, the Council published a <u>press release</u> which was shared on the Council's Facebook and Twitter accounts. This was reported in the News Shopper, Bromley Times and Bromley Borough

News. Furthermore, information about the consultation was included in the Bromley Winter Newsletter which was emailed to around 50,000 residents who have provided their email addresses to the Council for this purpose.

The direct consultees fall into a number of broad categories as follows:

Statutory consultee	Number consulted
TfL	1
Police	2
Disability groups	5
Local authorities	10
Non-statutory consultee	
Emergency services	3
National agencies	5
Transport groups and operators	29
Business groups	10
Community groups	22
Friends of Groups	37
Residents' groups and associations	194
Other groups	197
Other	11

A report of the consultation results with changes that have been made to the final LIP3 document will be taken to PDS and published on the council's website.

## Statutory duties<sup>5</sup>

The Council has taken into account all the statutory duties and processes as set out in the requirements in the GLA Act in the preparation of this LIP.

The Council has met its statutory duty and conducted а Strategic Environmental Assessment (SEA) and, as recommended, an Equality Impact Assessment (EQIA) on the proposals LIP. contained its The LIP in Outcomes and programmes have been assessed for both purposes.

The SEA, including a non-technical summary and an EQIA, were available to view on the Council's website during the consultation period and comments are invited on the two documents.

<sup>5</sup> Requirement R5: There is a requirement to undertake a Strategic Environmental Assessment and it is recommended that an Equalities Impact Assessment is also done (which addresses the borough's Public Sector Equality Duty). The boroughs are required to consider whether it is appropriate for the LIP to

be assessed against other matters, for example crime and disorder, health, economic and business issues, air quality and climate change. The final SEA and final EQIA will remain on the website alongside the final LIP document and links to relevant committee reports. Subsequent to the consultation on the draft LIP3 and the Environmental Report, a SEA Adoption Statement will be prepared.

The Council has reviewed both the draft LIP3 SEA and EQIA in the preparation of the final LIP3. The overall assessment was that the LIP would make a positive impact on the Environment and Equalities so it is not thought that changes are required to LIP response in to assessments. A summary of the key conclusions of these assessments made during the assessment of the draft LIP is provided below, which the Council has considered when producing the final LIP.

#### **Draft SEA**

#### **Air Quality**

It is considered that there is the potential for minor negative effects on air quality in the short term arising during construction phases of the programmed works. However, project level mitigation should ensure that no significant negative effects arise from construction activities.

#### **Biodiversity and Geodiversity**

The LIP3 is considered overall to have positive effects for air quality in the borough. This will bring indirect positive effects for biodiversity,

including a reduction in the effects of nitrogen deposition and ground-level ozone on ecosystems. The proposed green infrastructure including targets for new street trees will help enhance the biodiversity linkages along key transport corridors in the borough, supporting borough-wide ecological networks.

#### **Climate Change**

The LIP3 is considered to proactively manage the pressures of forecasted growth on transport infrastructure to reduce the potential for significant negative effects in terms of emissions, with the potential to deliver long term positive effects for climate change.

## Historic Environment and Landscape

Whilst there are potential negative impacts in the short term resulting from construction phase of transport infrastructure, in the longer term from increased noise and light pollution and poor design, these can be mitigated at the project level. Overall it is likely that the initiatives proposed by the LIP3 will in many respects support the integrity of the historic environment and landscape/ townscape quality by helping mitigate the impacts of new development areas from transport.

#### **Land, Soil and Water Resources**

The LIP3 is not considered likely to lead to significant negative effects in terms of land, soil and water resources in relation to landtake or soil quality.

#### **Communities**

Without the Bromley LIP3, it is forecast that such growth could lead significant negative effects for communities in Bromley. Therefore in the context of population growth, all of the programmes proposed through the LIP3 are considered to positively affect communities in the long term through reduced congestion on the highways network, improved connectivity and accessibility, enhanced opportunities for sustainable transport including active travel opportunities, improved safety and reduced road danger and reduced impacts of inappropriate and unsafe parking.

#### **Health and Wellbeing**

The programme of works proposed through the LIP3 may potentially negatively affect health and wellbeing in the short term, during construction phases but these can be minimised through project level mitigations. Overall the LIP3 proposals will bring a range of benefits for the health and wellbeing of residents in Bromley through focus on enhancing accessibility to services, facilities and opportunities by non-car modes and promoting enhanced active transport links.

#### **Draft EQIA:**

The findings of the initial EQIA were that the draft LIP3 did not have any disproportionate or differential negative impacts on any one demographic group and can help to mitigate barriers and advance equality of opportunity for specific groups using the transport network.

Specific benefits are likely to be realised through a reduction in road accident casualty rates which disproportionately impact children, young people and young male drivers. Increased levels of travel sustainable modes will lead to more physical activity and associated health benefits. as well as increasing opportunities for local services and facilities. Walking and cycling links to public transport help to increase access to opportunities further afield for all groups with regards employment, education, healthcare and recreation. Reductions in car use and increases in walking and cycling also lead to cleaner air which has a benefit for more vulnerable groups including children. Therefore changes to the LIP are thought to be required on the basis of this EQIA.

## LIP approval<sup>6</sup>

The draft LIP was submitted to the Mayor of London on for approval 18<sup>th</sup> February 2019.

<sup>&</sup>lt;sup>6</sup> Requirement R6: Boroughs must meet all of the following requirements for the submission of their LIP set out below under the following headings: a. Name of document b. Submitting the document to TfL c. Submission milestones.



## Local context<sup>7</sup>

#### **Borough Context**

Bromley is geographically the largest of the 32 London Boroughs, which, together with the City of London, make up the 33 local planning authorities in London. Covering 64 square miles, Bromley borders the London Boroughs of Bexley, Croydon, Greenwich, Lambeth, Lewisham and Southwark, the Surrey district of Tandridge and the Kent districts of Sevenoaks and Dartford.

The Borough has just over 9000 hectares of Green Belt or Metropolitan Open Land (MOL), 120 miles of public rights of way, and over 2,900 acres of council-owned parks and open space. (Taken from the LDP (para 7.3 p37). Housing densities and typologies vary across the Borough, from higher density areas in the North West, to rural areas in the South. The mixture of rural space and suburban development defines much of the Borough's unique character. The Borough also has undulating typography.

\_

#### **Bromley's Population**

The latest (2017) estimate of the resident population of Bromley is 330,909 (estimate based on a capped household size model from the GLA's SHLAA population projections.) Mottingham and Chislehurst North and Cray Valley West have the highest proportion of young people (aged 0-19 years), whereas Copers Cope has the lowest. In turn, Farnborough and Crofton have the highest proportion of elderly people (aged 75 and over), and Crystal Palace has the lowest.

The Borough's population will continue to grow and, it is predicted that by 2031 Bromley's population will rise to 370,369, a 13% increase over fifteen vears. The predicted population increase in the Borough will vary by ward and the GLA ward-led projections estimate that there will be a 39% increase in Bromley Town Centre, a 21% increase in Petts Wood and Knoll and a 17% increase in Kelsey and Eden Park. Authority Monitoring Report (2018)

The proportion of older people in Bromley (aged 65 and over) is expected to increase gradually from 17% in 2017 (57,800) to 20% in 2032 (76,100). This equates to an additional 18,300 older people living in the Borough over the next fifteen years, including 7,900 additional people aged 80 and over. Bromley's Joint Strategic Needs Assessment (JSNA) notes that health and social care planning will need to take account of this rise in older residents. However, transport will

<sup>&</sup>lt;sup>7</sup> Requirement No R7: Boroughs are required to set out the local context including the geographical, demographic and other characteristics of their boroughs, cross-referencing existing policy and context documents as appropriate. Alternatively, please provide web-link(s) to a borough document that contains this information and reference the section and page numbers where this information can be found.

play an important role in keeping people independent and supporting active lifestyles to improve health outcomes.

Bromley's main commercial centres are:

- Bromley Metropolitan Centre
- Orpington Major Town Centre
- Beckenham District Centre
- Crystal Palace District Centre (across 5 boroughs)
- Penge District Centre
- Petts Wood District Centre
- West Wickham District Centre

Each of these centres has a rail connection and is served by buses. Beckenham is also served by the London Tram network.

Additionally, Council the has designated the following as Local Centres in the Local Plan:

- Biggin Hill
- Chislehurst
- Hayes
- Locksbottom
- Mottingham

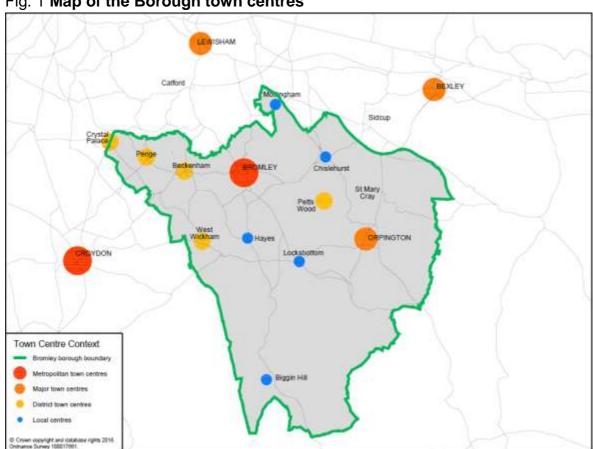


Fig. 1 Map of the Borough town centres

Bromley's Local Plan also sets out the spatial strategy for development in the Borough, as well as areas where protection and more constrained development is anticipated. At a high level, the focus of the spatial strategy is:

- Bromley Town Centre a focus for sustainable growth of retail, office, homes, and leisure and cultural activities.
- Cray Business Corridor the main industrial and business area within the Borough, providing accommodation for a full range of businesses, and improving the offer for modern business.
- Biggin Hill SOLDC a cluster of businesses focused on aviation and high tech related industries.
- Crystal Palace SOLDC.
- Protect and enhance the quality and character of all Bromley's Places.
- Protect and enhance the Borough's varied open spaces and natural environment.
- Improvement of Renewal Areas.
- Maintain and enhance the network of town centres, local centres and neighbourhood parades.

Transport has a major role to play in these areas, not only through supporting regeneration and increasing opportunities for residents but through sustainable development that reduces the overall environmental impact and needs to travel.

Bromley has also identified five 'Renewal Areas,' which include the areas considered as most deprived by the English Indices of Deprivation (2015). Deprivation is measured based on information about income. employment, health deprivation and education, skills/training, disability, barriers to housing and crime. The following places, which incorporate the most deprived areas in line with the Mayoral "Areas of Regeneration," are listed as follows:

- Crystal Palace, Penge & Anerley
- Bromley Common
- The Cray Valley, including the two adjacent 'places' of:
- Cray Valley, St Paul's Cray, St Mary Cray; and
- Orpington, Goddington & Knoll
- Mottingham
- Ravensbourne, Plaistow and Sundridge.

#### **Bromley's Transport Geography**

Bromley is served by a range of public transport modes although the level of service and modal mix is not consistent throughout the Borough, with more densely populated areas enjoying better access to public transport with rural areas having limited options. As an outer London Borough, a number of destinations in

Bromley are rural in nature with low PTAL scores These areas have higher levels of car ownership and are often dependant on the car for access to employment, education and services.

Figure 2 shows ward profiles taken from the GLA data store relating to cars per household, PTAL and cycling to work data to give a high-level view of the transport mix in each ward.

Fig. 2 Ward Profiles

Bromley Ward Names	Cars per Household - 2011	Average PTAL Score - 2014	% Travel by cycle to Work - 2011
Bickley	1.4	2.4	1.3
Biggin Hill	1.7	1.8	0.5
Bromley Common and Keston	1.3	2.3	1.5
Bromley Town	1.0	3.8	1.7
Chelsfield and Pratts Bottom	1.5	2.1	1.0
Chislehurst	1.4	2.1	1.2
Clock House	1.0	4.0	2.1
Copers Cope	1.0	3.3	1.7
Cray Valley East	1.0	2.1	1.1
Cray Valley West	1.1	2.3	1.1

	T		1
Crystal Palace	0.6	4.6	3.2
Darwin	1.7	1.3	0.9
Farnborough and Crofton	1.3	2.5	1.1
Hayes and Coney Hall	1.4	2.3	1.6
Kelsey and Eden Park	1.3	2.7	1.8
Mottingham and Chislehurst North	1.0	2.5	1.1
Orpington	1.2	2.9	1.0
Penge and Cator	0.8	4.2	2.5
Petts Wood and Knoll	1.4	2.8	0.9
Plaistow and Sundridge	1.0	2.9	1.9
Shortlands	1.3	2.7	1.4
West Wickham	1.4	2.2	1.2
Borough	1.2	2.8	1.5
London	0.8	3.8	4.0
-			

#### **Public Transport**

The level of public transport provision varies throughout the Borough, with rural areas in the south of the Borough having limited public transport services. In many cases, the only public transport options available are low-frequency bus routes. The north west of the Borough, lying closest to Central London and the Borough's main town centres, including Bromley Metropolitan Centre, Orpington and Beckenham town centres, have good transport links to central London via the rail network. Beckenham additionally has good westwards connections towards Crovdon and Wimbledon via the London Trams network.

Public transport within the Borough includes bus, trains, London Trams and the London Overground. Bromley has recently benefited from increased frequency of Thameslink services as part of the Thameslink programme and. there are 26 railway stations in the Borough, served by South Eastern, Thameslink and London Overground.

The current system primarily provides radial travel opportunities which are well suited to many residents for employment purposes, so to deliver mode shift investment in new orbital facilities and leisure routes for purposes are required. Whilst other areas of London have or are soon to benefit from major transport investment such as Crossrail 2, Bromley, is currently set to receive no major investment in rail capacity or

#### What is orbital travel?

Orbital travel is travel to destinations in inner and outer London from other inner and outer locations rather than radial travel to and from the centre of London CAZ

new connectivity. The Council is therefore keen to work with TfL and the rail industry to develop the proposals of the MTS for rail in south London in more detail, focusing on capacity and connectivity i.e. new corridors. Without this investment, the potential to achieve mode shift will not be met with residents still reliant on private vehicles to make trips that are currently inconvenient and significantly longer by public transport.

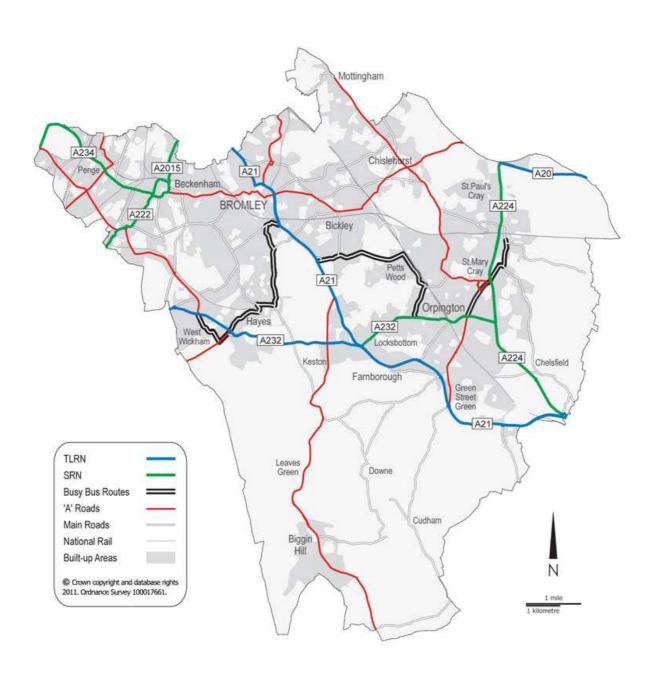
Buses are a key part of the public transport system in the Borough and, along with Trams, account for 10.0% of trips made by residents. There are 61 bus routes in Bromley, providing links within the Borough and to/from destinations in neighbouring boroughs. Some 93% of Bromley's population lives within 400 metres of a bus stop. The Borough's town centres and principal railway stations are relatively well served by buses, although services away from town centres especially in more rural areas are often infrequent, unreliable and do not offer an attractive alternative to car use. At weekends and especially on Sundays some areas have little or nothing in the way of bus services. Bus routes need to evolve as destinations change in attractiveness for residents e.g. new

schools. The Council is therefore supportive of proposals to reallocate underutilised bus capacity from central

London to areas of outer London where it can deliver mode shift and cope with population growth.

#### **Borough Transport Map**

Fig. 3 Map of the Borough's main road network



#### **Cycling and Walking**

The Borough has over 100 miles of cycle ways including London Cycle network routes and is served by National Cycle Network route 21. These routes are predominantly in the north of the Borough although the quality of a number of routes does not meet current standards.

There are 870 miles (1,400km) of footway throughout the borough and the Borough has two walking routes as part of the Walk London Network, The Green Chain and The London LOOP; these are made up of a mixture of footways, footpaths and paths through parks and greenspaces.

#### **Car Ownership**

The lack of public transport in many parts of the Borough and poor orbital connectivity means that car travel remains the main mode share in the borough at 53% (Londoners' trips by borough of residence 2015/16 to 2017/18). This is reflected in the average car ownership level of 1.18 cars per household compared with an outer London average of 1.02. 77% of households have access to one or more cars. Areas of lower car ownership are primarily located in the denser, urban areas of the Borough that are also broadly identified as the most deprived. Provision of good public transport and walking and cycling options is therefore essential to provide access education. to employment and health provision.

# Changing the Transport Mix<sup>8</sup>

With limited road space and an anticipated growth in trips to 2041, limiting any increase in the number of trips made by cars (so that the mode share falls) through the provision of high quality walking, cycling and public transport alternatives, is essential if the Borough is to accommodate predicted growth in demand without suffering serious negative consequences of congestion. Across London, the Mayor has set very ambitious targets to increase the sustainable transport mode share (as already described), however, it is accepted that this will vary across London although the Mayor expects each Borough to reach their own locally appropriate but still ambitious mode share target, Bromley's case, 47% by 2021, as set out in the MTS borough data pack, from a baseline of 46%.

Whilst the PTALs give an indication of the public transport provision of an area, they do not take into account the destination of services. Therefore the higher PTALs are reflective of frequent

overarching aim for 80 per cent of trips to be made by active, efficient and sustainable modes by 2041.

28

<sup>&</sup>lt;sup>8</sup> Requirement R8: Boroughs are required to identify key opportunities for shifting trips and journey stages to walking, cycling and public transport to contribute to achieving the overarching aim for 80 per cent of trips to be

services to Central London, which almost disguises the fact that the Borough suffers from poor orbital connections to other outer London destinations. Providing improved orbital connectivity will, therefore, be a opportunity for mode Bromley is not simply a dormitory borough as it has town centres, employment areas and quality leisure opportunities that make it a destination in its own right, reflected by Bromley Town Centre's status as Metropolitan Town Centre. Economic growth and vibrant town centres are key Council priorities, therefore, new orbital connectivity from other parts of outer London and Kent are vital for supporting Bromley's town centres as destinations and delivering mode shift into the Borough's town centres for both commuting and leisure purposes.

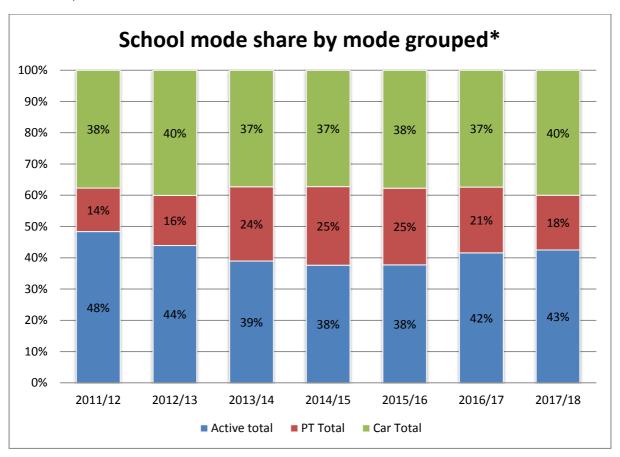
It must also be recognised that the borough is also a destination in its own right and improved connectivity from other boroughs and Kent is also key for mode shift.

The average borough PTAL is 2.8, which is less than the London average of 3.8 which reflects the limited public transport provision in many parts of the Borough compared with much of London. Whilst the average PTAL is

2.8, 14 of the Borough's wards have a PTAL below this, with the lowest being 1.3 in Darwin ward. The higher PTAL areas are located in the north west of the Borough and generally, have the highest development density.

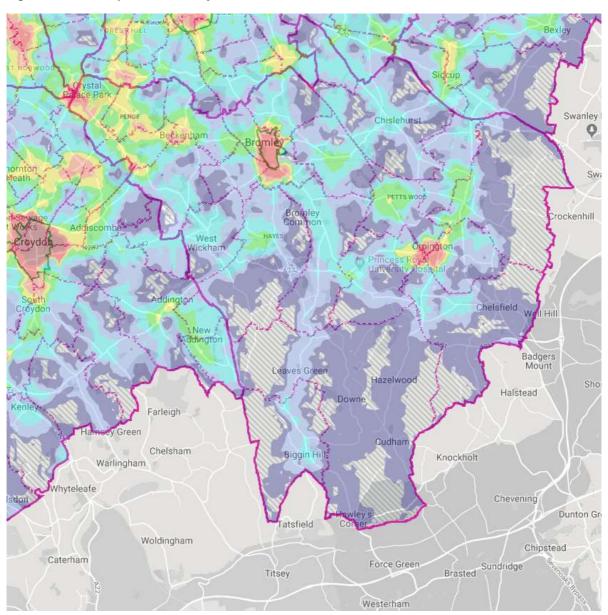
Across London it is estimated that 25% of peak hours traffic is associated with the school run, in Bromley, around 40% of Children are driven to school (Fig. 4). Driving to school creates issues for local residents including peak hours congestion that impacts on the reliability of the bus network and parking issues for local residents as well as concerns about safety, in the vicinity of schools. Providing and adjusting school bus services as the catchment area evolves and schools expand will form an increasingly important part of the Borough's public transport network. Reducing the car mode share for travel to school by promoting mode shift to both public transport and active modes is a key Council objective and is seen as important for encouraging healthy lifestyles from an early age. A good experience of public and active travel during education should make these the default travel options later in life and minimise those who choose car travel when reaching driving age.

Fig. 4 **School Mode Share 2011/12-2017/18** (N.B. rounding means that some totals are over 100%)



- \*Active Total- Walking, Cycling and Scooting
- \*PT Total- Bus, School Bus/Taxi, Tram, Train
- \*Car Total- Car/ Motorbike, Car share, Park and stride

Fig. 5 PTAL map of Bromley





Connectivity to the arowina employment centre of Canary Wharf is also poor. This limits residents' access to employment opportunities in this key growth area and improving connectivity between these locations remains a Council priority. Previous options to extend the DLR to Bromley not yet proceeded, have however. the Council remains committed the aspiration to improved connectivity on this corridor and believes that an extension of the London Overground or Bakerloo Line may enable this through better links to interchange hubs. Additionally, these projects would contribute to the delivery of new homes and jobs in areas where active, efficient and sustainable travel are the best travel options.

Bromley has an extensive network of bus routes, although in the south of the Borough around Biggin Hill and Downe for example, are often infrequent and therefore do not offer an attractive alternative to car use. Furthermore, some of these routes do not run on Bank Sundays Holidays, contributing to higher levels of car trips because no alternatives are available. Enhanced weekend and bank holiday services and frequencies for routes that do run should be considered to both deliver mode shift and open up Biggin Hill and Downe as leisure destinations, supporting accessibility to, for example, the new Biggin Hill Memorial Museum.

Improving reliability of bus services and reducing journey times important factors in increasing bus use, therefore addressing congestion hot spots that impact on bus reliability an important opportunity are improve the quality of the public transport network and deliver mode shift. In order to do this, the Council will look to work with TfL to develop proposals for interventions as part of the Bus Priority Programme. A number of schemes to improve bus reliability have already been successfully delivered, notably series а improvements on the route of the 176 through Penge and Crystal Palace.

As the London Borough covering the largest area, it is often difficult or impossible to reach a destination on a single bus route. The 'hopper' fare has improved the situation, however the Council would also like to explore with TfL the possibility for TfL to similarly reduce the bus fare cost where a bus is used to access other modes of public transport, particularly off-peak.

There is potential for short trips to deliver mode shift and relieve congestion in Bromley through the promotion of cycling and walking as alternatives when high quality walking and cycling infrastructure is provided. However, although there are already a significant number of walking trips made every day in the Borough, unlocking the potential of cycling is a challenge. Bromley's topography areas makes cycling in some

challenging, however, this does not take away from the great potential that exists in many parts of the Borough and therefore delivering safe and highquality cycle routes represent a key opportunity to deliver mode shift. Pedal assisted electric bikes may reduce this as an issue; however other barriers such as the availability of secure storage of these bikes (at home and destination) may still limit the attractiveness of cycling for some.

## Borough objectives<sup>9</sup>

In order to meet the Council's mode share targets, it will be necessary to deliver a new public transport and cycling infrastructure for both long and short local trips, enabling residents and visitors to the Borough to make the choice of not driving, but still having convenient and efficient access to employment and leisure opportunities as well as keeping the Borough's town centres thriving and vibrant destinations.

In order to deliver mode shift, new connectivity along key corridors will be necessary. Corridors prioritised for new connectivity by the Council are:

 Reduced Journey time between Bromley town centre and Canary Wharf

- Higher frequency rail service on Southeastern Metro services to Lewisham
- Reduced Journey times between other boroughs and Bromley to support regeneration and economic growth in the Borough, including emerging plans for office quarter regeneration around Bromley South.


These are long term objectives and it is recognised that they will take until 2041 to be fully realised. In the period of the LIP3 delivery plan to 2022, the Council will aim to work with TfL, Network Rail and other partners to undertake or contribute to studies that provide costed options for delivering the above connectivity objectives.

The bus network is vital for providing connectivity within the Borough and to/from other areas of south London. In some more rural areas of the Borough, it is the only form of public transport available. The Council is, therefore, aiming for an increase in weekend and holiday services serve destinations in the south of the Borough. It is also keen to explore the potential for new types of services to deliver mode shift. Public transport reliability is vital for it to be an attractive alternative for the therefore a key objective is to maintain Bus Excess Wait Time (the additional wait experienced by passengers due compared with the scheduled wait time between buses) at 1.0 minute or less.

<sup>&</sup>lt;sup>9</sup> Requirement R10: Boroughs are required to set objectives that explicitly assist with meeting the Mayor's Transport Strategy aim of increasing the sustainable travel mode share.

To increase the level of cycling in the Borough and to support mode shift for short local trips, the Council will seek to complete the Lower Sydenham to Bromley and Greenwich to Kent House Quietways by 2021/22. This will considerable effort require and sustained investment from both the Council and TfL to deliver high-quality attractive cycle routes. This will be complemented by the Council's own local cycle network expansion which will seek to deliver at least one upgraded LCN route by 2021/22.

A key area of focus for the Council is to shift switchable short local trips away from the car; this will reduce traffic on the Borough's streets importantly improving journey time reliability, releasing road space to make infrastructure for space-efficient modes more attractive. In order to reduce switchable short car trips, it will be necessary to deliver infrastructure that makes other modes more attractive as such new public transport connectivity, a strategic and local cycle network and streets that encourage walking for all age groups are key to the Council's proposals to deliver the MTS objectives. As part of this, it will be necessary to reduce the impact of the school run by shifting school trips from cars to other modes. The Council will, therefore, aim for 50% of travel to school trips to be by active modes and 20% by Public Transport by 2021/22





## Outcome 1: London's streets will be healthy and more Londoners will travel actively

#### Challenges and opportunities

Walking and cycling present significant for opportunities mode shift Bromley. They can. therefore. contribute to reducing congestion on Borough's roads. alongside delivering other health and environmental benefits. It is important that these modes complement each other with schemes that are designed in to benefit both modes. Walking is already a popular mode in the Borough with over 25% mode share. Cycling has seen an increase in mode share in recent years to 1.2% of trips, however, a step-change in the delivery of infrastructure to make cycling an attractive choice is required if its full potential is to be realised.

Undertaking just two ten minute sessions of physical activity per day helps to improve the health of individuals and significantly reduces their chance of succumbing to a number of serious diseases (Fig. 6). Although many people struggle to fit exercise into their daily lives, this activity can be embedded into their everyday routines by walking or cycling short trips or trip stages, including walking to the bus stop and railway station. At present only 30% of the Borough's residents undertake this level of active daily travel.

In the long term, this preventative approach should help reduce the

health burden upon the Council and NHS, and supports the Council's Building a Better Bromley objective of focusing on Wellbeing and Prevention. In the local context, the Joint Strategic Needs Assessment (JSNA) identifies the most common causes of death in Bromley as cancer (29.5% of deaths) and circulatory disease (27.9%), both of which can be minimised through physical activity.

The Borough on average has lower levels of childhood obesity than the London average with 7.8 % of children in reception obese compared to a London average of 10.8% and 16.2 % of children in year 6 compared to a London average of 22.5 %. There are however particular challenges Plaistow and Sundridge, Orpington, Penge and Cator, Cray Valley East, Cray Valley West, Crystal Palace and Clockhouse wards where levels are higher than the Borough average. Furthermore, in Darwin and Mottingham & Chislehurst North obesity levels are higher than the London average amongst children in Obesity levels amongst reception. children in year 6 are above the London average in Crystal Palace, Mottingham & Chislehurst North and Penge & Cator. These locations are broadly correlated with the areas of deprivation identified in the Local Plan.

Fig 6. Disease reduction through Physical activity		
Disease	Reduction in risk of disease through physical activity	
Type 2 diabetes	35–50%	
Depression	20–30%	
Coronary heart disease	20–35%	
Alzheimer's disease	20–35%	
Breast cancer	20%	
Colon cancer	30–50%	

#### The potential for cycling

TfL analysis has shown that the greatest unmet potential for growth for mode shift to cycling is within outer London, where 55 per cent of London's potentially cyclable trips take place. Within this analysis, TfL defined a potentially cyclable trip as less than 10 km (6 miles) for the purpose of commuting.

In total, there are 320,800 potentially cyclable trips per day made by Bromley residents, of which just 3% are currently cycled. There are 400,000 trips with an origin or destination in Bromley that could be cycled, highlighting the importance of good cross-boundary cycle routes. The majority of these potentially cyclable trips are currently made by car rather than public transport.

Just over half (54 per cent) of all current, potentially cyclable trips are made entirely within outer London, therefore the development of an orbital cycle network and local routes that facilitate short intra borough trips is essential to release the potential mode shift and relieve congestion on routes

where public transport alternatives to the car are poor. Furthermore, 64 per cent of the potentially cyclable trips in London have an origin or destination in outer London. The Council will, therefore, continue to lobby TfL for funding and identify suitable opportunities for developer and third-party funding.

Bromley Metropolitan town centre offers significant potential for growth in cycling, with over 40,000 potentially cyclable trips per day either to or from the town centre. Orpington, Borough's second major town centre also has the potential for over 21,000 trips per day. The Council will, therefore, focus on developing and implementing strategic cycle routes to serve both of these town centres. It will also be important to improve local conditions for cycling in the two town centres, by reducing the severance caused by major roads on their approaches. These locations have been identified as Town Centre Areas of Cycling Potential where undertaking a number of interventions that may not necessarily be part of the delivery of cycle routes will be undertaken to

unlock the potential for cycling. Penge and Beckenham have also been identified as a Town Centre Area of Cycling Potential.

There also exists the opportunity to incorporate cycling into longer journeys by cycling trip stages that are currently made by motorised modes. Such trips are generally considered to be cyclable if less than 5km (3 miles), for example, a short car trip made to the local station as part of a rail

commute replaced by cycling. These short cycle trips and trip stages provide an easier way to encourage cycling and reduce traffic volumes than longer trips. Proposals to improve cycle/rail interchange are set out in detail in Outcome 5. However, the potential range of cycling can be extended with cycle technology such as pedal-assisted electric bikes, which may make longer trips more realistically achievable than in the past.


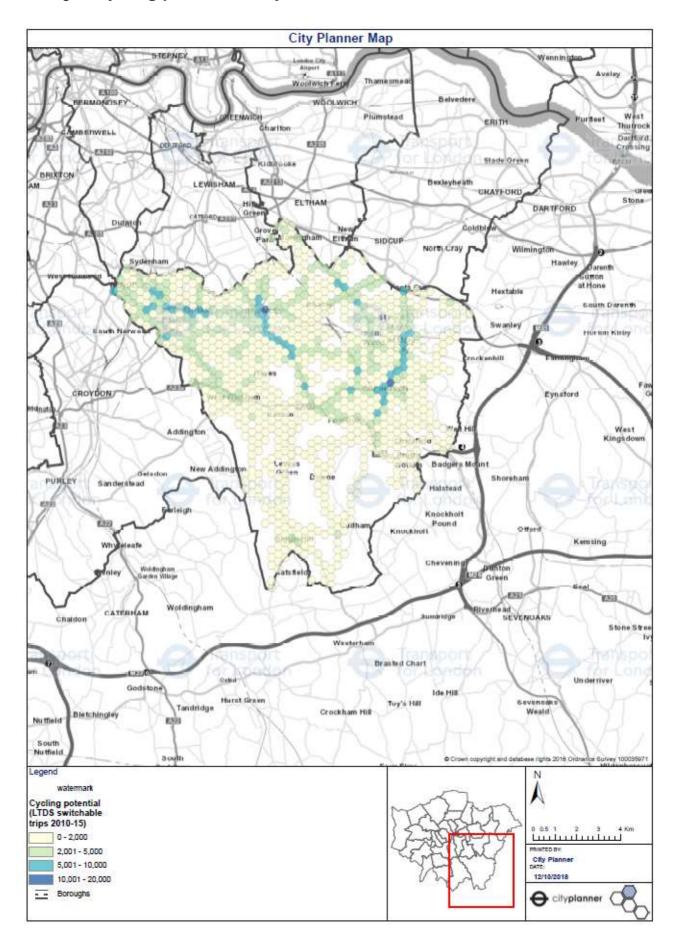


Fig. 7 Cycling potential analysis source TfL



#### **Building a cycle network**

The Council, working with TfL, will continue to develop strategic cycle routes that support London's Strategic cycle network. During the initial threeyear delivery plan, the proposed Greenwich to Kent House and Lower Sydenham to Bromley Quietways will be completed. These are designed to be high-quality cycle routes that will contribute to unlocking demand for cycling in the north west of the Borough where potential for cycling is highest and, of particular importance, they link to five of the Borough's stations, thereby supporting cycle to rail. The Council is also working to deliver pedestrian improvements such as new and improved crossings as part of the Quietways to support the Healthy Streets ambitions. Further extension of these routes would extend the catchment of the strategic cycling network in the Borough and provide opportunities for mode shift, potentially reducing car/motorcycle increasing traffic volumes. space-efficient mode traffic volumes and improving public health.

In the short term the Council will seek extensions of the proposed Quietways in the Borough, the Council will seek for the Greenwich to Kent House Quietway to be extended to the London Borough of Croydon (initially to Norwood Junction), offering an important cross Borough connection and reducing the severance caused by railways in the area. The Council will lobby for the Lower Sydenham to

Bromley Quietway to be extended to Bickley, Petts Wood and Orpington, forming an important east/west spine through the Borough.

Quietway 7 currently ends in the London Borough of Lambeth on the Borough boundary with Bromley at Crystal Palace Parade, Bromley will, therefore, seek to have the route extended into the Borough, reducing across Crystal severance Parade for cyclists. Consideration will also be given to extending the route further into the Borough towards Penge and onwards to link up with the Lower Sydenham to Bromley and Greenwich to Kent House Quietways at New Beckenham.

Continued development of the London wide strategic cycle network in south east London is a priority for the Council and it is important for new routes to serve different areas of Bromley to sustain the attractiveness of the Borough and to avoid increases in car/motorcycle traffic volumes with new developments. Whilst keen to see an increase in Bromley residents cycling it is equally important for other London boroughs' residents to reach destinations in Bromley by cycling or walking as for Bromley's residents to reach destinations out of the Borough or switch to alternative in Borough destinations in order to deliver wider mode shift targets and reduce traffic congestion.

The current extent of the planned Quietway network in the Council is limited, and will need to be expanded if the target of 41 per cent of the Borough's residents being within 400m of the strategic cycle network by 2041 is to be met, from a current baseline of 0 per cent. This is though heavily dependent on TfL bringing forward sufficient funding to enable barriers to cycling to be tackled in an ambitious and locally appropriate way.

Analysis of the prioritised strategic cycling connections from TfL's CYNEMON model shows that there are a number of connections in the Borough classified as medium priority. Development of these connections would provide a network of routes throughout the Borough, with links to neighbouring boroughs, and Council will work with TfL to develop suitable designs. In broad terms the routes to be developed up to 2041 are:

- Catford to Bromley town centre and Farnborough (A21 Corridor)
- Orpington to Sidcup via Eltham, providing connections to Docklands
- St Paul's Cray, Chislehurst to Sidcup, providing connections to Docklands
- Orpington Station to Locksbottom
- Crofton to Petts Wood and A21
- Shortlands to Croydon
- Elmers End to Forest Hill via Penge
- New Beckenham to Streatham

To support growth ambitions in Bromley town centre, in line with the principles of set out in Outcomes 8 and 9 of this LIP and the Council's adopted Local Plan, and traffic reduction, the Council will lobby TfL to prioritise investment in the Catford to Bromley corridor (A21) and respective junction improvements to allow for safe segregated cycle access to the town centre. The Council is also keen to see links from Orpington developed to east London, via Elizabeth line stations and support growth in Orpington town centre.

These strategic cycle routes form an important part of providing genuine transport choice; however, as they are primarily radial need to be complemented by a network of local links and interventions to facilitate easy access to the strategic network and for local trips, where significant traffic reduction potential exists. The proposals for individual routes will vary depending upon the location but may include reducing inappropriate running in residential streets and reducing the dominance of motor traffic to reduce road danger and improve the environment for walking and cycling. Segregation motorised traffic is likely to be a more suitable option on more heavily trafficked streets.

In a number of cases areas of the Borough are already served by the London Cycle Network but this is often of poor quality and poorly signed. Therefore, as part of the delivery of strategic and local routes, these routes will be upgraded and rebranded as part of the London-wide network of high-quality cycle routes.

As a local cycle network, they are intended to link to the London wide strategic network as well as providing easy and safe access to town centres, stations and schools. By facilitating local trips by cycle through the provision of high-quality infrastructure, they will have an important role in relieving congestion and encouraging more residents to undertake active travel on a daily basis.

Local routes including sections of the LCN (once upgraded) that will be given consideration to forming a local cycle network by 2041 include:

- Bromley to Chislehurst via Elmstead Woods
- Kent House to Shortlands via Clock House
- Beckenham to West Wickham
- Orpington to Green Street Green, potential extension to Knockholt and Kent
- West Wickham to Crystal Palace via Elmers End
- Grove Park and Sundridge Park to Bromley town centre
- West Wickham/Hayes to Bromley Town Centre
- Eden Park to Bromley Town Centre
- Upgrades to NCN21
- Hayes to Addington/Selsdon

Whilst no routes are proposed for Biggin Hill due to lower mode shift potential to cycle, consideration will be given to local schemes to unlock short local journeys in Biggin Hill Valley and surrounding villages. Consideration will also be given to how routes can connect to surrounding areas of Kent, which may reduce car trips and "rail heading" into the Borough and London.

The Council fully supports TfL's proposals in their Cycling Action Plan to develop a single brand for all highquality cycle routes in London. However, this unified brand must also include routes delivered and previously delivered by Boroughs such as the local cycle routes proposed in this LIP. The Council, therefore, wants to work with TfL to develop processes for delivering local cycle routes and for their inclusion in the London wide brand of cycle routes, bringing them into the journey planning tools used across London.

#### **Electric Cycles**

The topography and size of the Borough can be a barrier for some people to begin cycling in Bromley. Electric bikes which are a standard pedal bike fitted with a battery and electric motor can help overcome some of these barriers to help people to cycle further, negotiate hills, or just make riding a bike easier.

Council The will investigate opportunities to introduce commercially viable electric bike hire/lease scheme in the areas of highest potential demand for cycling, focused on Town centres and other areas with a predominance of flats and stations. The considerations for the potential demand for these bikes will

include those visiting the Borough for employment and leisure where a car journey could be converted to a rail journey and electric bike hire. Any scheme launched in the Borough will have to comply with TfL's code of practice on dockless cycles.

#### **Dockless Cycle hire**

The market for cycle hire has changed rapidly in the last year with the

expansion of dockless bike operators. The Council will continue to observe developments in the dockless cycle hire market and work with TfL and other Boroughs to develop appropriate and proportionate powers for Local Authorities to control whether and how dockless operators can operate on the Borough's streets. Any scheme launched in the Borough will have to comply with TfL's code of practice on dockless cycles.



Fig. 8 Map of Bromley Cycle Network 2022

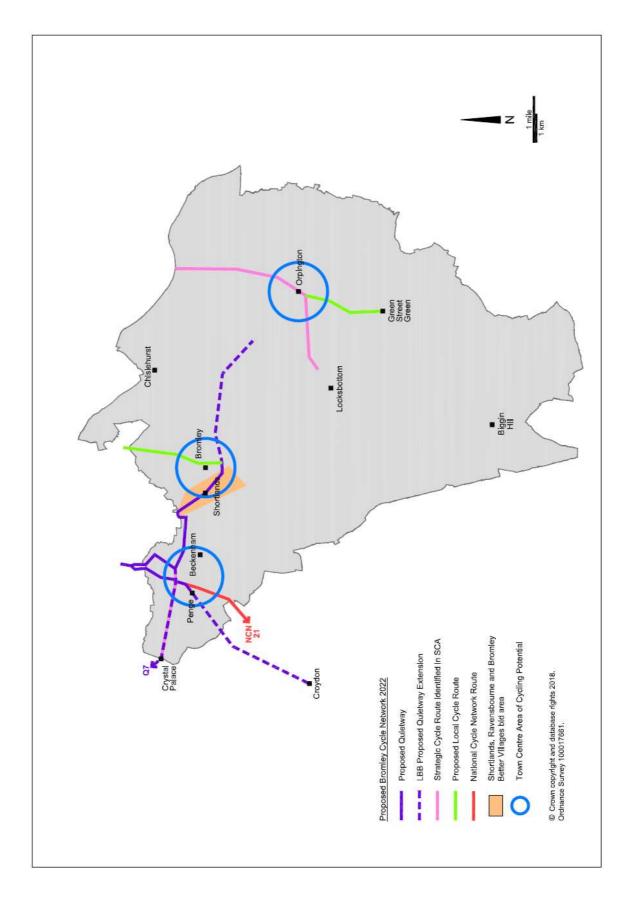
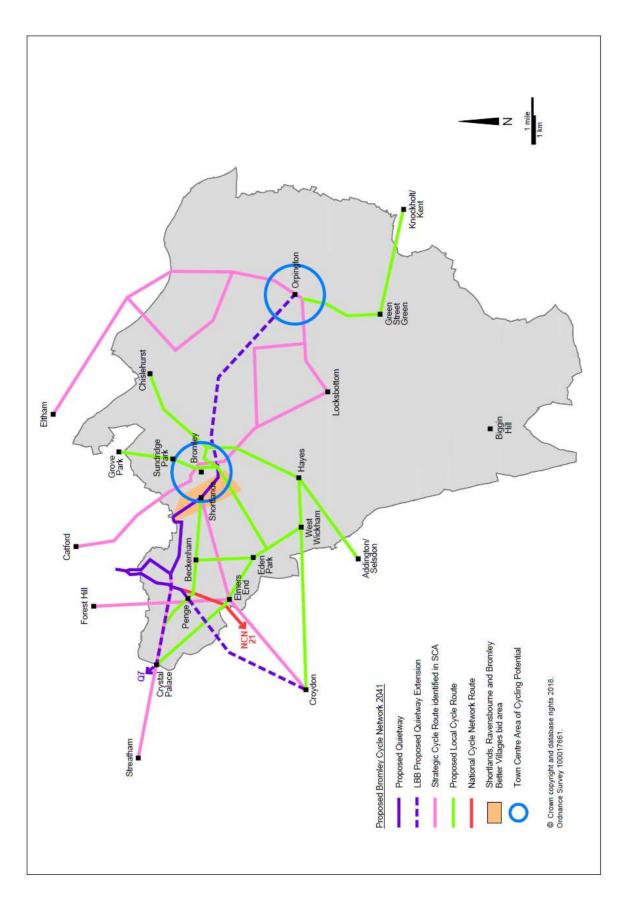


Fig. 9 Map of Bromley Cycle Network 2041



#### **Cycle Parking**

Research for the Council's cycle strategy in 2015, identified residents felt that there was a lack of secure and attractive bike parking facilities available. The bike parking that existed then was often hidden, which did not give confidence that the bike would be safe and secure. Cycle parking in the home is also a major issue, with those living in flats particularly at a disadvantage, which discourages some residents from owning or using a cycle regularly. This is a particular issue in the north west of the Borough, e.g. Crystal Palace, where there are a number of flats and houses converted to flats that lack the outdoor space so addressing this is particularly important because it is an area where residents are likely to switch mode to cycling.

In recent years the situation has improved with investment in cycle parking from the Borough Cycle programme and the Council has continued to invest in this important complementary measure from the LIP budget. It is therefore proposed to continue to roll out both public and residential on-street cycle parking (N.B. Station cycle parking is referred to in Outcome 5).

The Council will continue to introduce on-street Bikehangars, which have been increasingly popular, where there are requests from residents or where there are waiting lists for existing hangers. Additionally the Council will seek to deliver cycle parking for larger

cycles and where suitable, appropriate parking for electric bikes. In addition to this demand led approach, it is proposed to introduce Bikehangars into new areas as complementary measures in new or reviewed CPZs as well as including them in any Liveable Neighbourhood or similar large scale area wide schemes.

Public cycle parking is key to providing people with the confidence that they can securely park their bike close to their destination. The Council will, therefore, continue to introduce cycle stands at key destinations such as shopping parades and will include them into the design of schemes where appropriate. Locations will be chosen to take advantage of natural surveillance and CCTV.

Additionally, the Council will investigate the feasibility and business case for purposing car parking spaces especially in town centre multi-storey for secure cycle parking that users can choose to pay for. This could be on a season ticket basis or pay as you go for those who wish to have a higher level of service/security than on-street parking can provide. It may be possible to market this offer via BIDS to businesses who do not have secure on-site cycle parking for their staff.

Consideration will also be given to how suitable secure cycle parking facilities with charging opportunities for E-Bikes can be provided in town centres and at stations.

#### The potential for walking

Walking provides a good alternative to driving for short local trips, especially within town centres. Walking has the potential for trips up to between 1.5km and 2km (c. 1 mile), depending on age, and as it does not require any special equipment; it is very cheap and therefore essentially accessible to all. There is also potential to promote more walk trip stages as part of a longer trip that cannot be walked in its entirety.

Walking already has a 25% mode share in the Borough demonstrating how it is already considered to be a popular and convenient mode of transport which often forms the first or last mile of a trip. Although the current street network can sometimes make

walking a hostile and intimidating experience that discourages people from walking, including children being allowed to travel independently to school. In the Borough as a whole, there are estimated to be over 97,000 trips that could be walked in addition to over 184,000 that are currently walked by Borough residents.

In both Bromley Metropolitian centre and Orpington town centre there are opportunities for over 6,000 walkable trips to/from each centre. Unlocking the potential for walking to Bromley and Orpington centres as well as others throughout the Borough will form an important part of realising the potentially walkable trips in the Borough and reducing car use for short local journeys.


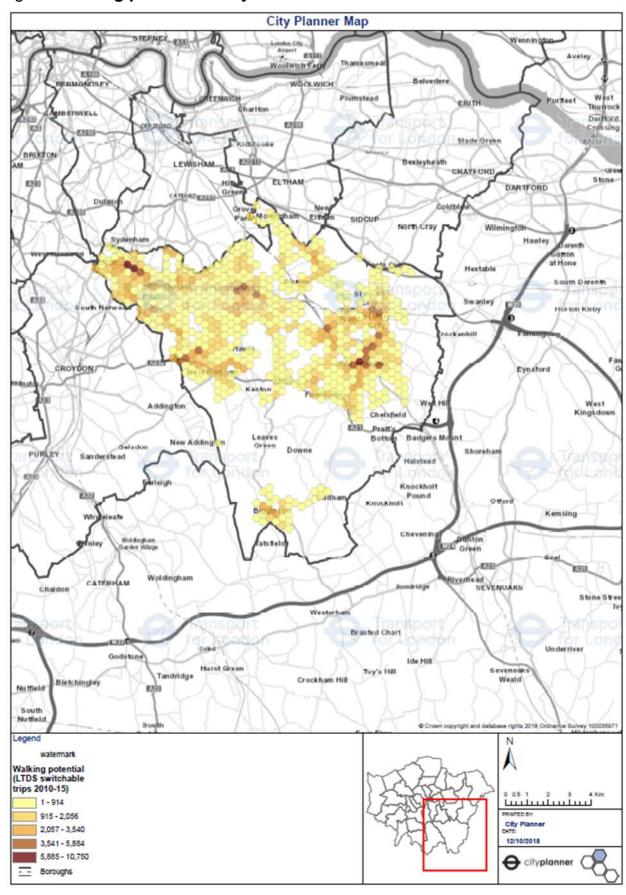


Fig. 10 Walking potential analysis source TfL



#### Walking infrastructure

To unlock the potential for walking it is important to create an environment that encourages people to walk and feeling safe and secure is an important element of that. Walking improvements will be addressed as part of all cycling schemes to ensure that they provide benefits for both modes. Improvements to walking can be very simple, for example, the introduction of kerbs. well-maintained dropped surfaces to reduce the risk of trip hazards, fewer obstacles, including sensibly located columns and signs and tree planting to improve shade and shelter. Simple measures such as these serve to make streets more accessible and attractive thereby helping to create a street that people choose to walk on and spend time in.

Another small intervention that the Council has successfully undertaken in the past and will continue to do is to unnecessary remove clutter consolidate new highway equipment it is installed. This will be particularly important with the installation of Electric Vehicle charging infrastructure to avoid creating access impediments on footways. These small measures should be incorporated into all transport schemes where feasible and it will be necessary to consider how schemes can make environments suitable for independent travel for those with visual impairments and other disabilities.

#### What is pedestrian severance?

This is where transport infrastructure such as major roads or rail lines creates a barrier to the movement of pedestrians across it. For example a major road running through a town centre is difficult to cross and could be said to divide the town centre or community. This can reduce the propensity to make short journeys by foot and reduce the sense of place of an area.

The Council will also seek to identify key severance issues that prevent people from walking and seek to address them with the introduction of new crossing facilities. The provision of new crossing facilities near stations will be an important part in shifting trip stages to walking and can incorporated into wider station access schemes. In order to prioritise investment in new crossing facilities, the Council will utilise TfL's City Planner tool to assess the level of switchable trips in an area and the degree of severance experienced.

The Council already has two walking routes as part of the Walk London Network, The Green Chain and The London LOOP. The Council will seek to continue to maintain these routes and to make improvements where a good case can be made for investment, for example, improving access to a station or town centre as well as enhancing the Walk London Network.

#### **Walking to School**

A key Council priority is to reduce car trips to school through greater uptake of active and independent school These healthy and safe journeys. routes to schools will be created through infrastructure improvements alongside behaviour change education. Work with schools to encourage walking as part of an active lifestyle is particularly important and will aim to ensure that when children reach adulthood they continue to choose active transport modes rather than migrate to car journeys. Providing high-quality routes with crossing facilities on well-used routes across busy roads will permit a greater level of independence for children and reduce issues associated with school pick up and drop off congestion and inconsiderate parking near schools.

Sustainable The Travel: Active, Safe Responsible. (STARS) programme in schools is a key tool for promoting active travel to school and forms the basis for the Council's engagement with schools across Bromley. There is a dedicated School Travel Planning team who have successfully developed working relationships with schools across the Borough. They work closely with the Travel Champion at schools, develop a School Travel Plan, which will address challenges and identify how active travel can be encouraged activities and initiatives through tailored to each School's requirements.

## What are STARS (Sustainable Travel: Active, Responsible, Safe)?

STARS' is a school travel plan accreditation scheme run in 69 per cent of Primary and Secondary schools in Bromley. STARS aims to work with schools, pupils, their families, staff and the wider school community to reduce the number of journeys made by car. STARS offers a framework to reward schools for their achievements at three levels (Bronze, Silver, Gold).

A school Travel Plan is a working document that draws upon survey data to identify ways to promote walking, cycling and public transport as a viable, active and sustainable alternative to using the car. Bromley School Travel Plan Advisors offer a platform of measures designed to reduce congestion on the school run whilst promoting road safety, healthy lifestyles, and environmental awareness.

Where required, we also support schools through the school expansion program, consulting with stakeholders and engineers to create solutions tailored to the individual school's needs.

As part of their school travel plans, schools have the opportunity to highlight any issues or concerns relating to their pupils' journeys to school, parking or congestion via the on-line STARs system. Where requests for infrastructure are


concerned, the Council will then investigate the requested infrastructure enhancements proposed in the travel plan of Gold accredited schools as part of its annual LIP programme. Schools who are either Bronze or Silver STARS accredited will be encouraged to gain Gold accreditation through the investment in their travel to school priorities that the highest level of accreditation can bring.

The types of intervention that should be identified in a School Travel Plan which the Council will consider funding need to contribute to increased active and public transport mode share, reduced car use, improved air quality and improved road safety in line with the Council's Zero KSI aspirations. For example a school might identify the need for a new pedestrian crossing on a difficult street to cross, the need for improved lighting or may wish to have a 20mph limit or part time advisory limit implemented outside their entrances. To help prioritise investment to locations that will have greatest beneficial impact in achieving the outcomes of their LIP and the MTS, the Council will use data from TfL's City Planning tool and GLA's School Atlas.

The Council will also consider implementing School Streets in areas where these can be shown to have a clear benefit to mode share and safety. School Streets, for around 45 minutes at the beginning and end of the school day will play an important role in select cases at promoting active travel to reducing school and vehicle movements in the vicinity of schools where they are implemented. They will be focused on residential streets where school run traffic has the greatest negative impacts. School streets themselves are only part of a healthy route to school. therefore, they are likely to delivered alongside other interventions to improve walking and cycling routes to schools. They may also be delivered of wider part neighbourhood schemes where they support the overall outcomes of that scheme.

In addition to the STARS process, schools will also be encouraged to consider how they can promote active travel and public transport to their staff, the Council may be able to support this through workplace travel planning, building on existing contacts within schools via the STARS process.

Accreditation level	Primary	Secondary
Gold	27%	19%
Silver	29%	11%
Bronze	25%	11%
Not accredited	19%	58%



#### **Neighbourhood based schemes**

To promote walking and cycling for local trips, such as to school and the shops, neighbourhood based schemes that deliver a series of interventions in a neighbourhood (e.g. a series of streets or a town centre) will be developed. These will generally be in the areas of highest walking and cycling potential or where they support the development of cycle routes and walk to school routes discussed elsewhere in this LIP. These schemes will fall into two broad categories, those at a smaller scale developed using LIP funding and those which are transformational over a wider area that the Council will bid for additional funding from TfL to deliver Whilst each project will of course be specific to the area and, importantly, developed with the local communities, these projects will in general aim to;

- Make walking to school independently safer and an attractive choice
- Provide a local network of streets that links to the strategic cycle network
- Reduce severance of major roads for pedestrians and cyclists
- Improve access to and interchange between public transport modes
- Revitalise local shopping parades and district centres, contributing to place making
- Reduce on-street clutter and improve surface condition

- Address local parking issues to manage demand and turnover of parking
- Improve access to green space

smaller Local Neighbourhood schemes will address a number of local issues and opportunities to meet LIP and MTS objectives. Communities often approach the Council with concerns about road danger where this is confirmed, these Local Neighbourhood Schemes are likely to be suitable to address these concerns on a more holistic basis than simply treating an isolated concern. For example, a road danger reduction also take the scheme might opportunity to improve a cycle route in area. introduce improved pedestrian crossings or deliver urban greening and cycle parking example. For further details about the road danger reduction aspect so these schemes Local please see Neighbourhood under schemes Outcome 2.

The Council has already submitted a bid for the 2019/20 round of Liveable Neighbourhoods funding. for the Shortlands Ravensbourne and Bromley Better Villages scheme (SRBBV). This scheme will make improvements for active travel and public transport as well as creating new public spaces. It will allow for improved alignment of the Lower Sydenham to Bromley Quietway and link this strategic route into the proposed local cycle network. It will also address longstanding local about road danger concerns

improving conditions for pedestrians walking to the schools in the area and using the car dominated junctions Shortlands around station. scheme will also seek to improve the transport interchange between bus and rail, taking advantage of DfT investment to make the station fully accessible which complements well a doubling of the Thameslink frequency. Additionally, the Council has submitted bid for Low **Emission** а а Neighbourhood in Birkbeck Village, Clock House; see Outcome 4 Area based schemes for further details.

### Vibrant and attractive town centres

A key Council priority is to ensure its town centres remain vibrant centres for employment and leisure. In recent years the Council has successfully delivered schemes to enhance the public realm of Bromley North Village Beckenham and Orpington, to promote regeneration, support increases in footfall and reduce vacant units along with wider transport objectives of increasing walking transformational schemes. Successful schemes should help create town centre and local parades destinations, making short active trips to the shops and leisure opportunities possible compared to driving longer distances.

The Council will continue to seek funding to improve other town centres and local shopping parades. A key priority is a transformational scheme on West Wickham High Street (A232),

which the Council will lobby TfL for funding to realise. This follows the announcement that West Wickham High Street will be included as a section of the TLRN where measures will be taken to provide increased pedestrian priority due to its High Street function.

To support walking in town centres and access to destinations from transport hubs, wayfinding schemes will be developed. This will allow for the development of local walking routes and improve the experience of visitors to the Borough's town centres. Where appropriate the Council will seek to work with BIDs to develop proposals for town centre wayfinding. Wayfinding for cyclists may also be developed to help clearly sign cycle routes around town centres.

The Council has previously sought to businesses through engage business travel planning process with varied results. Whilst the Council remains open to helping businesses to change their travel behaviour previous difficulties establishing meaningful dialogue means that this is not a priority area for the Council. Instead, the Council will seek to work with the growing number of BIDs, to promote active travel and greater use of public transport to businesses and their employees. The Council will also consider hosting events such as free cycle training and DR Bike sessions for BIDs who are proactively engaged.

#### **Communities**

The Council has previously offered residents the chance to close their streets (where appropriate) celebrate a major national event, such as Royal weddings or the Big Lunch. This has been popular with residents, allowing them to host street parties and bring local communities together. The Council will, therefore, continue to offer this facility to celebrate nationally significant events such as Royal weddings or jubilees. In addition to this, the Council will consider, if they remain very popular events, providing free road closures for the Big Lunch, and potentially, World Car Free Day, to streets who wish to host a high-quality community event that will transform the street for the day and contribute to active travel outcomes. In order to qualify for a free closure for this day. residents will need to submit a brief proposal to the Council outlining the type of event they wish to run on their street during the closure. Examples of

the type of events that are encouraged include community lunches, temporary play streets, and events that promote active travel. Whilst it is intended to offer this facility for the duration of the LIP3 it will be kept under review to ensure it continues to offer good value for money in response to demand.

Outside of this, at other times the Council will permit reasonable closures but a charge will be applied to recover legal costs from the event organiser. Roads around war memorials in the Borough are also closed for free on an annual basis on Remembrance Sunday, supporting local communities' acts of remembrance.

The Council will be open to working with BIDs to develop a programme of weekend road closures to allow town centres and high streets to be used in new and innovative ways, supporting vibrant town centres and communities.

#### **Outcome 1- Borough Objectives**

#### **Proposals**

- Complete the Quietways proposed for the Borough and lobby for extensions
- Deliver a network of strategic and local cycle routes by 2041
- Launch an electric cycle hire scheme
- Deliver cycle parking at key destinations and in residential areas
- Deliver new pedestrian crossings to reduce severance
- Work with STARS gold accredited schools to deliver infrastructure identified in their School travel plan to deliver healthy routes to school
- Maintain and enhance the Walk London network
- Deliver local neighbourhood schemes that respond to local concerns and unlock potential for walking and cycling
- Bid for Liveable Neighbourhoods funding for Shortlands
- Offer free road closures to communities at set times

#### **Objectives**

The key target of Outcome 1 will be an increase in the percentage of residents undertaking at least two x10 minutes of active travel every day. At present only 30% of residents are achieving this, however, although the Borough aspires to achieve 38% by 2021 and 70% by 2041. This is against the context of a growing population so in real terms this is a significant increase in the number of residents travelling by foot or cycle. Furthermore, this will be challenging with an ageing population and the predicted increase in mobility issues in the Borough over the next two decades.

From a baseline of zero, in 2021, the Council will aim for 5% of the local population to live within 400m of the strategic cycle network, significantly increasing to 41% by 2041. To achieve the initial target, the Council will seek to complete the Lower Sydenham to Bromley and Greenwich to Kent House Quietways by 2021/22 but it will take considerable effort and sustained investment. This will be complemented by the Council's own local cycle network expansion which will seek to deliver at least one local cycle route by 2021/22.

To deliver the overarching mode share objective, by 2021/22, the Council will aim for 2% of daily trips originating in the borough made by bicycle and 30% daily trips originating in the borough made by foot.

To support short trips to shops, the Council will aim to have introduced LCDS compliant cycle parking at all locations identified in the Local Plan Town Centre and Shopping Hierarchy by 2021/22.

To improve conditions for walking, a key Council objective is to successfully bid for Liveable Neighbourhoods funding for Shortlands in the bidding round for 2019/20.



#### Outcome 2: London's streets will be safe and secure

#### **Challenges and opportunities**

Reducing causalities is central to Bromley's transport priorities. Council has a good record improving road safety and has focused its efforts in recent years on reducing the numbers of those killed and seriously injured through a programme of treating a number of collision hot spots and successfully delivering a road safety education programme. This has led to significant decreases in KSIs from 1999 and from the 2005-09 baseline used for setting the 2022 target for KSI reduction. Since 2005 KSIs have reduced by 55% which Council's supports the targeted approach to reducing casualties and safety. improving road Although unfortunately as with much of London, since 2014 KSIs have exhibited some small increases, in the context of a growing population and economy.

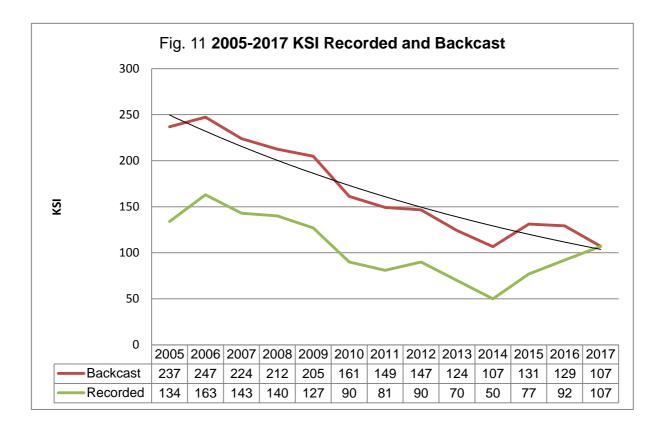
The Metropolitan Police Service (MPS) introduced a new collision reporting system in November 2016 - the Case Overview and Preparation Application (COPA). The City of London Police also moved to the *Collision Reporting And SHaring* (CRASH) system in October 2015. This has had a number of impacts on the data that is available to Transport for London (TfL), and the London Boroughs in the ACCSTATS database for collision investigation.

Under the new systems officers use an 'injury-based assessment' in line with DfT STATS 20 guidance and online self-reporting is available. Both of these changes are expected to provide a better assessment of injury occurrence and severity but have made data collected from November 2016 onwards difficult to compare with earlier data.

TfL commissioned the Transport Research Laboratory (TRL) undertake a back-casting exercise to enable pre-November 2016 data to be compared with post-November 2016 data. These initial backcast estimates include the number of people killed or seriously injured (KSI) for borough between 2005 and 2017 and this data has been used to update borough targets to align with those contained in the Mayor's Transport Strategy, namely 65 а percent reduction in KSIs by 2022 against the 2005-09 baseline, a 70 percent reduction in KSIs by 2030 against the 2010-14 baseline and zero KSIs by 2041. The targets contained in this final version of our LIP have been set against Outcome 2 for Vision Zero to reflect the reporting changes. The level ambition remains unchanged. despite these revised figures.

In addition, the introduction of online self-reporting is expected by the Department for Transport to have increased the numbers of those recorded as injured, as "The principle of online reporting is to make it easier for members of the public to report accidents and it is therefore expected that the introduction of online reporting

number of accidents...".



The Council has continued to innovate, such as the development of the award-winning Driven by Consequences training course for sixth form students, which continues to evolve and now includes hard-hitting immersive content to promote safe driving amongst young drivers.

The Council will continue this focus and take it a step further by supporting the aspiration of the Mayor to achieve Vision Zero of no one killed or seriously injured on the Borough's roads by 2041. This will be a continuation of the Council's long-standing approach to target KSIs which moves to an ambition to have zero KSI. That said achieving such an ambitious target is not entirely within

the Council's control; with the development of driver assistance technologies, safer vehicles including buses are key to achieving the target. The Council will, however, undertake a range of infrastructure and behaviour change education, to play its part in achieving zero KSI.

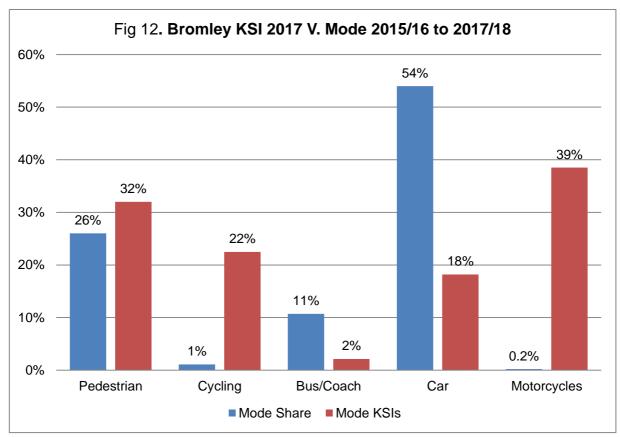
The zero KSI ambition will require schemes that create safe road layouts for all modes. However, when compared to mode share (2015/16 to 2017/18), pedal cycles have a disproportionately high level of KSIs with 22% of KSIs for just 1% mode share. However the fact that 57% of KSIs have a victim in a car or on a motorcycle demonstrates the need to improve safety at cluster sites and

continue with driver education programmes to reduce the borough's KSIs to zero. Motorcycles account for a disproportionately high share of KSI compared to their mode share. The Council will, therefore, take steps to identify causality in infrastructure and behaviours which can then be addressed using reasonable and proportionate measures. The Council will also continue to implement a programme to provide anti-skid surfacing at sites where skidding is a key factor in accidents.

Promoting safe driving also benefits other modes by promoting considerate road user behaviour that takes into account the appropriate speed for the surroundings and the needs vulnerable road users. Fear of collision and road danger is a key reason that people do not cycle therefore improving cycle safety will be an important factor in delivering mode shift. Part of this will include cycle training (Bikeability levels 1,2 and 3) so that cyclists can increase in confidence and also identify and avoid potentially dangerous situations when on the road.

The Council faces challenges with regards to reducing slight casualties, which whilst declining have effectively flat-lined in the past few years.

It is also important to recognise that there are locations where road danger, real or perceived, supressing demand for active travel. thereby reducing accessibility for those without cars and forcing those who would otherwise walk or cycle into cars, contributing further to congestion and poor air quality. Whilst tackling sites with poor collision records will remain the priority for investment, the severance caused by fears of road danger will be tackled through walking and cycling investment programmes that seek to deliver mode shift.



The priority for the Council, as for London as a whole, is to focus on preventing collisions leading to death and serious injury. To work towards achieving Zero KSI, the Council will ensure that it is embedded into the design of all schemes with particular consideration given to made for improvements can be pedestrians, cyclists and motor improving cyclists. safety encouraging mode shift by reducing fears of road danger where these can be done in a manner that is safe and does not lead pedestrians and cyclists into a false sense of safety.

#### **Action on cluster sites**

With limited resources even for an absolute priority such as improving road safety and reducing those killed and seriously injured on the Borough's

roads. prioritisation of remedial schemes must take place to deliver the greatest benefit and quickest reductions towards Zero KSI. The Council will, therefore, continue to accidents investigate road and maintain a rolling programme identify. prioritise and implement casualty reduction schemes and will continue to prioritise collision hotspots for remedial action as part of its annual programme, especially those where KSIs have occurred.

Currently, to prioritise investment, annually Bromley examines a list of locations where there have been 5 or more collisions where a personal injury has occurred, within a 50 metre radius, over the last 3 years of available data. The collisions at these locations are analysed to identify if there are any

common patterns between the collisions and if so whether there are measures which could be implemented similar to prevent collisions occurring in the future. Where there are limited funds available to carry out interventions, schemes have to be prioritised using a cost-benefit analysis, with a higher weighting given to collisions that led to serious or fatal injuries.

Measures taken to address cluster sites will vary on a case by case basis and will be determined on the basis of careful analysis of previous collision patterns. Interventions may vary from low-cost measures such as revised markings completely road to redesigned junctions. Where major interventions are undertaken address cluster sites, designs will be developed to improve conditions for walking and cycling, to unlock the potential for active travel. A good example of this approach is the 2018/19 LIP project to address the (A224)/Warren Road Court Road cluster site that in addition addressing the cluster site will seek to reduce severance for cyclists and improve access from Chelsfield village by bike.

The Council is committed to measuring the effectiveness of schemes and implanting remedial measures if necessary and learning lessons for future schemes that may be of use to both Bromley and other authorities. Bromley will, therefore, undertake robust monitoring of infrastructure schemes via the Traffic Accident Diary

System (TADS). Additionally, all traffic schemes where there is a substantial change to the road layout will be subject to the independent Road Safety Audit process.

#### **Safe Speeds**

Safe speeds are vital to road safety and the Council will use targeted measures at identified hot spots to reduce speeds. For example, the removal of centre line markings has been shown to deliver a reduction in vehicle speeds and the Council will, therefore, undertake area reviews of line-markings to establish where they removed. This can be will undertaken on a rolling basis annually and, when resurfacing is planned, the need for the replacement of markings will be reviewed in advance. There will however be locations where retaining centre markings are of benefit to the safety of road users.

With regard to 20mph speed limits and zones, the Council does not believe that a blanket approach is the most effective means of improving road safety. Too often such schemes do nothing to change the characteristics of the street and lead to only quite insignificant reductions in speed and the cost of a Borough-wide approach would also mean that resources would be diverted from schemes that tackle actual hot spots and priority areas that require more significant engineering measures. There is also a concern that Borough-wide approach could lead to an element of driver fatigue with the

result that the key areas for driver attention are no longer prominent.

The Council will therefore adopt a targeted approach to the introduction of 20mph speed limits or advisory limits, focusing on the areas around schools, key walking routes to schools, areas with high pedestrian footfall, e.g., outside railway stations, and high streets/district centres where a lower speed limit will allow for improved public realm, thereby also supporting Council strategic ambitions for vibrant thriving town centres. Additionally, 20mph limits will be considered on cycle routes where cyclists mix with general traffic and where benefits to safety can be derived.

As compliance is essential, wherever 20mph limits are introduced, this will normally be introduced alongside changes to street design that will result in also making them less traffic dominated and more attractive places to walk and spend time which, e.g., may include new crossing facilities, tree planting and better managed parking. These schemes may form part of the larger area based schemes referred to in Outcome 1.

#### **Local neighbourhood schemes**

Residents frequently approach the council with concerns about speeding and rat-running. In isolation, it is difficult to solve the issue without simply moving the problem to an adjacent street. However, concerns about the danger presented by the perception of speeding and rat-running

traffic through residential areas are important factors in mode choice. Therefore promoting area wide schemes to remove inappropriate rat running and promote the use of safe speeds presents an important opportunity to facilitate walking and cycling for local trips especially to schools as well as to improve the public realm. This can be delivered innovative designs through and streetscape improvements as part of neighbourhood schemes potentially including modal filtering. Such schemes will need to developed with communities to ensure that they are locally appropriate and serve the residents of the area they are intended to benefit. Promotion of lower appropriate speeds around such areas will also help reduce the severity of any collisions which do occur.

## Road Safety Education and smarter choices promotion

Safe behaviours form a key part of Bromley's casualty reduction programme and, alongside infrastructure measures, will play a key part in achieving the Council's targets for reducing KSIs. Statistics show that 10-19 year olds account for 15 % of the Borough's KSIs, therefore the Council carries out a comprehensive programme of curriculum-based activities at Secondary School, for years 7, 9, 11, 12 and 13, with a changing emphasis for each year group to promote independent travel, and safe road skills given that motorised modes are opened up to these year groups throughout their time in education.

As part of the wider Traffic Education programme, the Council will continue to deliver the award-winning Driven by Consequences (D by C) events via their schools and colleges to around 2,000 post-16 students per annum. D by C is an award-winning, thoughtprovoking event presented by the London Borough of Bromley's Road Safety Unit, working in partnership with public number of service organisations such as the Metropolitan Police, London Ambulance Service and London Fire Brigade. D by C targets students, who may be about to start driving or have recently passed their tests and are already passengers, often with young drivers. workshops explore how human factors affect driving, helping pupils to make informed decisions about their safety. To encourage modal shift and to highlight other road user groups to students, cycling workshops are also provided as part of the day long course. Moped education will also continue to be provided to over 3,000 students in this age group per year to ensure they are equipped with key safety skills if they choose this mode of transport.

Whilst a significantly smaller proportion of the Borough's KSIs occur to those who are aged 0-9 (3%) the Council wants to imbed safe behaviours and smart mode choices from the youngest age. In Year 2 and Year 6 road safety education is offered to provide children with knowledge about how to safely use the street. For the latter year group, this is focused on providing them with the skills to travel

independently to school and other destinations.

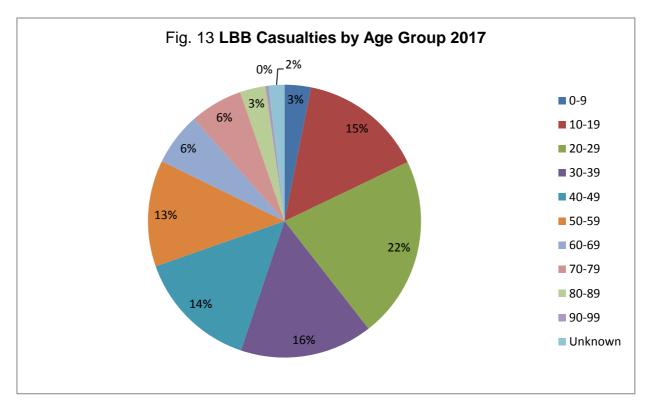
The Council runs a very successful Junior Travel Ambassadors scheme as part of the London wide programme. Year 6 pupils are inducted as JTAs and given the knowledge and resources to be able to reinforce the road safety and smarter mode choices message in school by carrying out fun competitions, campaigns and assemblies.

In order to reach a wider audience than can be reached by traditional face to face methods, the Council will investigate the feasibility of new online and virtual reality technologies to disseminate road safety content. This may include apps and the use of social media channels.

The Council will continue to work with the Metropolitan Police to deliver driver education sessions such as Close Pass and Exchanging Places, which encourages road users to consider the needs of other road users and act in a considerate and safe manner. addition to this, the Council will make targeted use of Road Safety posters to deliver key road safety messages such as Stay Wider of the Rider and Belt Up in Bromley. These types of portable posters have been used for a number of years and are rotated around the Borough every few months, however, in many cases, they are now outdated.

Therefore all Road Safety posters will be redesigned in a similar style to the Stay Wider of the Rider poster shown at the end of this Outcome. This consistent design language will help promote key road safety messages, the use of road safety posters at prioritised sites will be backed up with social media activity using graphics with the same design language. Notably, through this initiative, the Council will be the first Borough in

London to adopt the graphics the London Cycling Campaign has developed for road safety messages London wide.



#### Work related road risk

The Council aims to provide its workforce with the safest possible environment in which to complete their diverse range of tasks, which extends to include staff that use Council vehicles as part of their work. As a licensed goods vehicle operator (by the South Eastern & Metropolitan Traffic Commissioner) the Council is already subject to specific legislative requirements which affect the operation of its vehicle fleet. The **Transport Operations Section is** 

responsible for all aspects of vehicle procurement, routine and reactive maintenance, accident management, driver assessment and licence checks and the overall operational policies connected with the vehicle fleet. All council employees driving for council business are required to undergo a rigorous assessment process with the driver code of practice subsequently strictly enforced. As part of this code of practice, consumption of alcohol is strictly forbidden during working hours and when engaged in driving activities. Council staff are encouraged to use

pool bikes for short trips and are expected to undertake Bikeability training to prior to using a cycle for Council business.

In addition to the direct requirements for the Council's own fleet, monitoring and advisory work is undertaken on behalf of other Council departments in connection with their contracted services, including undertaking Fleet Management Audits and Spot Checks and Inspections. The section aims to work closely in a partnership approach with service providers, to ensure that they operate to a high standard of service delivery.

#### **Security**

In addition to road safety, creating streets that are secure by design in order to reduce crime is important for creating streets that residents feel confident and comfortable in using, throughout the day and supporting the Council's aims to ensure a Safer Bromley. Safe and secure transport interchanges are just as important, helping support travel by public transport throughout the day and are

also vital in supporting the night time economy.

Creating secure environments will form an important design consideration for station access and transport interchange schemes and measures may include improvements to lighting on the approach to stations and between modes at interchanges. The Council will give consideration to the installation of CCTV at areas where the risk from crime and terrorism is considered to be greatest. Furthermore, schemes will seek to maximise the availability of natural surveillance, for example overlooking cycle parking and Bikehangars, and consideration will also be given to personal security when proposing new car club bay locations.

At key sensitive sites, the Council will work with the Police to design in heavy vehicle mitigation as required. When undertaking schemes at railway stations, the Council will work with the rail industry to incorporate design elements, as recommended in the latest guidance, into schemes that enhance security.

#### **Outcome 2- Borough Objectives**

#### **Proposals**

- Identify and take action through an evidence led approach to improve the road infrastructure at collision cluster sites
- Deliver targeted 20mph limits
- Review road markings with a view to reducing speeds
- Deliver local neighbourhood schemes to address local concerns about road danger
- Deliver a road safety education programme in schools and develop innovative teaching methods
- Work with the Police to deliver education such as Operation Close Pass
- Deliver streets that that residents feel confident and comfortable in using, throughout the day
- Deliver safe and secure environments around transport interchanges to including measures to reduce the threat of terrorism.

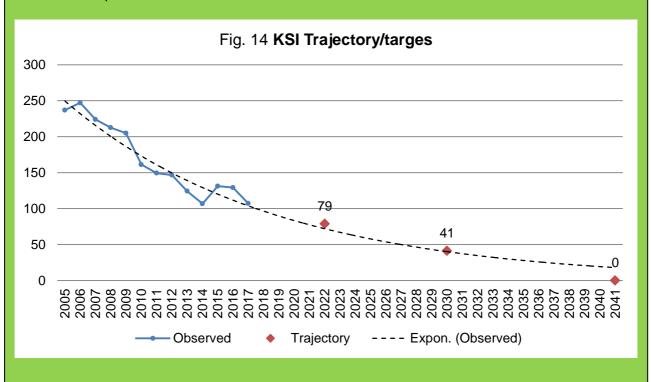
#### **Objectives**

By 2041, the Council aspires to have no deaths and serious injuries from all road collisions on the Borough's roads. This will be challenging against the backdrop of a growing population and a transport mix that is changing away from car use where historically the largest reduction by mode of KSIs has occurred. The trajectory the Council has set for is set out in Figure 14. By 2022 the Council is aiming to have no more than 79 KSI which represents a 65% reduction from the backcast 2005-9 baseline. By 2030 the target is for no more than 41 KSIs which represents a 70% reduction on the 2010-14 backcast baseline. By 2041 the Council will target having no KSIs on its streets.

The Council has a successful long term record of reducing KSIs, however it is not complacent and recognises the need to reduce KSIs amongst vulnerable road user groups such as pedestrians, motorcyclists and cyclists. As a local objective the Council will therefore aim to reduce KSIs amongst these vulnerable road user groups by 65% compared with the 2005-2009 baseline by 2022.\*

The Council has traditionally focused on KSI reduction as these are the collisions that cause the most harm and change lives, and indeed will continue to do so with its contribution to improved Road Safety as the Mayor of London works towards zero KSI targets for the whole of London. It will also seek to target a reduction in Total Deaths and Injuries (TDI); by 2022 the Council will aim to have reduced all collisions by 10% from the 2005-09 baseline and by 2041 to have reduced them by 50%.\*

\*N.B. these targets are indicative and may be adjusted when further back cast casualty data including for all severities is provided





# STAY WIDER OFTHE RIDER

bromley.gov.uk/staywider



## Outcome 3: London's streets will be used more efficiently and have less traffic on them

#### Challenges and opportunities

Reducing congestion support to economic growth in the Borough is a key priority for the Council, however, this is challenging in the context of an increasing number of trips. Reducing congestion within the context of an increasing number of trips requires a multi-faceted approach. This is partly associated with encouraging more local provision of services so distances are reduced and the mode can change; it is partly associated with mode shift, in particular ensuring that new borough residents and residents reaching adulthood initially consider modes other than the car; it is partly associated with providing attractive and convenient alternatives.

Increasing numbers of cyclists and pedestrians would increase congestion if the number or distance of car trips remains constant. It is acknowledged that if this growth in demand for travel were to be entirely car-based, then this growth would lead to worsening traffic and increased journey times. To try and address this growth in demand by adding significant amounts of new capacity for motorised modes would be difficult without significant damage to the Borough's environment and character, and also risks encouraging even more car use. It is, therefore, necessary to provide the infrastructure that makes space-efficient modes an attractive and convenient choice and avoids increasing car trips in the

context of a growing population by having more trips by space-efficient modes and less by inefficient means. Therefore, whilst providing attractive infrastructure to encourage mode shift requires consideration of the whole journey; it includes decisions about appropriate road space reallocation such infrastructure facilitates a greater number of people to travel along a route more efficiently and park their cycle etc. at the destination.

Proposals for improved walking and cycling infrastructure including the proposed network of high-quality cycle routes, alongside other complementary measures are set out in Outcome 1. Additionally, improvements to bus reliability and bus routes/corridors form an important part of making buses a more attractive mode choice and the Council will seek to steer development to areas of better accessibility and seek developer funding to improve the transport network, in order to reduce car dependency and traffic. However, development is not always under the control of the Council, e.g. changes of use by virtue of permitted development and development allowed on appeal by the planning inspectorate. circumstances where it has not been possible to obtain developer funding to improve accessibility, the Council may request TfL provide new routes or revise existing routes to service those developments as residents move into them. Overall this should allow traffic to be reduced, especially by ensuring

that new residents to the borough start by travelling by public and active means and avoid making short trips by car that can be easily undertaken by other modes.

There are also opportunities to make more efficient use of road space by choice offering greater to allow residents to reduce their vehicle ownership with the wider adoption of car clubs. Similarly, the use of parking controls can be used to ensure that parking is appropriately managed to encourage the use of active modes to access local amenities and services as an alternative to driving, reducing the number of short trips by car that contribute to traffic. In addition to changing individual travel behaviour, there are opportunities to work with businesses to make their delivery and servicing more efficient, reducing its contribution to traffic whilst ensuring thev can efficiently that service customers to maintain the economic vibrancy of the Borough.

#### **Car Clubs**

The limited public transport options for orbital and travel to some locations within the Borough means that car travel will remain a necessity for some trips even for residents in high PTAL areas. The Council will, therefore, seek to continue to use car clubs as a way of enabling such mobility whilst reducing car ownership and car use and promoting the most appropriate mode choice for trips where alternative modes are not viable.

The existing car club network in the Borough consists of 14 on-street backto-base vehicles, primarily in the northwest of the Borough, although there are two vehicles secured by s106 conditions in Orpington Town centre. These vehicles have enjoyed growing levels of utilisation since network expansion in 2016 and now form an important part of the transport choice offered to residents. Research by CoMo (formerly CarPlus) shows that each back-to-bay (as opposed to floating car club schemes) car club vehicle takes 10.5 private vehicles off of the streets, as car club members choose to sell their car. Therefore, the provision of car clubs plays important role reducing in car ownership and parking pressure on the Borough's streets.

The Council will, therefore, work to identify suitable locations for further car club expansion and add vehicles to locations that are currently performing above their usage target. These locations are most likely to be in PTAL or above, will be based knowledge of the local demographics, and areas of parking pressure where vehicles are likely to reduce car ownership. The Council sees the provision of car clubs as an important tool for enabling residents moving into developments and new existing residents to reduce their car ownership and use by allowing them the option of using a car for occasional trips when required but not making it their default mode choice. The focus of car club locations will, therefore, be within or

close to new developments and within the design of new or existing CPZs and parking control schemes where alongside managed supply of limited parking they will serve to offer residents the opportunity to reduce car ownership and use.

As the network continues to expand the current multi-operator approach where CoMo accredited operators are welcome to work with the Council to develop locations in partnership and controlled by a permit may be replaced by a more formal single operator approach, decided through competitive tendering. Operators will be required to meet strict emissions standards with all vehicles (excluding vans until viable technology is available) to be ZECs petrol hybrids with no diesels in the fleet. In the longer term, the Council will work with partners to understand how all car clubs could be moved to become ZEC in a cost-effective manner as quickly as possible without limiting their rollout.

Bromley's Local Plan suggests using car clubs to mitigate the impact of new development. For developments that do not have sufficient units to support a car club and are close to an existing car club bay, it may be suitable to require:

- Two years free membership of the car club operator
- 20 hours free drive time
- Information about the car club to be provided to all residents upon first occupation and

thereafter each year of the free membership offer

For larger developments that have sufficient units to support a car club vehicle, developers may be required by a planning condition to provide a car club service, indicating, for example, whether it will be located onstreet or within the curtilage of the development and the number of vehicles provided, but those details will be agreed with the Council on a case by case basis.

#### **Parking Controls**

Parking is a key issue for residents. The effective management of parking facilities both off- and on-street will remain a key priority of the Council. Pay and Display parking controls provide important demand management tool to ensure turnover of parking and availability of spaces. Similarly, around stations, the use of parking controls offers an important tool to manage demand, disperse antisocial parking and encourage the use of active modes to access the station as an alternative to driving. The implementation of CPZs and P&D parking will be developed on a rolling basis with schemes developed as issues are identified.

To encourage residents to consider alternatives to car ownership and release road space, the Council will seek to offer residents infrastructure to support other mode choices as part of larger CPZ and parking schemes. For example this could include the

provision of car clubs and Bikehangars to provide opportunities to choose alternatives to the private car. This could include incentives for residents to trial alternatives to car ownership.

It is intended to undertake a review of the Council's Parking Strategy after the publication of this LIP to ensure that it is consistent with current priorities and challenges. Measures to reduce multiple car ownership per household in the areas of where parking is under most pressure and accessibility is higher could include the implementation of a parking permit price escalator so that the price a household pays for more than one permit is higher than for the first vehicle others are indicated above. Although the current cost of taxis and mini-cabs can also mean that they can reduce the need for car ownership if they are used for too many journeys could actually they increase congestion as they can double the number of journeys for a single trip.

#### **Freight**

Freight and servicing play a vital role in the Borough economy, allowing shops and restaurants to support vibrant town centres and allowing residents to get the goods they need for work and leisure when they need them. Throughout the Borough, freight flows are expected to significantly increase to 2041 especially around Bromley Town Centre, the south of the Borough in rural areas and the east of the Borough around Orpington and the Cray Valley industrial corridor. Some

of this growth may require infrastructure measures to reduce the impact on network reliability such as changes to and in some cases the implementation of new waiting and loading restrictions/facilities. It may also be necessary to review the infrastructure based restrictions put in place to limit the impact of HGVs on residents. However making deliveries more efficient is vitally important to reduce the impact of freight on congestion, air quality and road safety.

The Council will work with Business Improvement Districts (BIDs) in town centres to understand the freight requirements of local businesses and develop proposals to reduce the impact of deliveries upon congestion and the environment. Interventions will depend on local requirements, which may include:

- delivery retiming where suitable low noise delivery methods can be employed
- promotion of low emission vans and the provision of low emission car club vans
- promotion of joint procurement options amongst local businesses co-ordinated by BIDs
- cargo bike rental for local deliveries

The Council has seen a long term trend of reducing demand for its town centre car parks, which presents the opportunity to consider repurposing a limited number of spaces in selected car parks. One possibility is to

repurpose small sections of car parks in town centres as micro consolidation centres where deliveries can be dropped off for onward delivery by cargo bike. This would reduce the impact of loading on town centres; reduce localised emissions and present opportunities for new and innovative street uses.

At present this is seen as a possibility reduce HGV movements pollution in town centres where pedestrians are more exposed to pollution and danger associated with HGVs. However, it is not clear how financially viable it would be, so throughout the lifetime of the LIP3, the Council will seek to assess the feasibility and financial viability of the proposal with a view to launching a trial in a limited area with a BID. It is likely that the Council will seek the experience of other authorities who have experience of microconsolidation to develop this proposal.

The Council will also continue to seek to work with collection locker providers to provide such facilities in some borough car parks to reduce delivery miles.

As set out in Bromley's Local Plan, any development that is likely to create a significant number of trips will, where necessary, be required to enter into an agreement to submit and implement acceptable Construction Logistics Plans, and Delivery/Servicing Plans.

#### What are CAVs?

Connected and Autonomous Vehicles refer to a range of technologies that are being developed to improve vehicle safety and efficiency. Connectivity and Automation are two separate concepts although can be complementary to each other.

Connectivity allows vehicles to communicate with their surroundings. Automation refers to making functions of cars work without the need for driver input through the use of sensors and systems. There are six levels of autonomous driving ranging from Level 0 (no automation) to Level 5 (complete automation with no human involvement in the driving process).

### **Connected and Autonomous Vehicles**

Connected and Autonomous Vehicles (CAVs) offer great potential to improve road safety contributing to Zero KSI as well as opening up new opportunities for transport services where it is currently uneconomic. However, there are challenges if not properly managed with the potential for more congestion, reduced levels of active travel and impact on traditional revenue flows for both TfL and the Council. The Council is therefore keen to work with TfL and other partners to understand how CAVs can be managed to achieve the benefits of more efficient streets with less traffic and improved urban realm.

The Council has already been working to inform the Innovate UK funded Streetwise project, led by UK Artificial Intelligence specialist Streetwise is a project which aims to develop autonomous vehicle (AV) technology that is suitable for an urban environment and then apply it to a transport service in London. working with industry on this project it will be possible to understand how service models for AV transport services might work and shape the development to provide traffic reduction and environmental objectives.

#### Mode shift marketing and Smarter Travel measures

To complement infrastructure measures, the Council will undertake a number of activities to raise awareness of new infrastructure and mode choice. Cycle training will be an important part of this, training adults, children and families to Bikeability levels 1, 2 and 3.

To give those who want to cycle the confidence to do so, the Council will continue to offer escorted rides to show residents how they can cycle to work or a regular destination safely including showing them how to use cycling infrastructure. The Council will also look to deliver Dr Bike sessions to

offer basic maintenance to cycles. These measures will be increasingly targeted towards areas of the highest potential for cycling and alongside corridors where cycle routes have been delivered or as part of areabased schemes.

#### Managing road works

To reduce the impact of road works on the Borough's road network the Council operates a permit scheme. The LBB Permit Scheme is a way of working in managing both road and street works. The aim of the scheme is to deliver consistency and parity in coordinating street works, but equally to deliver real changes for all road users. The permit scheme also enables LBB to co-ordinate works to ensure the effective coordination of traffic management to help reduce travel disruption.

The Street Works team monitor the progress of utility works though the scheme and take enforcement action when works are not completed within the agreed timescale (to reduce traffic congestion). The street works team inspect utility works to ensure reinstatement is undertaken to the correct standard – taking enforcement action where necessary to protect highway assets.

#### **Outcome 3- Borough Objectives**

#### **Proposals**

- Deliver car clubs in locations where they support a reduction in car ownership and use e.g. in CPZs
- Deliver strategic parking projects such as controls and CPZs around stations and town centres as well as more reactive projects in response to local resident and ward member concerns about inappropriate and unsafe parking
- Work with BIDs to promote more efficient freight and servicing
- Give consideration to micro-consolidation in town centres using cargo bikes
- Work with TfL, Five AI and LB Croydon to develop an autonomous vehicle service trial
- Deliver a behaviour change package to launch new active travel infrastructure
- Manage the impact of roadworks via a permit scheme

#### **Objectives**

By 2021/22, the Council will aim to have increased the coverage of the car club network, in order to offer more residents the choice not to own a car. This will be focused on areas of PTAL 2 or above where the Council will aim to reduce second car ownership. Achieving this objective will support a wider borough objective of reducing the pressure on parking.



#### Outcome 4: London's streets will be clean and green

#### **Challenges and opportunities**

#### **Air Quality**

Whilst Bromley does not experience the same level of intensity of air quality issues as other inner and central London areas, there are locations in the Borough, especially around key surface transport corridors where emissions are high. In 2007 the Council declared an Air Quality Management Area (AQMA) which covers the north and North West of the Borough in response to predicted exceedances in nitrogen dioxide levels. Subsequent air quality dioxide. monitorina for nitrogen published in the Council's Annual Status Reports, has shown that roadside anticipated reductions in pollution levels have fallen at a slower rate than originally anticipated and, in areas. have actually some increased.

Even in areas that do not experience exceedance, there is still a need to maintain and improve the Borough's air quality especially in the context of a growing population. The main cause of air pollution problems in Bromley arise from traffic, domestic heating and cooking (boilers, gas cookers, stoves), restaurants and commercial cooking and heating, industrial emissions and construction.

London wide interventions such as the Euro VI standard for heavy vehicles will play an important role in improving air quality across the Borough. Acknowledging the central role TfL has to play in this area, the Council would like to see an acceleration of the introduction of electric or hydrogen single deck buses in outer London. This is particularly important for those routes in areas of high pedestrian footfall such as High Streets. The current proposal for outer London's fleet of single deck buses to be electric or hydrogen by 2035 lags significantly behind the timeline for central London, therefore the Council would welcome an acceleration of this timeline once the most pressing air quality issues have been cleaned up in Central London by 2020. Similarly, whilst the target for all double deck buses to be Euro VI as a minimum by 2020, the Council would welcome acceleration of the introduction of hybrid double-deck buses in inner and outer London to reduce localised emissions especially in town centres.

The Council will, therefore, focus initiatives to reduce the impact of air pollution in the areas of highest exceedance. or where vulnerable people may spend significant amounts of time, for example, schools. The Council will also seek to use mode shift. alternative fuels and other mitigation strategies to reduce pollution and carbon emissions across the Borough as a whole. These interventions will be developed in detail in the Council's Air Quality Action Plan review which will be assessing how various air quality issues might tackled be most

effectively in future years. Some initial suggestions for transport led interventions and policies are provided in this LIP.

#### **Anti-Idling**

Idling vehicles are a cause of unnecessary emissions. The Council has therefore chosen to participate in the London-wide anti-idling campaign whilst funded from the Mayor's Air Quality Fund. As part of this, the Council will, therefore, investigate powers to discouraging unnecessary idling by taxis, coaches and other vehicles. Anti-idling campaigns will also be developed to offer advice and education, targeting those areas of greatest risk, for example delivering education via schools. Such activities can be used to promote good air quality practice similar to the Council's work on road safety education, education providing about what families can do to minimise air pollution in the home or on the school run, including mode choice.

#### **Greening the Council's fleet**

The Council will continue to work towards reducing the emissions from its fleet and those of contractors working for the Council. In the short term the Council will focus on bringing its fleet up to the 2020 Low Emission Zone (LEZ) heavy vehicle compliant standards with some Zero Emission Capable (ZEC) vehicles introduced where the market has shown them to be reliable and affordable alternatives compliant Internal Combustion Engine (ICE) vehicles and suitable for their intended duty cycle. The speed and nature of this will be determined by the availability and cost of low emission/alternative fuel vehicles for council's diverse often the and specialist needs. Working with the Procurement team, commissioners from across the Council will, therefore, be asked to consider how they could ask contractors to innovate towards a greener fleet and the aspirational road map to reducing emissions from the Council's fleet detailed below.

Fig. 15 Road map to reducing emissions from the Council's fleet

Road map to reducing emissions from the Council's fleet		
2019	Ongoing programme of training all council staff driving on council business fuel efficient driving.	
2019	Work with procurement to imbed requirements for ULEZ/ 2020 LEZ heavy vehicle compliant and ZEC vehicles in procurement processes	
2019	Update of Council contractor waste and street sweeping fleet, allowing integration of lower emission vehicles meeting 2020 LEZ heavy vehicle standards.	
2019/20	Pool car fleet will be Hybrid	
2019-21	Withdraw from service of non-ULEZ compliant vans	
2019-23	Review options to reduce emissions from gritter fleet by new technology and working closely with the Highways contractor	
2020s	Work with industry to understand the potential for electric and hydrogen	
2025	Electric pool car fleet	
2027	Update of Council contractor waste and street sweeping fleet, allowing integration of lower emission vehicles	
2025-30	Increasing use of electric and hydrogen vehicles in council fleet	
2035	Update of Council contractor waste and street sweeping fleet, allowing integration of ZEC (depending upon availability and reliability)	
2035	All vehicles working over 50% of their time on Council business will be ZEC (depending upon availability and reliability)	
2041	All vehicles working on Council business will be ZEC (depending upon availability and reliability)	



The majority of vehicles operating for the Council are provided by private therefore contractors; reviewing procurement policies will be essential in reducing the emissions from those sources. Consideration will be given to the business case for replacing the grey fleet operating on Council business with a hybrid/EV car club measures alongside to promote sustainable travel for work journeys to staff and to reduce the number of miles driven by staff on Council business.

In order to support the greening of the Council's fleet, the Council will work with contractors to install charging infrastructure at sites around the borough which supports efficient duty cycles and service delivery. The Council will work with its partners and the wider transport industry to follow developments and to trial alternative fuel technologies and new ways of working to reduce emissions in the AQMA, targeting the areas of highest emissions. In addition to the road map, the Council will continue to educate staff driving on Council business about fuel-efficient driving to minimise emissions and costs as part through its driver induction process, following the Driver's Code of Practice as well as promoting staff pool bikes and travel by public transport for work business. lf resources are available. consideration will be given to how the Council can work with its contractors to promote fuel-efficient driving. Savings will, however, be expected to accrue to

the Council throughout the lifetime of the contract.

Council The is committed to minimising the effects of vehicle use upon the environment and encourages careful use of resources and best practice in the operation of its vehicles. In the interests of economy and the environment, employees are reminded that Council vehicles should only be used for essential journeys, with alternatives such as Oyster cards, pool bikes and electric pool bikes promoted to staff as alternatives. If using a vehicle staff are encouraged whenever possible to combine journeys reduce mileage and emissions. To reduce car travel by Council staff at work, the Council will look to introduce a new and more convenient pool bike service, including electric bike facilities for staff.

The Council will seek to work with TfL to reduce emissions from their fleet in the Borough and will lobby to ensure that the introduction of the ULEZ and earlier adoption of lower emission and ZEC bus fleets in Central London do not lead to fleet redistribution to the Borough that would negatively impact on air quality. The Council will seek to lobby TfL to reduce emissions from its contractor's fleet operating in the Borough at a similar rate to that proposed in the Council's own greening the fleet road map.

To unlock and bring forward the benefits offered by the London wide requirement for all new taxis and private hire vehicles (PHVs) to be ZEC, the Council will work with TfL to investigate the feasibility of introducing zones where TfL licenced taxis, PHVs and AVs in the future must be ZEC and operate in zero-emission mode. These zones are likely to be focused on town centres or other locations with high pedestrian footfall and within the AQMA, where they will deliver greatest

benefit in areas of exceedance. Consideration may also be given to expanding these zones to other emission vehicle types whose requirements directly are not mandated by TfL depending on the economic impact and need for public vehicular access.



Fig. 16 Council aspirational road map to reducing emissions from TfL's & TfL's contractor/controlled fleet

Council aspirational road map to reducing emissions from TfL's & TfL's contractor/controlled fleet		Source
2018	All new TfL's licenced taxis are ZEC	MTS zero emissions transport timeline
2020	All TfL bus services in the Borough will meet 2020 LEZ heavy vehicle standards.	MTS Cleaning the Bus Fleet
2020-2030	TfL's & TfL's contractor fleet show a continual reduction in emissions and TfL does not move or allow to move higher emission vehicles to the Borough as a result of tightening emission standards elsewhere in London.	Council lobbying
2020/21	Withdraw from service of non-ULEZ compliant vans on TfL Business in LB Bromley	Mirrors Council's road map action
2019-23	Review options to reduce emissions from TfL's gritter and other vehicle fleet by new technology.	Mirrors Council's road map action
2023-2028	Work with TfL to investigate the feasibility of introducing and expanding areas where TfL licenced taxis must be ZEC and operate in zero emission mode. If possible apply to all taxis, PHVs and AVs.	MTS proposal 35
2025-30	Increasing use of electric and hydrogen vehicles operating in the borough in TfL's fleet, TfL contractor's fleet and TfL licenced taxis.	Mirrors Council road map action
2025-30	All TfL Bus Services in the Borough to be as a minimum hybrid and preferably electric or hydrogen.	MTS cleaning the Bus Fleet
2035	All vehicles working in the Borough over 50% of their time on TfL business will be ZEC (depending upon availability and reliability)	Mirrors Council road map action
2041	All vehicles working in the Borough on TfL business will be ZEC (depending upon availability and reliability)	Mirrors Council road map action

#### **EV Charging Infrastructure**

Whilst mode shift to more efficient modes of transport is central to delivering an efficient, low carbon transport network, private vehicles will remain necessary for many journeys in the Borough that cannot be made by other modes. However, in order to reduce the impact of these, the Council will support measures to facilitate the adoption of alternative fuels.

The Council is a member of the Source London network and will work with Bluepoint London to continue to roll out electric vehicle charging infrastructure. Whilst the main focus has primarily been focused on High Streets and town centres, access to charging infrastructure at home is recognised as a vital consideration for many purchasing an electric vehicle and to help reach that tipping point in the shift from fossil fuels powering the private car and van to electric. Whilst those with off-street parking are able to purchase a home charger using a Government grant, residents without access to off-street parking currently find charging at home difficult if not impossible. Many of the residencies in the AQMA do not have off-street parking and the streets within the area experience high demand for on-street parking. Consideration is, therefore, being given to the provision of both standard chargers as part of the Source London network in locations are convenient to a wide catchment of residents, as well as

lamp column charging infrastructure, which can be delivered cheaply with no need to reserve space on-street.

To ensure that charging infrastructure is provided with new homes in the Borough, policy 30 of the Local Plan requires 1 in 5 car parking spaces to be provided with electric vehicle charge points. This includes active provision, with charge points and passive provision with ducting ready for future demand when units could be easily installed.

The Council will also continue to work with the London Taxi Drivers Association (LTDA) to develop proposals for the introduction of charging infrastructure exclusively for taxis and that has already resulted in the provision of a fast charging point at the main taxi rank in Bromley town centre, the second Borough in London to do SO. Exclusive charging infrastructure is necessary to give drivers confidence that they will be able to charge their cab when they need to and contribute to the gradual conversion of London's taxi fleet to ZEC.

Working with the BIDs throughout the Borough, the Council will seek to provide local businesses with information about how they can reduce their transport emissions, through reduced vehicle mileage and a switch to active and public transport for staff travel, freight consolidation, and the introduction of cleaner vehicles into their fleets. Where there is local support the Council may look to

introduce low emission car club vans to allow businesses to switch to low emission vehicles without significant capital expenditure.

In order to support the adoption of EVs by businesses, visitors and taxis, the Council will work with TfL to identify locations for rapid charge infrastructure to be installed as part of TfL's **GULCS** funded rapids programme. To encourage businesses to switch to ULEVs the Council will seek to introduce rapid charge infrastructure in town centres where there are high concentrations of retail businesses and at Strategic Industrial Locations and Locally Significant Industrial Sites.

The Council will also require all car clubs (excluding vans) introduced in the Borough after 2020 to be petrol Hybrid minimum as а and consideration will be given to introducing fully electric car clubs within the AQMA if there is market interest and suitable fundina available.

#### Area based schemes

The Council will focus area based schemes to improve air quality in the AQMA, these will consist of a range of measures to reduce trips by car, change vehicles to cleaner fuelled vehicles and absorb pollutants. Elmers End and Bromley Town Centre both within the AQMA have been identified as an Air Quality Focus Areas by the GLA. Elmers End is a particular priority for the Council in

terms of other transport objectives because the area also suffers from collisions and severance created by the gyratory around Elmers End Green, in addition to a generally poor quality public realm. Consideration will, therefore, be given to removing the gyratory, reducing severance Elmers End Green and the shops to create a new public space and improvement of the cycling and walking routes to the station/tram stop. Funding for this major project is not yet identified, however, any scheme would need to be transformational support other LIP priorities for the Borough such as delivering a vibrant and thriving area.

The Council has less control over the Bromlev town focus centre area because the areas of highest concentration within the focus area are along the A21 which is part of the TLRN and therefore the responsibility of TfL. The Council will, therefore, work on proposals to reduce the need to drive to the town centre and reduce the severance for cycles, making it easier to cycle through Bromley Town Centre. It is also intended to lobby TfL to use less polluting buses on routes serving Bromley town centre.

Additionally, the Council has already submitted a bid to the Mayor's Air Quality Fund for a Low Emission Neighbourhood in Birkbeck village. Birkbeck village is in Bromley's Air Quality Management area, and is bounded by A213 and A214; it is one of the densest residential areas in Bromley including Stewart Fleming

Primary School, within the village. The LEN is 1km from Elmers End Air Quality Focus Area and will contribute to improved air quality there which seeks to reduce rat-running, improve the routes to Stewart Fleming School and improve the air quality both within the village and on the surrounding A213 and A214 corridors.

**Green infrastructure** see London Borough of Bromley tree management strategy 2016 – 2020 for more details about tree management and planting policies

The Council's arboriculture strategy, 'London Borough of Bromley tree management strategy 2016 - 2020' sets out in detail the Council's approach to managing its extensive tree stock. Street trees are a vital part of the Borough's streets and provide a diverse range of benefits including carbon and pollution capture and storage, a role in Sustainable Urban Drainage **Systems** (SUDS), shade/shelter and attractive streetscape. As part of transport infrastructure projects, the Council will seek retain and undertake maintenance of existing street trees to improve the quality of the stock, as well as seeking to plant new trees, making a contribution to capturing pollutants and rainwater.

The Council will also look to undertake a trial of new green infrastructure, such as trees and green walls around schools in the AQMA and alongside corridors with the highest concentrations as a means of natural emissions capture.

Where any infrastructure improvements are implemented, the impact on local flora and fauna will be considered, particularly where it is in proximity to environmentally sensitive areas.

SUDS (Sustainable Urban Drainage Systems) see London Borough of Bromley Local Flood Risk Management Strategy, August 2015 for further details about the flood risk and mitigation measures in the Borough

Bromley has experienced severe flooding in the past and whilst work has been undertaken by the Council, our partners and others, the risk of flooding will continue into the future. In fact, the probability of flooding will increase in the future and may affect areas not previously directly affected by flooding, as a result of factors such as:

- Urban Creep (infill development and loss of green space), (However the Council has already taken action to mitigate these consequences through the Council's Local Plan Policy 116 that requires all developments to seek to incorporate Sustainable Urban Drainage Systems (SUDS) or demonstrate alternative sustainable approaches to the management of surface water as far as possible
- Ageing Infrastructure (increased pressure on drainage systems and other infrastructure designed for

different levels and patterns of use and in deteriorating condition).

- Population Growth (denser populations mean the impact of a flood for a given area will impact upon more people).
- Climate Change causing increased storm frequency and intensity

Due to the clay-based nature of the sub-strata in the north of the Borough, infiltration based SUDS is unlikely to be feasible in these areas. However, any reduction in the amount of rainwater reaching the surface water drainage system is helpful and the inclusion of SUDS within the Borough's transport schemes has the potential to raise public awareness of flood risk management as a current and vital issue.

The Council will commit to a SUDS feasibility assessment as part of all new traffic schemes where civil engineering takes place. The type of SUDS will depend upon the location and soakage tests to determine the

viability of infiltration to subsoil which will be undertaken where possible-and scheme designers will remain open to innovative urban surface water management strategies' (i.e. water gardens, linear swales etc.) These measures will also enhance the public realm and improve air quality through enhancements to urban greening.

The maintenance requirements of any SUDS measures introduced will be factored into the design and costing of everv new traffic scheme. Consideration will, therefore, be given to involving communities in the care of green infrastructure, giving them a stake in their areas thereby ensuring a high standard of care. This may utilise the highly successful 'Friends of' groups active elsewhere the Borough.

To reduce the impact of extreme heat the Council will seek to implement green infrastructure that reduces the urban heat island effect as part of its transport projects.

#### **Outcome 4- Borough Objectives**

#### **Proposals**

- Deliver an anti-idling campaign as part of the Mayor's Air Quality Fund
- Reduce emissions from the Council's fleet
- Consider a zero emission zone for taxis and PHVs
- Lobby TfL to reduce the emissions from its fleets operating in the Borough
- Deliver EV charge infrastructure to support residents and businesses to switch to EVs
- Deliver fast or rapid charge infrastructure for taxis
- Introduce new trees and urban greening as part of traffic schemes
- Deliver SUDS as part of traffic schemes where appropriate

#### **Objectives**

The Council will aim to develop an anti-idling education programme during 2019/20 to be delivered during the three years of the LIP.

In order to support the adoption of electric taxis and PHVs, Bromley will aim to have delivered a number of fast/rapid charge points for taxis in or near all major town centres or at/near all major stations in the Borough by 2022.

By 2022 the Council will aim for no car club vehicles operating from on-street bays to be diesel.

By 2022, the Council will aim for half of car club vehicles operating from on-street bays to be either plug in hybrid or fully electric.

To improve the local environment, the Council will aim to introduce a minimum of 50 new street trees, each year, throughout the three years of LIP 3 as part of Traffic projects, including the strategic cycle network and Liveable Neighbourhood projects.



## Outcome 5: The public transport network will meet the needs of a growing London

#### **Challenges and opportunities**

Bromley is served by a range of public transport modes, although the level of service and modal mix is not consistent throughout the Borough. More densely populated areas enjoy better access to public transport which is more limited in rural areas. As an outer London Borough, a number of destinations are rural in nature with low PTAL scores, areas which have higher levels of car ownership and usage. The north west of the Borough, lying closest to Central London, and the Borough's main town centres, have good transport links to/from outside the Borough via the rail network, and westwards to/from Croydon via the London Tram network.

As the current system primarily provides radial travel opportunities, to deliver mode shift, investment is required in new connectivity facilitate orbital travel and improve links to outer London and some areas of inner London with significant trip patterns to/from Bromley. Without this investment, the potential to achieve mode shift will be limited with many residents still reliant on private vehicles to make trips that are currently inconvenient and significantly longer by public transport. Whilst the Council's role in developing these modes is as a key stakeholder and partner of TfL, plus a facilitator, the Council recognises its key responsibility in delivering streets

that provide a good whole journey experience, contributing to mode shift and healthy active travel.

#### **Delivering new connectivity**

The majority of the Borough's rail services are provided by the rail operator, Southeastern, which is currently subject to the refranchising process. The Council has been actively engaged in lobbying and working with bidders to develop proposals to benefit the Borough and promote public transport use as part of that process.

Fast services to central London are very important in providing good connectivity with the Borough, however, the key challenge on these routes is capacity and overcrowding at peak times. The Kent Route Study has identified ways to accommodate growth in demand to 2024 however beyond that more radical approaches to ensure the network is efficiently utilised will be required.

Whilst the fast radial links provided by the rail network to the Central London Central Activity Zone (CAZ) are good but overcrowded for example Bromley and Orpington to Victoria and Charing Cross, orbital journeys to other destinations in outer London are often difficult and inconvenient. In some cases it is quicker to travel into Central London and then travel out again, putting increased pressure on radial

networks. A further key connectivity gap is between Bromley town centre and Canary Wharf /Docklands.

Providing frequent, fast and reliable public transport on key orbital routes will play an important role in delivering mode shift from cars and with it reducing traffic. An important aspect of these proposals will be developing excellent links from other town centres to Bromley. This will help support the future economic regeneration Bromley town centre's office quarter and to provide access to town centres to ensure that they remain vibrant and thriving mixed-use locations, with highquality retail. employment residential uses. The Council is looking to work with TfL and other industry partners to develop deliverable and cost-effective solutions that offer fast, frequent and convenient public transport services at an affordable cost for funders. These may include greater and more effective use of the existing rail network to facilitate new journey opportunities to interchange hubs or Bus Rapid Transit (BRT).

The Council will seek to work with TfL to understand the scope and potential of 'metroisation', mini radial networks, and BRT to assess which transport projects could offer the most cost effective public transport improvements on the following corridors:

 Bromley town centre to Lewisham and Canary Wharf/ Docklands to support improved connectivity with the expanding

- employment opportunities in Canary Wharf
- Higher frequency services from Orpington to Lewisham for onward connection to Canary Wharf
- Intra Borough travel by rail i.e. a local radial network of high frequency and fast rail/trams/BRT between Bromley's key town centres bringing people to work and leisure opportunities in the Borough e.g. an extension of the tram from Beckenham to Crystal Palace or new BRT services along the A21 corridor
- Orbital travel around outer London on key corridors to the Borough's town centres to support the economic regeneration of Bromley in a sustainable way and provide alternatives to the car.
- Improved links to North West Kent, potentially via access to the Elizabeth line e.g. to Ebbsfleet International and the other facilities proposed around Ebbsfleet.

Lewisham is identified in the MTS as having an important role as a strategic interchange which will be enhanced by the Bakerloo line extension. Lewisham provides Bromley residents with an interchange to the DLR for onward travel to Canary Wharf. The extension of the Bakerloo line to Lewisham presents an important opportunity for the Borough, in that it will allow for interchange at Lewisham for onward

travel to destinations notably south east and west London. However, the current service pattern does not make for convenient turn-up-and-go journeys with seamless interchange opportunities. Therefore, in order to unlock the potential of Lewisham as an interchange for Bromley residents, it is necessary to evaluate options for higher frequency services from the Borough's stations to Lewisham.

The Council, therefore, supports the efforts of LB Lewisham to extend the Bakerloo line to Lewisham and would consider options for a further extension into the Borough where this provides genuinely new connectivity and capacity. For example, a phase 2 Bakerloo Line extension to Bromley North could be acceptable to the Borough if it contributed to improving connectivity on one or more of the identified corridors.

Given its location as an outer London Borough, connections with the wider South East region are important in order to reduce car trips into the Borough including a reduction in the negative effects of rail heading. As journeys from Bromley to North West Kent are often slow and circuitous, the Council, therefore, supports proposals from the Kent Route Study for a direct service between Bromley and Ebbsfleet International. **Improving** connectivity on this corridor by rail will importantly to reduce act car dependency in this part of Kent and open up employment and leisure opportunities, including the proposed Paramount Leisure Resort on the Swanscombe peninsula.

#### **Delivering more capacity**

To accommodate a growing population and to ensure that rail is an attractive mode for individuals to switch from private cars from ensuring that the services in the Borough have sufficient capacity is key. A significant volume of work has been undertaken understand the growth challenge by Network Rail in the Kent Route Study and the Council supports proposals for longer, modern walk-through trains to deliver capacity uplifts on constrained Victorian infrastructure of South London's rail network.

In the longer term (after 2024) more radical steps need to be taken to deliver more capacity which the Council argues should be through higher frequency services providing a clock face timetable and consistent stopping pattern on the South Eastern metro network.

#### **Trams**

The north-west of the Borough is served by London Trams to Wimbledon and the tram network provides an important orbital link from Croydon and Wimbledon town centres as well as employment opportunities in outer London. The Council will continue to work with TfL to support higher frequency services that deliver the *Trams for Growth* strategy.

TfL is proposing to invest in the double tracking of the Elmers End branch and

adding a second platform at Elmers End, to improve reliability, journey times and, eventually, increased frequencies. This significant investment in the tram network is welcomed by the Council, although only forms part of the investment needed to increase capacity on the Tram network identified in the Trams for Growth strategy.

The Council will, therefore, continue to work with TfL to understand where it can help to deliver the full Trams for Growth strategy to achieve higher frequency services from both Elmers End and Beckenham Junction and provide improved interchange with metro rail services at both of these Delivering a high quality stations. interchange between tram stops and future orbital express and limited-stop bus corridor stops (see Buses and Express Buses for further details will enhance quality of the orbital transport network and provide new opportunities for travel to destinations in Bromley and enable visitors from out of the Borough to avoid car use and support the vibrancy of the Borough's town centres.

Improving links to Crystal Palace remains a priority and would support the proposed regeneration to Crystal Palace Park detail. An extension of the tram network is one option for Although further achieving this. of options includina appraisal metroisation are required to determine whether tram remains the optimal option for this corridor.

#### **Buses and Express Buses**

Buses form an important part of the Borough's public transport network and could be further developed, incrementally, based on changes in demand. The Council, however, wishes to work closely with TfL to develop the network and new and innovative bus services.

The MTS identifies a potential orbital express and limited-stop bus corridor Beckenham between and Bexleyheath, which connects with the London Tram network at Beckenham Junction. Development of this corridor as a limited-stop, high frequency and high quality bus service, therefore potentially makes valuable а contribution to improved orbital travel in south-east London if integrated with the tram network, in terms of both timetables and infrastructure. As this corridor proposal is developed, the Council will seek to work with TfL to understand whether there is a case to extend the corridor to provide interchange opportunities with the Elizabeth Line at Abbey Wood. The Council will, therefore, work with TfL to develop the infrastructure required to provide high quality, reliable service on this corridor.

To support the development of the Biggin Hill SOLDC and reduce car dependency the Council will work with TfL to improve bus reliability through the Keston Mark junction. However, this should not be seen isolation and should be developed as part of a wider package of enhancements to bus

services to Biggin Hill. This could include the introduction of express or limited-stop bus services to the SOLDC could act as rail feeders to help minimise car-borne trips that the employment growth in this area will create.

In the south of the Borough around Biggin Hill and Downe for example, buses are the only form of public transport and are often infrequent and therefore do not offer an attractive alternative to car use. Furthermore. some of these routes have longstanding bus reliability issues and do not run on Sundays or Bank Holidays, contributing to higher levels of car trips because no alternatives are available. Enhanced weekend and bank holiday services and frequencies for routes that do run should be considered to both deliver mode shift and open up Biggin Hill and Downe as leisure destinations. supporting accessibility to, for example, the new Biggin Hill Memorial Museum.

Too often the low number of users in rural locations results in stops in these locations being missed to recover time due to delays in the more congested urban areas. The Council will work with TfL to ensure that TfL's reliability procedures do not act to discourage bus usage in areas where there are limited alternatives to the car.

In areas of the Borough where densities do not make traditional bus services economically viable, the Council is keen to see the development of new types of bus

# What is Biggin Hill Strategic Outer London Development Centre (SOLDC)?

Biggin Hill Airport has been designated a SOLDC. The SOLDC concept seeks to support the growth of business and employment opportunities beyond central London. This involves realising the potential of such locations to develop their specialist economic growth. The exact nature of the Biggin Hill SOLDC is still under development but minimising vehicle trips is a priority in its planning.

service to serve these markets, for example, demand responsive transport. This may be suitable for enhancing connectivity from the South of the Borough to/from neighbouring villages in Kent.

A recent piece of TfL research into bus London's services to hospitals identified a connectivity gap in the bus network between the Princess Royal University Hospital, Orpington and West Wickham. Closing this connectivity gap has been a long term aim of local stakeholders and the Council will work with TfL to identify ways to improve this situation, costeffectively.

A further area the Council wishes to explore is the provision of additional new school bus routes to support independent travel and reduce school run trips and support the target set out in Outcome 3 for travel to school mode

share. Furthermore, by embedding the use of public transport from a young age, children are more likely to make smarter travel choices as they go through life. A recent notable success

has been the partnership working with TfL to introduce the new 684 route from Orpington to Charles Darwin School.



#### **Station Access**

The Council has a key role in facilitating sustainable transport access to stations to reduce car-based trip stages and parking pressures around stations. Cycling and walking will play an important part in reducing car-based trips to stations and provide active trip stages where residents are able to achieve their 2x10 minute sessions per day of physical activity. A number of the Borough's stations are on the Quietways network or routes proposed in Outcome 1 of this document.

The Quietways network will serve a number of stations, importantly providing links between different lines, thereby contributing to improved destination accessibility for residents. The Council will seek to maximise the investment in the strategic cycle network by working with the rail industry on supporting measures at stations on the strategic and local cycle network, such as:

- Improved public realm around stations, ensuring that stations act as gateways to the areas they serve. These will be exemplar projects for the Council and include tree planting, shade and shelter, integration between modes, use of high quality materials and be designed to offer a safe and secure experience for all users.
- High quality covered cycle parking, covered by CCTV with

- repair facilities or in cases of sufficient demand lockable hubs
- Improved signage to ensure stations are locally integrated
- Improved connections between stations and tram stops to facilitate orbital travel via out of station interchange

Stations will be prioritised on the basis of strategic fit alongside other projects such as Quietways and DfT funded Access for All, station usage and potential for mode shift to sustainable modes. Likely priorities for the three years of LIP3 are

- Kent House- linked to Quietway
- Lower Sydenham- linked to Quietway
- New Beckenham- linked to Quietway
- Clock House- linked to the Beckenham Road LIP funded corridor scheme
- Shortlands- as part of a Liveable Neighbourhood
- Elmers End- supporting TfL investment in the tram branch/stop

A key intervention for promoting cycling to stations and increasing cycling trip stages are high-quality cycle hubs to safely and securely park cycles. Twenty five of the twenty six stations in the Borough have some form of cycle parking facility. These vary in quality but in the majority of cases whilst these facilities are functional, a number no longer meet passenger expectations and would benefit from renewal/replacement.

Recently Bromley Council has invested in improving the facilities and capacity available at Bromley South and has delivered high-quality secure hub facilities at Elmstead Woods and Orpington.

Going forward the Council will seek to deliver upgrades to cycle parking at key stations where there is good potential for cycling or are on a cycle route. Where demand is sufficient the Council will look to deliver lockable secure hubs alongside free facilities, providing residents with a choice. At lower footfall stations provision will still be high quality and whilst perhaps not having lockable compounds, it will still be monitored by CCTV and be designed to reduce thefts from the start. These will also incorporate parking for larger cycles and if possible appropriate parking for electric bikes.

Delivering projects at stations is complicated bν the ownership structure of land adjacent to rail facilities, which generally belongs to Network Rail and is leased to the respective train operating company (TOC). However, via successful partnership working, the Council has already demonstrated how these improvements can be delivered and through partnership working with the rail industry, it has been possible to obtain third party funding, which the Council expects to continue, going forward.

As detailed in Outcome 1, the Council intends to develop a network of cycle routes on quiet streets or with

segregation to continue the development of the strategic cycle network in the Borough once the Quietways are completed. Of particular importance is the Borough's busiest station Bromley South, with over 8.5m entries/exits in 2016/17. The location of this station in Bromley town centre means that it is close to some of the most congested roads and junctions in the Borough. It is also located within the Bromley Town Area Action Plan area, designated for the delivery of significant housing growth and within the Bromley Opportunity Area as designated in the London Plan. These pressures mean that facilitating efficient use of highway space to access the station is essential to delivering a public transport network to meet the needs of a growing London and Bromley.

The Council therefore sees a major opportunity for cycle to rail trips to Bromley South station by providing a segregated cycle facility alongside the A21 with safe and easy to use junctions for cyclists. This facility would need to be delivered in partnership with TfL because the A21 is a TLRN road. Within TfL's strategic cycling analysis the A21 is identified as a medium priority connection and as a key project within the Council's cycle strategy. The opportunity should be taken to use land value capture mechanisms from development in the town centre to contribute to the project alongside TfL and Council funding. This link could also be designed to serve Bromley College, promoting

active travel trips to this key education centre for the Borough and wider south east London.

In addition to cycling, walking has an important role to play in station access and shifting trip stages away from car use and making travel by public transport a more attractive option as part of the whole journey experience. The Council will therefore seek to make access to stations easy and attractive by foot, to contribute to improving the whole iournev experience. This will involve delivering attractive station forecourts and public creating welcoming spaces. а entry/exit to the station with the public realm and station acting as a gateway to the Borough. Beyond this, the Council will seek to deliver walking environments that facilitate and promote efficient convenient and accessible interchanges between modes. making journeys public transport easier and more attractive options for travel. The Council will also seek to deliver and safe convenient crossings on the approach to stations to help communities access their station. These projects will vary in scale but the Council will seek to work with the station operator to seek funding from them to improve the appearance of their station alongside Council investment in access to the station and the public space around the station to create an attractive and welcoming experience to encourage the use of rail.

Although the majority of reasons for station access are for residents to

access employment and leisure, when considering the provision of facilities at stations, the needs of visitors to the Borough arriving by train or light rail will also be included.

#### **Station upgrades**

As gateways to the rail network, stations are vital facilities for residents but often the Borough's stations are in need of refurbishment and cannot cope with the demands now placed on them. If sufficient capacity is not provided, then not only will safety be compromised, but journey times will be increased due to increased dwell time. The Council is therefore keen to obtain investment into its stations from TOCs and the DfT as well as TfL for TfL managed London Overground stations.

Providing sufficient space at stations is key to running a high capacity metro network with effective interchanges. The Kent Route Study identified Bromley South and Beckenham Junction as requiring capacity enhancement work. Bromley South has been identified as requiring intervention during Network Control Period 6 (CP6) 2019 to 2024 and Beckenham Junction by 2044. The Council is keen to see these works take place and will lobby for work at both stations during CP6. The Council will also look to identify sources of third party and developer funding for station upgrades and will work to deliver complementary public realm and station access improvements where major station upgrades take place.

As well as these transport hubs, the Borough has 12 small stations (defined as those with less than 1m passenger entries/exits per year). The role of small stations as important to the communities they serve was identified in the 2017 London Travel Watch report 'Small stations — too big to forget'. However too often small stations fail to live up to passengers' expectations and fulfil their potential for serving the local community.

Recognising the importance of these stations, the Council will lobby operators to make improvements to

basic facilities such as seating, shelter and lighting. In some cases, it may be desirable for operators to repurpose space at the station to provide useful community and retail facilities to improve the offering to passengers and local residents.

To achieve this, consideration will be given the potential to seek to contributions developer to make station improvements where these will contribute to Outcome 8 of the LIP, Active, efficient and sustainable travel as the best option for travel from new developments.



The Council is also keen to work with operators to promote community involvement in stations, to help

improve the appearance of stations and to act as champions of the service locally.

#### **Outcome 5- Borough Objectives**

Enhancing the capacity and connectivity are key objectives for the Borough's public transport network. Investment needs to provide a reliable and convenient service that allows residents to undertake a range of trips without having to rely on a car and contribute to a reduction in car trips and car mode share. The objectives are split into two main categories, high-level network improvement objectives over which the Council does not have overall control, but works with industry partners to deliver, and secondly, station access objectives which the Council has control over and are therefore more specific.

#### High level connectivity proposals and objectives by 2041

- Reduced journey time between Bromley town centre and Canary Wharf
- Higher frequency rail service on Southeastern Metro services to Lewisham
- Reduced journey times between other boroughs and Bromley Borough to support regeneration and economic growth in the borough, including emerging plans for regeneration of Bromley South and Orpington town centre.

These are long term objectives and it is recognised that they will take until 2041 to be fully realised. In the period of the LIP3 delivery plan, the Council will aim to have worked with TfL, Network Rail and other partners to undertake or contribute studies that provide costed options for delivering the above connectivity objectives.

#### Station access proposals and objectives

By 2022, the Council will aim to have improved walking and cycling access to stations in the borough to reduce short car trips and specifically, the borough will aim to:

- Have 25% of the Borough's stations served by new or upgraded cycle infrastructure (e.g. routes, crossings and area based schemes)
- Have worked with the rail industry to deliver cycle parking upgrades at 25% of Borough stations
- Deliver at least 1 secure cycle hub

## Outcome 6: Public transport will be safe, affordable and accessible to all

#### Challenges and opportunities

The number of residents with mobility impairments is expected to increase by 9% from a 2010 baseline. Providing an accessible transport network is essential to enable these residents to maintain independent lives, a key priority of the 'Building a Better Bromley' vision.

#### **Rail Accessibility**

The Borough has benefited from significant funding from the 'Access for All Programme' to make Bromley South, Orpington and Crystal Palace stations accessible. Further investment is proposed by the DfT which should see Shortlands station made fully accessible following the installation of lifts in 2019. Both Petts Wood and St Mary Cray have also been proposed as Access for All projects, however, their delivery and funding is now less certain as they are likely to be delivered by Network Rail in CP6. The Council will, therefore, lobby the DfT to ensure that all proposed Access for All projects are completed during the first half of CP6.

To enhance the range of destinations that residents can reach on the step-free Network, the Council will continue to lobby for further Access for All (or similar) funding to make Borough stations fully accessible. At present investment has focused on the line

from Orpington to Victoria with four stations having benefited from funding.

There is a strong local campaign for improving access to Penge West Station because, at present, there is only an entrance to the station from Anerley Park and no-step free access to the southbound platform. The proposed accessibility scheme would see the old bricked up entrance onto Penge High Street reopened and a new entrance from the southbound platform opened onto Meaford Way. In addition to creating step-free access to all platforms reopening the entrance onto Penge High Street would support the ongoing regeneration of the area. It would also reduce the distance between the entrances of Penge East and West stations, thereby improving of station interchange the out objective, and opportunities for orbital trips. if supported complementary walking route and public realm improvements between the stations.

The Hayes line benefits from a number stations having level access between the street and platforms, however. the lack of accessible platform interchanges and out of station accessible routes are often long and inconvenient. A priority for improved accessibility on the Hayes line is therefore at Elmers End, because of the interchange opportunities it offers with London Trams and the bus station. The

Council will therefore look to work with TfL and Network Rail to seek to realise a scheme that can be delivered to complement TfL's investment in tram capacity on the branch.

The Council will also lobby for accessibility improvements at stations on the line from Orpington serving London Bridge, Charing Cross and Cannon Street, in particular, Chislehurst but also others such as Elmstead Woods.

To add value to Access for All schemes, the Council will undertake audits of the area surrounding a station with the involvement of key access group and stakeholders to deliver small low-cost accessibility improvements such as the provision of dropped kerbs and the removal of unnecessary footway clutter that could impede movement, particularly for wheelchair users.

When undertaking schemes nearby, and where reasonably practicable, the Council will also seek to upgrade taxi ranks to make them accessible.

#### **Bus Accessibility**

Buses form a key part of the transport network and serve destinations throughout the Borough. Providing an accessible bus network is therefore important for enabling the Borough's residents with mobility impairments to travel independently and spontaneously. Providing bus stop accessibility enables a safer stopping procedure for buses. The Bus Stop

Accessibility criteria enable buses to pull up parallel to the kerb and deploy the ramp by ensuring the bus stop area is guaranteed to be free of parking, there is sufficient kerb height and no clutter is present in the bus boarding and alighting zones. This means buses are able to pull up to the kerb, reducing the risk of trips and falls for people boarding and alighting buses. A clear stopping zone also means that less sharp movements are required on the approach and exit of the stop reducing the likelihood of inbus falls, supporting the Council's Zero KSI objectives to make the Borough's roads safer as set out in Outcome 2.

Central to achieving this is providing accessible bus stops that guarantee buses access to the kerb, thereby avoiding passengers having to step into the road to board and alight. This minimises the step between the kerb and bus also enabling ramp deployment for wheelchair users. The Council's view is that bus stop accessibility starts from each resident's home and thus is wider than the final step, so it is important not to deliver bus stop accessibility improvements just in isolation.

Whilst the rural nature of many stops means that they are not suitable to be made fully accessible, the Council will work towards 95% of all urban stops being wheelchair accessible by 2025, in accordance with the Council's duty under the Equalities Act (2010) However the number of stops in the Borough makes this a significant challenge and the Council recognises

that this must be delivered in a costeffective and value for money way for public money with low cost and schemes and ones where there is high demand prioritised. The Council will, therefore, seek to include accessibility improvements of stops and journeys to/from them into other traffic schemes to increase the accessibility of the bus network whilst minimising disruption of works. The Council will also improve accessibility at stops where a demand is required e.g. where issues have been identified by operators through the Council's ongoing liaison with them. Other stops which will be a high priority to make fully accessible are those serving railway stations and hospitals, care homes and other health services. again considering the full route. As part of this investment, the Council will seek to work with TfL to ensure that stop location remains optimal and supports demand and bus journey time reliability. The Council will seek TfL support when approaching operators etc. to make their infrastructure accessible.

Beyond this, any further urban bus stops where there aren't technical or stakeholder challenges and need can be demonstrated. will be made accessible on a rolling basis as funding is made available. The Council will continue to seek that all new urban Bus Stops delivered, at locations it supports, in the Borough are accessible.

It is also recognised that in addition to the physical interventions to make stops accessible, guaranteeing accessibility will require improved levels of enforcement by both the Council and Police to ensure that stops are not blocked by other vehicles waiting and loading or parked.

#### **Outcome 6- Borough Objectives**

#### **Proposals**

- Lobby the DfT to make Chislehurst or Elmstead Woods and Penge West stations accessible
- Deliver an incremental and prioritised programme of bus stop accessibility improvements

#### **Objectives**

- Ensure that 100% of bus stops at station interchanges and serving hospitals are fully accessible by 2021/22
- Work towards 95% of urban stops i.e. those accessed by footways, being wheelchair accessible by 2025Work with Network Rail to deliver Petts Wood and St Mary Cray Access for All by the end of CP6 (2024)
- Secure funding from the DfT for further Access for All (or similar) at Chislehurst or Elmstead Woods and Penge West



# Outcome 7: Journeys by public transport will be pleasant, fast and reliable

# **Challenges and opportunities**

An efficient and reliable bus network is essential in providing a good public transport experience in the Borough and in many areas of the Borough that aren't served by rail or tram, buses are the only form of public transport available. In such cases, they play a vital role in reducing car dependency and isolation for those without access to a car. Furthermore, an efficient highway network where unnecessary trips by car are minimised is important for reducing traffic which causes unreliable journeys and delays to the bus network.

# **Bus reliability**

As with many areas in London, mean observed bus speeds have declined in the Borough in recent years, with an average decline of 4.7% from 2013 to 2017. Reductions in speed mean that bus journey times are less competitive with cars and increases their operational costs through the

# What is Excess Wait Time (EWT)?

This metric applies to high-frequency routes and is the additional wait experienced by passengers due to the irregular spacing of buses or those that failed to run compared with the scheduled wait time between buses.

additional resources required to maintain timetables. Improving bus speeds is therefore a Council priority, without which the further deterioration in bus speeds will impact upon the viability of the network and quality of service.

Of the Borough's top 20 busiest bus routes in terms of ridership (three year average) over 25% are failing to reach their Excess Wait Time (EWT) targets. These are all high-frequency routes carrying significant volumes of passengers, so any delay has a significant financial cost in terms of lost time, reduced revenue and resource increase for TfL.

Low-frequency routes in the Borough also suffer from poor reliability, with over half of routes failing to reach their target for on-time arrival. Many of these services offer the only available public transport in some areas and, therefore, poor reliability has an adverse effect on residents' ability to plan journeys which, ultimately, discourages bus use.

In a number of cases, improvements to key junctions and corridors will benefit a number of routes, however, during the lifetime of the LIP, it will be necessary to continue to work with bus operators to understand where there are localised issues that impact on service reliability. A number of bus hotspots where bus speeds are low have been identified, primarily at

junctions. This high-level analysis of bus speeds in the Borough has focused on the two lowest speed categories of 0-5mph and 5-10 mph. Analysis of higher speeds would include too many roads to be meaningful. It is also important to appreciate that locations with higher speeds may deteriorate over time and could be identified at some time in the future for bus reliability improvements. More localised issues will be identified in consultation with bus operators.



Fig. 17	Fig. 17 Bus usage and performance analysis								
Route	Number of instances of hot spot delay	Utilisation rank 3yr average	Average EWT	% On Time	EWT Target	% On Time Target			
176	0	1	0.88		1.3	Ŭ			
208	4	2	1.01		1.2				
54	1	3	1		1				
3	0	4	0.99		1.2				
51	2	5	1.41		1.1				
321	0	6	1.08		1.3				
157	1	7	0.98		1.2				
75	1	8	1.1		1				
161	1	9	1.47		1.1				
119	3	10	1.05		1				
197	0	11	0.88		1.1				
358	7	12	1.03		1.1				
261	3	13	1.29		1				
249	1	14	0.56		1				
410	1	15	0.92		1.1				
227	2	16	1.11		1				
417	1	17	0.81		0.9				
432	1	18	0.72		0.9				
450	1	19	0.88		1.1				
194	3	20	0.67		1.1				
320	4	21	1.24		1.1				
124	0	22	1.27		1.1				
269	2	23	1.3		1				
289	1	24	73.4		78				
314	3	25		77.7					
126	2	26	0.64		0.9				
61	5	27		80		78			
322	1	28	1.49		1.1				
R9	1	29				70			
160	1	30		80.8		78			
162	4	31		79.1		78			
336	3	32		79.5		78			
273	3	33		68.9		78			
353	2	34		81.7		82			
367	4	35		72.6		82			
R8	1	36		70.9		82			
356	1	37		80.1		82			
R1	3	38		88.2		82			
R10	1	39		71.9		?			

R11	2	40	0.68	0.8
R4	1	41	80.6	86
352	2	42	81.8	82
354	1	43	77.9	82
B14	2	44	70.2	78
R2	2	45	88.3	82
138	2	46	78	86
246	2	47	79.3	86
R7	1	48	72.4	86
R3	1	49	81.6	82
R6	1	50	78.3	86
464	0	51	84.2	86
146	2	52	79.3	86
R5	1	53	75.1	82

Fig. 18 Bus speed hotspot analy	ysis	
Hotspot	Routes Affected	Notes
Keston Mark and A232 between Coney Hall and Locksbottom	353, 320, R2, 664, 654, 684	Continue to work with TfL to develop proposals to improve bus reliability and support the development of the Biggin Hill SOLDC. Consideration should also be given to enhanced bus service to serve the SOLDC and connect it with rapid public transport services to the nearest railheads.
Elmers End	289, 367, 356, 54, 194, 358	Investigate interventions measures for the junction of Croydon Road and Elmers End Road. Proposals could be expanded to become an area wide scheme to improve the public realm and improve pedestrian access to buses, trams and trains. Consider the removal of the gyratory around Elmers End Green to create a new public space and improve pedestrian access to the shops, this could include making the arm of the gyratory nearest the shops access for deliveries, buses and cycles only to provide buses with greater priority and improve journey time.

Crystal Palace Parade/ Anerley Hill	157, 249, 322, 358, 410, 417, 432, 450, N2, N3, N137	Needs further investigation
Newlands Park	194, 75	Needs further investigation
Chislehurst Common	61, 160, 161, 162, 273, 269, 625, 638, 661, N136	Schemes have previously been proposed in this location however have been unable to be implemented due to issues with the Common.
Leesons Hill/St Paul's Wood Hill	61, 273, 661, R1	Needs further investigation
Crofton road from War memorial roundabout to Station Approach	51, 61, 208, 353, 358, 654, 684, B14, R1, R2, R3, R4, R5, R6, R7, R8, R9, R10, R11, N199	Needs further investigation
The Swan Junction West Wickham High Street	119, 194	The Council has an aspiration for a transformative public realm scheme on West Wickham High Street that could support delivery of improvements at this location
Shortlands	227, 354, 358, 367	Proposals for a Liveable Neighbourhood are currently under consideration.
Westmoreland Road/ Masons Hill	61, 119, 138, 146, 162, 208, 246, 261, 314, 320, 336, 352, 358, 367, 638, N3, N199	A major town centre access scheme is required for this location that should also improve cycling and walking access to Bromley town centre.
Bromley Town Centre Widmore Road/Kentish Way	61, 119, 126, 138, 146, 162, 208, 227, 246, 261, 269, 314, 320, 336, 352, 358, 367, 638, N3, N199	TLRN
Bromley Town Centre High Street/ Elmfield Road	126, 162, 208, 261, 314, 320, 336, 358, 638, N199	A major town centre access scheme is required for this location that should also improve cycling and walking access to Bromley town centre.
A224 Corridor from High Street/Court Road- priory Gardens to Crittall's Corner	51, 273, B14, R1, R11	Whilst a number of schemes have taken place on to reduce congestion on the A224 in recent years, bus speeds remain low for a 40mph corridor. Given the width of the corridor, consideration should be given to allocation for space efficient modes.

In order to improve bus speeds and reliability. the Council intends to develop proposals to tackle these hotspots and other localised issues through a range of measures and will where appropriate submit bids for funding from TfL's Bus Priority Programme. The types of intervention will be determined in a case by case basis however careful consideration will need to be given to the design of schemes to ensure that they lock in bus reliability and improvements for active modes alongside the zero KSI aspiration and road danger reduction objectives and do not lead to increases in general traffic capacity that are quickly 'back-filled' through induced demand. On corridors where the volume of buses is sufficient to warrant it, road space-based bus priority measures may be considered. also important to ensure that bus reliability measures deliver benefits for walking and cycling.

The types of intervention that might be delivered are naturally limited by

available road space it is SO anticipated that the use of innovative signal technology at key signalised junctions will form a key part of the projects to enhance bus reliability. On a more localised level consideration can be given to removing parking that impacts bus reliability and to easing turns at junctions which buses find difficult to safely and efficiently negotiate.

As part of the preparation of this LIP, the Council has reviewed the hours of bus lane operation and effectiveness of existing bus lanes in relation to bus speed maps provided by TfL. number of cases, it is recommended that extended hours of operation, including weekends, are considered to provide more reliable bus journey times throughout the week and reduce traffic volumes at these bus speed hot spots through mode shift. These proposals will be developed and prioritised alongside operators and TfL with funding expected to come from bids to TfL's Bus Priority Programme.

Fig. 19 Bus Lane timing analysis									
Lengths of road	Times of operation	High level suggestions for review							
BROMLEY COMMON,	7am to 10am Mon to Fri	Consider off peak and weekend operation							
CRYSTAL PALACE PARADE, Crystal Palace - east side,	24 hours	Crystal Palace bus station project.							

HIGH STREET, Bromley – north east side,	7am to 7pm Mon to Sun	Look to extend bus lane further along the high street and provide greater signal priority as part of Bromley T/C junction project
MITCHELL WAY, Bromley - eastern arm	At any time	Review design as part of TfL Sherman Road project
CRYSTAL PALACE PARK ROAD, Crystal Palace - south west side	7am to 10am and 4pm to 7pm Mon to Fri	Consider off peak and Saturday operation
BECKENHAM LANE,	7am to 7pm Mon to Sun	Retain and review whether signals should provide greater priority at junction
LONDON ROAD/HIGH STREET, Bromley - east side,	7am to 7pm Mon to Sun	Retain and review whether signals should provide greater priority at junction
HIGH STREET, Penge - south west side,	7am to 10am and 4pm to 7pm Mon to Sat	Review bus performance in the area upon completion of the Penge High Street scheme
HIGH STREET,PENGE - north east side,	7am to 7pm Mon to Sat	Review bus performance in the area upon completion of the Penge High Street scheme
BROMLEY ROAD, Shortlands - north side,	7am to 10am Mon to Fri	Operators have asked for this Bus Lane to be extended northwards, this should be considered. Consider Saturday operation. Review signal priority as part of Shortlands LN scheme proposals.
WIDMORE ROAD, Bromley - south side,	7am to 10am Mon to Fri 10am to 4pm Saturday	Retain existing provision
ANERLEY ROAD, Anerley - north east side	4pm to 7pm Mon to Fri	Review after completion of Green Lane scheme

7am to 10am and 4pm to 7pm Mon to Fri

Review the hours of operation as part of a wider review of congestion on this section of the A224

The Council intends to work with TfL to review duplications of parts of bus routes now that the introduction of the 'hopper' fare now makes bus changes more viable. The removal of route duplications can improve bus reliability, and allow the network to respond to changing demand within a restricted resource. It is also important to reduce bus congestion through town centres to improve air quality.

Reliability of routes serving Biggin Hill are a particular issue for residents given the isolated nature of the area with buses providing the only public transport in the area. Reducing congestion at Keston Mark junction and other reliability hot spots in the area will be necessary to improve the reliability and attractiveness of the bus service for residents and visitors to Biggin Hill.



# Rail reliability and timetabling

A key Council priority is rail reliability, as it is vital to give residents the confidence in the public transport network and to encourage mode shift to public transport. Reliability is especially important for journeys where passengers are required to make interchanges between services.

Whilst the Council has no direct influence over the operation of the railways, it will continue to work closely with the rail industry to seek enhancements to capacity and improvements to reliability. The Council will continue to lobby the rail industry to improve reliability representing the views of the Council at stakeholder forums and continuing to make the case for metro style where timinas operations operating practices are optimised to ensure right time departure.

Additionally, the Council will work with TfL and Network Rail to maintain the structural integrity of the bridges over the railway. Bromley will also examine the possibility of road/rail incursion on our road network (where a vehicle leaves the road and intrudes upon or obstructs the operational railway) and identify any preventive or remedial actions which may be necessary. Consideration will also be given to how the Council can work with Network Rail to reduce instances of bridge strikes, which cause delays for both rail and road networks.

Effective movement of passengers around stations is a key part of efficient train dispatch, contributing to performance. As identified in Outcome 5, the Council will lobby the rail industry and work with partners to deliver upgrades at Bromley South and Beckenham Junction to improve passenger flow, improve safety. contributing to reduced dwell time and improved reliability.

The Council will lobby for the delivery of a modern metro style railway alongside the important fast mainline services that provide vital links to central London. Improvements to both types of service are important and improvements on one must not impact negatively upon the other. The Council is keen to better understand what a simplified service pattern could deliver in terms of increased frequency and enhanced reliability. Similarly, the Council will lobby the rail industry to produce timetables which reduce 'slack' and free up additional capacity through better asset utilisation. Taking this approach will also allow journey times to be reduced by eliminating unnecessary and wasteful recovery time which has crept into schedules.

Whilst demand is lower for services at weekends than during weekday peaks, the reduction in frequency to some stations in the Borough at weekends means that public transport is not an attractive or convenient option for leisure travel or those employed at weekends. The Council will, therefore, lobby for increased weekend frequencies throughout the Borough,

ideally with a minimum 4tph service throughout the week. Similarly, as the Night Tube network has shown, late night services are popular where they are provided, allowing people to access employment, cultural and leisure opportunities throughout the city without having to drive or use PHVs/taxis. Given the importance of links to the CAZ, the Council will lobby operators to provide later last trains from central London. However, later services will impact on the time available for maintenance, which must not be compromised if it risks affecting key peak hours services.

## **Outcome 7- Borough Objectives**

#### **Proposals**

- Develop bids to TfL's Bus Priority Programme for schemes to improve bus reliability at identified reliability hotspots
- Review hours of bus lane operation to ensure they are fit for purpose to support bus reliability
- Lobby the rail industry to deliver a reliable railway and for a modern metro style railway alongside the important fast mainline services

#### **Objectives**

The Council will aim to Maintain Excess Wait Time (EWT) annually at less than or equal to 1.0 minutes.



# Outcome 8: Active, efficient and sustainable travel will be the best option in new developments

### **Challenges and Opportunities**

Bromley's Local Plan sets out planning deliver the policies to Council's transport objectives. Public transport, cars, cycling, and walking are often used in combination to make journeys. **Despite** this, peak-time traffic congestion and high levels of car journeys remain predominant transport issues. As an outer London Borough, the Council recognises that transport issues also arise from trips through the Borough. In order to mitigate these pressures, the Council will frequently submit comments on developments close to the borough's boundaries; in borough development proposals that are likely to have significant transport, implications will be assessed for their impact on all modes of travel. Such proposals shall be accompanied by a Transport Assessment which should reflect the scale and likely impact of development. For example, the assessing the volume and destinations of trips, setting out the impacts of their development on the local transport network (and strategic road network where applicable) and propose appropriate mitigation measures to deal with the impacts and to integrate the development into the cycling and walking network plus provide linkages to the rail network in order to ensure all modes of transport are truly viable travel options for residents to minimise the scenarios where car-based trips

are the only viable option. To achieve this some developments may need to fund the linkages from the development site to the external network.

Developments that generate а significant movement should be located where the need to travel will be minimised and the use of sustainable modes maximised. transport developments located in positions accessible or capable of being made accessible by a range of transport modes. Where necessary, developers will be required to enter into an agreement to submit and implement acceptable Travel Plans and Delivery and Servicing Plans.

Bromley's Local Plan sets parking standards which the Inspector, through their Report on the Examination of the Bromley Local Plan, has found to be sound. These parking standards reflect the Borough's diverse geography, accessibility destinations and residents for both employment and leisure. The standards also reflect the expectation that developments should not result in parking pressures on the surrounding road network. The Local Plan standards provide a degree of flexibility with each application to be judged on its merits. In certain cases, the Council has permitted lower levels of parking than set out in planning policy though mitigation for example, the car-free Orpington Halls

development with the supporting car club and reduced levels of parking at some of the developments in Bromley Town Centre. Furthermore, the council objective is to locate major development to maximise the use of public transport by residents in support of the LIP objectives. Furthermore, the Council's adopted parking standards in the Local Plan set maximum parking standards higher in areas of accessibility (PTAL) recognising the transport choice that these areas provide, and are likely to have restrained parking with the use of CPZs restrictions as is consistent with the approach of this LIP.

The draft London Plan is currently (Spring 2019) subject to Examination in Public to which the Council is making representations. Bromley's local plan is developed under a separate process to this LIP, involving consideration of conformity with the adopted London Plan, the National Planning Policy Framework and local circumstances. The Housing Strategy and draft London Plan will considered by future updates of the Council's Local Plan and Town Centre Area Action Plans, developed jointly by Transport, Regeneration and Planning Policy teams within the Council.

Residents of new developments should not expect to be permitted to apply for CPZ permits, and where appropriate developers mav be expected to facilitate and encourage car club usage. In areas without CPZs, Bromley's Local Plan aspires that developments will accommodate

parking spaces in accordance with standards reflect adopted that accessibility limiting on-street parking. On-street parking which may create street environments that deter cycling and walking. Developments will be expected to detail how they mitigate any increased demand for on-street parking. Throughout the term of the LIP, it will be used by the Council's Highways team as а statutory consultee for planning applications, to respond to consultations to limit increases in pressure for kerb space.

To promote sustainable modes. developments may need to incorporate or contribute to improvements to the highway network including traffic management measures and layout that is designed to provide pedestrians and cyclists with safe and attractive routes, segregated e.g. paths. including from each other. These may assist in limiting the impact of the development and are designed to be sensitive to the surroundings as well as encourage walking and cycling through the provision of suitable facilities such as high quality i.e. secure, well-lit and covered cycle parking provided in accordance with the London Plan and London Cycling Design Standards (LCDS).

The Council's proposals throughout this LIP Outcome 1-7, to reduce car dependency through the development of alternatives to car use such as the strategic and local cycle networks will play an important role in reducing car dependency in new developments. To ensure that new development is

served by these networks, developers may be required to contribute to providing high-quality links between their developments and the borough's walking and cycling routes. Furthermore, it is the Council's aspiration for developments to be in sustainable locations, as expressed in the Local Plan, close to existing facilities, where the need to travel means that they should benefit from good access to public transport, the benefits of which can be enhanced. and car dependency reduced, through the Council's proposals to improve stations active travel access to including walking improvements and delivery of secure cycle hubs.

The provision of high-quality alternatives to car use, including where appropriate the introduction of car clubs into new developments, is aimed at ensuring that the choice of journey mode is dictated by the destination. Car clubs whilst helping to reduce private car ownership and use may also have an important role to play in limiting the growth in increased use of taxis and PHV from new developments

for trips transport where public alternatives not available. A are significant in taxi/PHV increase associated with new development could contribute to congestion through dead-mileage. Therefore, car clubs are seen as an important component in limiting the increase in traffic associated with development, thereby contributing to Good Growth.

Where appropriate the Local Plan may require developers to undertake a Road Safety Audit of their proposals as part of a Transport Assessment to ensure that development creating significant new risks on the road network for all road users. Reflecting the National Planning Policy Framework which points to an overall need to reduce the use of highemission vehicles, Policy 30 of the Local Plan requires 1 in 5 car parking spaces to be provided with electric vehicle points. Active charge provision, with charge points and passive provision with ducting ready for future demand when units could be easily installed assists in futureproofing development.

# Outcome 9: Transport investment will unlock the delivery of new homes and jobs

### **Challenges and Opportunities**

The Council will work with and lobby partner agencies including Transport for London (TfL), Network Rail, and Department for Transport (DfT) to secure investment in transport infrastructure for the benefits of the Borough, such as increasing capacity and making improvements to public This is critical to the transport. development of the Borough. In particular, improvements in public transport connectivity to Canary Wharf and East London to Bromley Town commitments Centre and dedicated off-road cycle route along A21 support improved will connectivity and unlock development outlined in Bromley's Town Centre Area Action Plan in a sustainable way.

The Council, working with other boroughs and TfL, also intends to for explore options new public transport connectivity on corridors where growth either in Bromlev or neighbouring boroughs could unlocked by cross borough transport investment. The Council is particularly keen to understand the potential for high-end Bus Rapid Transit to improve connectivity and support the delivery housing delivery.

Where appropriate, developments may be expected to contribute towards the cost of implementation of the strategic transport schemes either through a local Community Infrastructure Levy (CIL) (currently being developed) or S106 Agreements for site specific Developers Bromley matters. in already contribute to the Mayoral Community Infrastructure Levy for Crossrail. To ensure alignment with the LIP, MTS and more generally with the Healthy Streets approach, the Council will be refreshing its Infrastructure Delivery Plan. This will be based on the need to prioritise investment in active travel and public transport infrastructure. The interventions in the transport section of the IDP will mostly be taken from table 3 of this LIP which sets out the long term interventions the Council believes are necessary to deliver the objectives of the LIP and mitigate the impact of growth in a sustainable way to 2041.

It is also important to recognise that to ensure residents have a true choice of transport modes, that the transport investment encompasses both employment and leisure requirements of residents.

As previously noted transport and transport investment is also important in sustaining local facilities as shorter journeys from the new developments are inherently more sustainable.

# **Outcome 8 & 9- Borough Objectives**

The Council's objectives for growth relating to Outcome 8 & 9 are set out in the Council's Local Plan

https://www.bromley.gov.uk/info/1004/planning\_policy/153/developing\_bromley\_s\_local\_plan

Whilst working towards its targets set out in the Local Pan, the Council will seek to reduce and mitigate the impact of new development on transport networks, including the location of development where the need to travel will be minimised and the use of sustainable transport modes maximised.

A key objective is for new development to promote sustainable modes, and to incorporate or contribute to improvements to the transport network including measures to encourage walking and cycling.

The Council will aim to secure high quality cycle parking in accordance with the Local Plan and delivered to London Cycling Design Standards (LCDS) in new developments.

The Council will seek to mitigate the impact of development by obtaining contributions towards the cost of implementation of the strategic transport schemes either through a local Community Infrastructure Levy (CIL) (currently being developed) or S106 Agreements for site specific matters. Developers in Bromley already contribute to the Mayoral Community Infrastructure Levy for Crossrail.



# Other Mayoral Strategies<sup>12</sup>

The Mayor of London has published a number of strategies which the Council has taken account during the development of this LIP.

# Housing Strategy and Draft London Plan

The Council acknowledges the important link between transport and achieving sustainable growth minimises the impact of development. The Council's approach is set out in detail in its Local Plan and is covered briefly in Outcomes 8 and 9 of this LIP. The Housing Strategy and draft London Plan will be considered by future updates of the Council's Local Plan and Town Centre Area Action Plans, developed jointly by Transport, Regeneration and Planning Policy teams within the Council.

# **Economic Development**

The LIP supports the Economic Development strategy's aim to improve employment and education outcomes, by delivering new connectivity to increase opportunities for work and education in the Borough, including improving travel options for residents from other Boroughs to travel to the Borough's key employment and educational sites.

### **Environment**

The Council has considered Mayor's Environment strategy which has informed the approach Outcome 4. The Council's proposals have responded to the Mayor's concerns about flood risk with the approach to SUDS within transport schemes, set out in Outcome 4. The Council's proposals for to anti-idling, electric vehicle charging and work in and around the AQMA and air quality focus areas is intended to respond to concerns about Air Quality, as are the proposals for tree planting, which also contribute maintaining to and enhancing biodiversity.

# **Health Inequalities**

This LIP aims to provide transport choice for residents and visitors to Bromley, offering the opportunity to choose to walk or cycle, if they wish to. This includes promoting active travel to schools, promoting healthy lifestyles from an early age and reducing childhood obesity.

# **Cultural Strategy**

There are no specific policies within the draft Cultural Strategy that the Council is required to consider as part of this LIP. However, the Council will use transport schemes to enhance the offer of town centres in line with the Building a Better Bromley objective of 'Vibrant Town Centres'. Where appropriate larger schemes may seek to enhance and promote the Borough's heritage.

<sup>&</sup>lt;sup>12</sup> Requirement R12: Other Mayoral strategies are also relevant to LIPs, and boroughs should have regard to these as they are published.



# Introduction

This chapter sets out Bromley's Delivery Plan for achieving the objectives of this LIP. It includes:

- Linkages to Mayor's Transport Strategy priorities
- A list of potential funding sources for the period 2019/20 to 2021/22:
- Long-term interventions to 2041
- Three year indicative Programme of Investment for period 2019/20 to 2021/22
- A detailed annual programme for 2019/20

# Linkages to the Mayor's Transport Strategy priorities<sup>13</sup>

The Delivery Plan was developed to align Bromley's projects and programmes with the policy framework of the Mayor's Transport Strategy, the overarching mode share aim, each of the nine outcomes, and the relevant policies and proposals detailed at a local level in this LIP.

Each of the programmes is intended to overcome barriers to travelling actively

or using public transport, for example, whilst Casualty Reduction and road danger reduction, is primarily to work towards zero KSIs, schemes will also contribute to feelings of safety and encourage more people to walk or cycle. Projects will also be designed to offer a matrix-based approach to benefits realisation, considering how a scheme could be enhanced with small details or consideration of best practice to improve conditions for as many modes as possible, contributing the MTS outcomes.

The programme is set out in Table 1 which shows overall programme headings underneath which key projects/interventions are identified. In many cases, these projects will be spatially defined during Investment for period 2019/20 to 2021/22.

Requirement R13: Boroughs are required to outline projects and programmes that contribute to the delivery of the Mayor's Transport Strategy – including the overarching mode share aim, each of the nine outcomes and the relevant policies and proposals – in preparing a Delivery Plan.

TABLE 1 - Linkages between LIP projects and programmes and the Mayor's Transport Strategy outcomes									
Due is at / Due success	MTS mode share	MTS outcomes							
Project / Programme	Improving active, efficient and sustainable mode share	No 1:-Active	No 2:- Safe	No 3:-Efficient	No 4:- Clean & Green	No 5:- Connected	No 6:- Accessible	No 7:- Quality	Nos 8 & 9 Sustainable Growth /Unlocking
Network Reliability									
BPP bid development	<b>✓</b>			✓		<b>√</b>		✓	✓
Minor bus reliability improvements	<b>✓</b>			✓			✓	<b>√</b>	✓
LN Match Funding									
LN Match Funding	<b>✓</b>	✓	<b>√</b>	✓	✓	✓	<b>√</b>	✓	✓
Casualty and road danger reduction	<b>✓</b>								

Cluster sites and skidding accident mass action	✓		<b>√</b>					
Speed management and road danger reduction	✓	✓	<b>✓</b>					
Local Neighbourhood schemes	✓	✓	✓	✓	✓			
Carriageway marking reviews	✓		✓					
Local Cycle infrastructure								
Local Cycle network development	✓	✓	✓	✓	✓	✓		✓
Cycle Parking	✓	✓	✓	✓				
Cycle contraflows and small interventions	✓	✓		<b>√</b>				
Active corridors								
Crofton Road phase 2	✓	✓	<b>✓</b>	✓	✓		✓	
Beckenham Road Corridor enhancements	✓	✓	<b>✓</b>	✓	✓	✓	✓	
Walking infrastructure development	✓							

Severance reduction	✓	✓	✓	✓				
Healthy routes to schools inc. School Streets and SKC cameras	✓	✓	✓	✓	✓			
Walk London network enhancements	✓	✓	<b>✓</b>					
Public Transport interchange and access								
Elmers End access improvements	<b>✓</b>	<b>√</b>	<b>✓</b>	<b>√</b>		<b>√</b>	<b>√</b>	
Access for All supporting measures	<b>✓</b>	✓					✓	
Cycle Hubs at stations	✓	✓	<b>✓</b>	<b>√</b>		✓		
Bus Stop improvements	<b>✓</b>		✓				✓	
Parking controls and Kerb space management								
CPZs (New/Reviews) and parking at stations	<b>✓</b>			✓				
Individual Parking Assessments (IPAs)	<b>✓</b>		✓	<b>√</b>				
Car club/EVs initiatives	<b>✓</b>			<b>✓</b>	✓			

Scheme development									
Advanced planning for future schemes	✓	<b>√</b>	<b>✓</b>	✓	✓	<b>✓</b>	✓	<b>~</b>	✓
Non-infrastructure development	✓	<b>✓</b>		✓					
RS education and Behaviour Change initiatives									
Cycle Training & Promotion	✓	✓	<b>✓</b>	✓					
Mode Shift Marketing	✓	<b>✓</b>	<b>✓</b>	<b>✓</b>	<b>✓</b>				
Travel Planning Activities (inc. School expansion programme support)	4	<b>√</b>	<b>✓</b>	<b>√</b>	<b>✓</b>				
SCP support grants	✓	<b>√</b>	<b>✓</b>						
Road Safety Education	✓	✓	✓	✓					

## TfL Business Plan<sup>14</sup>

In developing and preparing the Council's programme of works (as outlined in the Delivery Plan), the Council has considered the Mayor's aspiration to deliver the major projects in TfL's Business Plan and the milestones associated with these projects — including major infrastructure associated with Growth Areas and Opportunity Areas.

Notably, the Council will continue to work with TfL to deliver the two cycle routes (currently referred to as Quietways) proposed for Bromley in Appendix 1of the Cycling Delivery Plan, 2019-2024 during LIP3 and will commit funding to deliver complementary measures and launch packages to derive additional benefits from this funding stream.

The Council, on the basis of advice received from TfL regarding congestion, supports TfL's investment in the A21 Tweedy Road at the junctions of Sherman Road, East Street and Mitchell Way in Bromley North. This scheme will create a safer

and more pleasant environment for cyclists and pedestrians with new, direct crossings and a new traffic signal for cyclists crossing between Sherman Road and Bromley North Village/North Street, reducing severance caused by the A21. The project will also provide more space for buses leaving the bus stands at Bromley North so they can access bus stops more safely and easily, which will improve bus reliability. The Council understands that the general performance of the junction should also improve. Importantly as part of the scheme, the street environment in this part of Bromley North will be improved with resurfacing, new signage and refreshed road markings, to complement the public realm style of Bromley North Village.

This junction improvement will form an import part of the local cycle route proposed from Bromley town centre to Grove Park via Sundridge Park which the Council will seek to deliver during LIP3 to unlock the benefits of TfL's investment in the Tweedy Road/Sherman Road junction.

\_\_

<sup>14</sup> Requirement R14: When preparing their LIPs, boroughs are required to take into account the major projects and investment in all modes of transport, as well as the investment in the road network that may impact on their borough, as set out in the TfL Business Plan.

# Sources of funding<sup>15</sup>

Table 2 identifies potential funding for implementation of sources Bromley's LIP3, including the anticipated level of LIP funding allocation from TfL, contributions from the Council's own funds, and funding from other sources Mayoral and third party sources.

The key source of funding is the LIP Formula funding Corridors Measures allocation. Supporting Figures provide by TfL indicate that Bromley will receive £2.076.1m in each of the three years of the LIP3 delivery An allocation of £100k Local plan. Transport Initiatives is also expected to fund local transport priorities. The Council will look to submit bids to the Bus Priority Programme as schemes to address bus journey time reliability issues identified in Outcome 7 are developed.

Additionally, it is anticipated that funding will be confirmed on a year on

\_

year basis for the delivery of the two Quietway cycle routes proposed in Bromley, which are outlined in TfL's Cycling Action Plan.

The Council has submitted a bid to TfL for SSRBV Liveable the Neighbourhood for £2.4m of the anticipated total £3.5m cost (£4.9m with 40% contingency) and for the Birkbeck Low Emission Neighbourhood for £285k of the total estimated value of £570k. The Council is intending to provide match funding for both of these successful schemes if using combination of LIP, S106 and Council resources in terms of both funding staff time.

The Council will continue to appraise the viability of other GLA funding streams such as the Good Growth fund where these can support the delivery of the LIP and Building Better Bromley objectives.

Through a combination of CIL funding and Section 106 (S106) the Council will seek contributions from developers to pursue local objectives and mitigate the impact of new development in a sustainable way. Due to the nature of the housing market, and a large number of units anticipated to be delivered on 'windfall' sites the sums available from developers via S106 agreements are uncertain. The Council is currently working towards its second stage of CIL consultation namely the Draft Charging Schedule. As part of

<sup>&</sup>lt;sup>15</sup> Requirement R15: Boroughs are required to identify all interventions that are intended to be wholly or partly funded using LIP funding in the borough's Programme of Investment. Boroughs should identify the proposed funding source for each of these interventions, ie how much is from LIP funding allocations and how much comes from other sources (for example, the council's own capital and revenue sources, Section 106/CIL contributions, or other sources of TfL/GLA funding, such as Growth Areas).

the evidence base to establish the funding gap requirement of developing a local CIL the Council is also updating the Infrastructure Delivery Plan from which a Reg. 123 list is devised and is the basis for charging and allocating CIL funding to projects once the CIL is adopted later in 2019. However it must be realised that Borough CIL is required to fund a number of local infrastructure requirements including

health and education as well as transport. In due course, the Council will investigate how the Neighbourhood element of a local CIL (15% of CIL contributions) could be used to contribute to support smaller local projects that provide benefits to communities where development is located.

TABLE 2 - Potential funding for LIP delivery										
Funding source	2019/20	2020/21	2021/22	Total						
Funding source	£k	£k	£k	£k						
TfL/GLA funding										
Local Transport Initiatives	£100k	£100k	£100k	£300k						
LIP Formula funding –Corridors & Supporting Measures	£2,076.1k	£2,076.1k	£2,076.1k	£6,228.3k						
Discretionary funding (See 3 Year Programme)	£1,033.8k	£2,931.8k	£2,786.6k	£6,752.3k						
Strategic funding	£180k	£105k	0	£285k						
GLA funding	0	0	0	0						
Sub-total	£3,389.9k	£5,212.9k	£4,962.5k	£13,565.6k						
Council funding										
Capital funding	0	0	0	0						
Revenue funding	£10k	£10k	£10k	£30k						
Parking revenue	£40k	£40k	£40k	£120k						
Sub-total	£50k	£50k	£50k	£150k						
Other sources of funding										

S106	189	50	?	239
CIL	?**	?**	?**	?**
Sub-total	189	50	0	239
Total	£3,628.9k	£5,312.9k	£5,012.7k	£13,954.6k

<sup>\*</sup> The Borough is currently working towards its second stage of CIL consultation namely the Draft Charging Schedule. As part of the evidence base to establish the funding gap requirement of developing a local CIL the Council is also updating the Infrastructure Delivery Plan from which a Reg 123 list is devised and is the basis for charging and allocating CIL funding to projects once the CIL is adopted later in 2019. The Borough is currently finalising its Infrastructure Delivery Plan which will be the basis for charging and allocating CIL funding

# **Long-Term interventions to 2041**<sup>16</sup>

In the medium, to long-term, the Council believes that a number of significant, but currently unfunded projects will be required to deliver the Council's mode share targets to 2041 and other aspirations. Many of these projects are outlined throughout the LIP and are listed in Table 3 below, with indicative costs, funding and uncommitted timescales.

These projects represent the larger interventions that will be essential to providing high-quality alternatives to car use. A number of these projects are major public transport investments, however, in many cases, they are not modally specific and, instead, the Council will take a flexible approach to understand the needs and develop proposals that deliver real benefits and offer good value for money. Many of these projects, for example, improvements to connectivity between Bromley town centre and Canary Wharf/ Docklands, are long-standing ambitions, which the Council believes need to be reconsidered in order to deliver the capacity on rail network serving the Borough to cater for

population growth and provide new connectivity to contribute to achieving the Council's 2041 mode share target.

Larger projects on the Borough's streets and TLRN are also included. These are projects that the Council believes will play a key role in delivering mode shift, for example, the strategic cycle network, but are outside the scope of the LIP formula funding. Continuing development and provision of funding for the strategic cycle network is vital in order to provide good quality cycle routes around Borough; these will be supported by neighbourhood routes and schemes.

<sup>&</sup>lt;sup>16</sup> Requirement R16: Boroughs are required to provide a list of potential schemes up until 2041, together with a short explanation of the reasons for their inclusion in the Delivery Plan.

TABLE 3 - Long-term interventions up to 2041				
Project	Approx. date	Indicative cost	Likely funding source	Comments
Streets inc. Walkin	ng, Cycling, Bu	us reliability and Ro	ad Safety	
Shortlands, Ravensbourne and Bromley Better Villages Liveable Neighbourhood	2019-2022	c. £5m	Liveable Neighbourhoods and Council match funding. Potential for a bid to RDG for funding for a station cycle hub. Also compliments TfL investment in the Lower Sydenham to Bromley Quietway.	A bid will be submitted to TfL for the 2018/19 round of Liveable Neighbourhoods funding. This project builds upon the Lower Sydenham to Bromley Quietway
Keston Mark junction improvements	2019-2022	£1m+	TfL TLRN funding, TfL Bus Priority Programme Borough LIP contribution, Developer s106 Planning obligations/CIL	This junction is highlighted as a bus reliability hot spot, therefore improving bus reliability is necessary to provide fast efficient links to Biggin Hill Valley and unlock development of Biggin Hill SOLDC in a sustainable way.
Infrastructure enhancements to improve bus reliability and support high quality bus services to the Biggin Hill SOLDC	2019-2022	c. £1m	TfL Bus Priority Programme	Identification of a package of improvements to improve bus journey time reliability to Biggin Hill alongside the development of new services to serve the SOLDC.
Local cycle	2019-2041	£12m	LIP and Developer s106 Planning	Ongoing delivery of routes identified as

network			obligations/CIL	Outcome 1 of this LIp
Strategic cycle network excluding A21 Corridor	2019-2041	£12m+	TfL Quietways or similar and Developer s106 Planning obligations/CIL	Ongoing delivery of routes identified as priorities in the Borough by TfL's strategic cycling analysis.
Segregated cycle route on the A21 Catford to Bromley Common SCA corridor	2020-2030	£20M+	TfL and Developer s106 Planning obligations/CIL	A segregated cycle route along the A21 from Bromley Common to Lewisham via Bromley Town centre, delivering one of the connectors identified in TfL's Strategic Cycling Analysis.
Cycle hub at Beckenham Junction Station	2019-2022	£120k	DfT & TOC /LIP/ Developer s106 Planning obligations/CIL	Supports Council's cycle to rail ambitions
Cycle hub at Crystal Palace Station	2019-2022	£120k	DfT & TOC /LIP/ Developer s106 Planning obligations/CIL	Supports Council's cycle to rail ambitions
Cycle hub at Shortlands Station	2019-2022	£120k	DfT & TOC /LIP/ Developer s106 Planning obligations/CIL	Supports Council's cycle to rail ambitions
Cycle hub at Bromley South Station	2019-2022	£120k	DfT & TOC /LIP/ Developer s106 Planning obligations/CIL	Supports Council's cycle to rail ambitions and associated with other town centre enhancements identified.
Realignment and signalisation of Oakley	2020-2030	£1m	TBC	Improve safety and bus reliability

Road/Bromley Common junction				
Bromley Town Centre junction enhancements	2020-2030	£3m	TfL and Developer s106 Planning obligations/CIL	Needed to improve bus reliability/ pedestrian and cycle access to the town centre to encourage mode shift and reduce KSI.
Junction improvements at A21/A232 Crofton Road and A21 Farnborough Common	2020-2030	£1m	TfL investment in TLRN and TfL Bus Priority Programme	A junction improvement scheme tio improve bus journey time reliability, supporting public transport PRUH hospital
Chislehurst Bus Reliability Scheme	2020-2030	TBC	TfL Bus Priority Programme	Improve the performance of buses through the Chislehurst Area and reduce negative traffic impacts on the area
Elmers End casualty reduction and regeneration scheme	2020-2030	£5m+	Liveable Neighbourhoods, Mayor's Air Quality funding, LIP	An area wide scheme to improve the public realm in Elmers End, to create a new public space and improving cycling and walking routes to the station and reducing collisions in line with Zero KSI aspirations.
Rail/ Light Rail capacity and station enhancements				
Provision of step free access at Petts Wood Station	2019-2024	£4m	Access For All (DfT)	Ensure NR deliver on previously promised but deferred accessibility improvements in CP6

+	1	1	T	1
Provision of step free access at St Mary Cray Station	2019-2024	£4m	Access For All (DfT)	Ensure NR deliver on previously promised but deferred accessibility improvements in CP6
Chislehurst or Elmstead Woods station accessibility enhancements	2019-2024	£4m	DfT Access for All	Accessibility improvements are required at either or both of these stations to improve accessibility on services to/from Charing Cross and Cannon Street which currently have limited step free access compared to other routes in the Borough e.g. the line to London Victoria
Penge West accessible entrance and 'out of station interchange' improvements with Penge East	2019-2024	£3m+	Access For All (DfT), Developer s106 Planning obligations/CIL	New step free access and entrances would provide step free access to all platforms of the station and by providing new entrances would improve access to the station from Penge High Street and improve out of station interchange with Penge East.
Passenger capacity enhancements including an additional entrance at Bromley South Station	2019-2027	£5m	DfT, Franchisee, Developer s106 Planning obligations/CIL	Identified in the Kent Route Study
Increased	2019-2027	?	New South Eastern	New rolling stock to

capacity on South Eastern services serving London Victoria, Charing Cross and Cannon Street			Franchisee	increase capacity as recommended in the Kent Route study is expected as part of the new Southeastern franchise although higher frequencies as part of metroisation are sought in the longer term
Additional capacity on Elmers End Tramlink branch	2019-2022	£9,000,000	TfL/ Developer s106 Planning obligations/CIL	
Additional capacity on Beckenham Junction Tramlink branch	2020-2030	?	TfL/ Developer s106 Planning obligations/CIL	Scope of interventions is yet to be determined
Passenger capacity enhancements and upgrades to Beckenham Junction station	2030-2041	£3m+	DfT, Developer s106 Planning obligations/CIL, Franchisee	Capacity issues identified in the Kent Route Study
Public transport c	onnectivity			
Improvements to connectivity between Bromley town centre and Canary Wharf/ Docklands	2022-2030	£250m+	DFT via Rail Network Enhancement Pipeline (RNEP), TfL, CIL, Bespoke LVC	A feasibility study needs to be undertaken to establish value for money deliverable options for improving connectivity on this corridor including DLR, London Overground or other suitable rail/light rail.
Beckenham to Bexley express	2022-2030	?	TfL	Identified in the MTS and requires further information from TfL

bus				to understand costs and delivery timeline
Higher frequency services from across LB Bromley to LB Lewisham strategic interchange	2022-2030	?	Developer s106 Planning obligations/CIL, Growth Fund	Work with LB Lewisham and TfL to appraise options for all types of transit to improve orbital connectivity. Potential for integration with proposals to improve services on the Bromley North branch.
South London Metro/ Metroisation to support improved orbital travel	2022-2041	Feasibility study needed to determine scope		Work with TfL to understand what projects could be delivered under 'metroisation' to improve orbital transport in outer London and how these support Council priorities from Outcome 5.
Development of BRT corridors to improve intraborough connectivity between key Borough destinations, stations and town centres	2022-2041	?	TfL, Developer s106 Planning obligations/CIL	The Council is keen to explore the potential for BRT to deliver new connectivity at a lower cost than Light Rail. This could support connectivity along new corridors in outer London, supporting Outcomes 8 and 9 of this LIP3.
Improvements to public transport on the Crystal Palace to Beckenham corridor e.g. Tram extension to Crystal Palace	2022-2041	£200m+ if tram	TfL, Developer s106 Planning obligations/CIL, Bespoke LVC	Feasibility study of proposals for a tram extension from Delta Junction to Crystal palace or metroisation of services from Beckenham Junction

				and West Croydon via Crystal Palace
Improved connectivity with North West Kent inc. proposed Bromley South to Ebbsfleet International service	2024-2041	?	DfT	Draft Kent Route study proposed a Bromley South to Ebbsfleet International service which would act to open up new employment opportunities, support the Council's economic regeneration and reduce car trips into London
Bakerloo Line southern extension phase 2	Beyond 2030	£1,000,000,000	?	The Council would need to understand how a further extension of the Bakerloo line beyond Lewisham could offer genuinely new connectivity against the priority connectivity corridors outlined in outcome 5 of the Council's LIP3

### Three-year indicative Programme of Investment<sup>17</sup>

The Three Year indicative Programme of Investment has been completed in the table 4 below.

### TABLE 4 - Three-year indicative programme of investment for the period 2019/20 to 2021/22

The table summarises, at a programme level, the Council's proposals for the use of TfL borough funding in the period 2019/20 - 2021/22.

London Borough of Bromley	Programme bu	udget	
TfL BOROUGH FUNDING 2019/20 TO 2021/22	Allocated 2019/20	Indicative 2020/21	Indicative 2021/22
Local transport initiatives	100,000	100,000	100,000
CORRIDOR, NEIGHBOURHOODS & SUPPORTING MEASURES	£2,076.1k	£2,076.1k	£2,076.1k
Network Reliability	55,000	55,000	55,000
Liveable Neighbourhoods Match Funding	45,000	465,000	435,000
Casualty and road danger reduction	324,000	406,000	291,000
Local Cycle infrastructure	252,100	242,100	362,100
Active corridors	443,000	-	-
Walking infrastructure development	245,000	203,000	203,000
Public Transport interchange and access	195,000	195,000	220,000

<sup>&</sup>lt;sup>17</sup> Requirement R17: Boroughs are required to produce a costed and funded high-level indicative Programme of Investment that covers, by year, the three-year period 2019/20 to 2021/22.

	1	,	
Parking controls and kerb space management	150,000	145,000	145,000
Scheme development	59,000	57,000	57,000
RS education and Behaviour Change initiatives	408,000	408,000	408,000
Sub-total	£2,176.1k	£2,176.1k	£2,176.1k
DISCRETIONARY FUNDING	£1,033.8k	£2,931.8k	£2,786.6k
Liveable Neighbourhoods N.B. this funding is based on the bid submitted to TfL in November 2018 and is subject to TfL approving the bid	148,875	458,875	1,786,625
Principal road renewal	0	1,000,000	1,000,000
Bridge strengthening	885,000	1,473,000	TBC
Traffic signal modernisation	TBC	TBC	TBC
Sub-total	£3,209.9k	£5,107.9k	£4,962.7k
STRATEGIC FUNDING	£180k	£105k	£0k
Bus Priority proposals being developed in discussion with TfL based on analysis in Outcome 7 and TfL analysis	TBC	TBC	TBC
Borough cycling programme awaiting confirmation of funding to be allocated to complete the two routes proposed for Bromley as reiterated in TfL's Cycling Action Plan	TBC	TBC	TBC
Mayor's Air Quality Fund- Bromley is participating in the Pan London Idling Action Project which funding has been bid for jointly so cannot be listed at a Borough level here.	N/A	N/A	N/A

Emission Neighbourhood bid submitted to TfL in January 2019 and is subject to TfL approving the bid			
Sub-total	£3,389.9k	£5,212.9k	£4,962.5k
All TfL borough funding	£3,389.9k	£5,212.9k	£4,962.5k
Programme	2019/20	2020/21	2021/22

# Supporting commentary for the three-year programme<sup>18</sup>

The Council is expecting an allocation of £2.076.1K per year from LIP Corridors Neighbourhoods & Supporting Measures and £100k Local Transport Initiatives for the three year lifetime of the LIP3 to implement the projects proposed within it. This funding allocation is confirmed by TfL on an annual basis. At a high level, the three-year programme indicates where the Council intends to allocate these resources. The programme is split into ten sub-programmes, outlined below

which relate to particular improvement the Council will make.

For larger schemes, the Council will aim take co-development а approach working with kev stakeholders and communities to identify issues that affect them. By doing so it is hoped this will give them the opportunity to share their local knowledge and expertise and ensure that schemes are solving real local issues that are barriers to outcomes of the LIP. This approach will see earlier engagement as part of larger schemes prior to design work formal and consultation stakeholders, to keep them informed of progress at key points. It is intended that by taking such an approach communities will understand the reasons for the scheme and the benefits for them and their area.

#### **Network reliability**

Network reliability focuses on improving the reliability of bus routes, contributing to an improved public transport experience. The Council will develop schemes to put forward for funding from TfL's Bus Priority

<sup>18</sup> Requirement R18: Boroughs are required to provide supporting commentary on: a. How the three-year Programme of Investment has been derived, including how potential interventions have been identified and prioritised, and practical considerations relating to timescales, capacity and consultation b. The role of revenue-based investment, policy decisions, and third-party actions (including commitments outlined in TfL's Business Plan and investment programme) in delivering the borough's LIP objectives c. How the delivery of the Mayor's priorities will be supported at a local level.

Programme from the list of reliability hot spots set out in Outcome 7 and other issues that emerge. The Council is also lobbying TfL to include improvements to reduce congestion and unlock opportunities for new bus services at the Keston Mark

In addition the development of these large projects, an allocation has been made for minor bus reliability improvements. These are intended to be small scale projects to address localised bus reliability issues brought forward in-year by operators, these may include small changes to waiting and loading restrictions, changes to corner radii to improve the safety and ease of buses turning and other measures brought to the attention of the Council for example via the Bus route test process.

## Liveable Neighbourhood Match Funding

This is the LIP element of the Council's match funding contribution towards the Neighbourhood called Shortlands Ravensbourne and Bromley Better Villages. The Council has submitted an ambitious bid to TfL for this project that will see conditions for active travel improved in Shortlands, place making within the village centre and facilitate realignment of the Lower Sydenham to Bromley Quietway onto a more optimal alignment than currently proposed.

#### Casualty and road danger reduction is a programme to work towards the Council's KSI targets and reduce fears of road danger created that negatively

impact on the choice to travel actively. Through the cluster sites allocation, the Council will identify cluster sites of casualties where there is a treatable pattern of collisions and seek to implement infrastructure measures to reduce collisions. This includes skidding accident sites where there are a considerable volume of collisions caused by skidding and make improvements to the surface and drainage.

To address concerns about speed and road danger an allocation has been made for speed management and road danger reduction schemes that will implement localised measures to address community concerns about speeding.

Local Neighbourhood schemes are a new initiative for the Council and will seek to implement a number of improvements to neighbourhoods to address road danger concerns and improve conditions for active travel. They are likely to be in areas where concerns about road danger have been expressed and there is a willingness to change mode to active travel, supported by data e.g. from TfL's City Planner tool. Over the course of LIP3, it is anticipated that 3-4 of these schemes will be developed.

At present, it is intended to develop the first of these schemes in 2019/20 in Hayes Village as a pilot of the initiative. Furthermore, Local the Neighbourhood schemes allocation will also be used to match fund the Birkbeck village Low **Emission** Neighbourhood, given major the

contribution this will make to improved walking routes to school and delivery of a Healthy Corridor through the village. The majority of this match funding will come from the 2020/21 LIP allocation. If this bid is unsuccessful some of the match funding allocation may be used for a light version of the Low Emission Neighbourhood as a Local Neighbourhood scheme in Birkbeck Village in 2020/21.

Finally carriageway marking reviews will review locations where carriageway markings could be reduced in order to create uncertainty and reduce speeds.

#### Local cycle infrastructure

The Local cycle infrastructure provides funding for programme infrastructure that can unlock the potential for cycling at a local level as identified in outcome 1 of this LIP. Whilst strategic cycle routes are funded by TfL separately from the LIP formula funding, the local infrastructure programme will be used to develop the Bromley Town Centre to Grove Park and Orpington to Green Street Green local cycle routes proposed in Outcome 1. It is also intended to deliver smaller-scale cycling infrastructure such contraflows that will address localised barriers to cycling and may not form part of a route. The Council will also continue to the delivery of Bikehangers public and cycle parking destinations throughout the Borough.

#### **Active corridors**

Active corridors is a programme to complete the delivery of two major corridor improvement schemes begun during 2018/19, on Crofton Road, Orpington and Beckenham Road, Clock House. These major corridor schemes will deliver benefits for walking, segregated cycle facilities, upgraded and accessible bus stops, urban greening and improved access to rail.

#### Walking infrastructure development

The walking infrastructure development will deliver improvements for pedestrians such as new crossings, improved paths and other localised improvements to make walking a safer and more attractive option for travel.

It is intended to work with schools to deliver interventions that create attractive and safe walking routes to school, reducing traffic and parking issues associated with the school run by delivering infrastructure including School Streets that make active travel to school an attractive option.

Reviews of sections of the Walk London network in the Bromley will be undertaken, to inform the planning and development of improvements for these important leisure and commuter walking routes.

### Public transport interchange and access

This programme focuses on improving the interchange between modes, for example, bus and rail, walking and rail and cycle to rail. These improvements delivering cycle hubs include stations in the Borough where there is need identified including compliment the delivery of cycle routes. Stations for hubs currently under consideration include House. Beckenham Junction and Clock House. It is anticipated that the hub at Kent House will be the first to be delivered in 2019/20 to compliment the delivery of the Greenwich to Kent House Quietway.

To compliment the delivery of Access for All projects at stations by Network Rail, it is intended to deliver access improvements on routes to stations to maximise the benefit of the enhanced accessibility within the station. An allocation has also been made to deliver enhanced bus stops which will be prioritised using the approach set out in Outcome 6 working with bus operators.

The programme also makes an allocation for the development of access improvements to Elmers End station. which is intended to complement TfL's investment in the Elmers End tram branch, by improving walking and cycling routes to the station/tram stop. It is also intended that this funding may support Sustrans proposed NCN upgrade demonstrator project that is seeking to upgrade the NCN between Kent House and Elmers End as part of a wider review of the NCN to improve its quality. Work is at an early stage; however, there is the possibility that the review may unlock some central Government funding.

### Parking controls and kerb space management

This is a programme to deliver schemes that effectively manage parking in the Borough. It is intended to deliver strategic parking projects such as Pay & Display controls and CPZs around stations and town centres in line with the approach set out in Outcome 3 of this LIP.

Individual Parking Assessments (IPAs) are an assessment of an issue raised by residents or councillors regarding unsafe or inconsiderate parking. The assessment will determine if the issue raised requires remedial action. If action is required IPAs may lead to the development of small scale reactive schemes such as corner protections at junctions, in other cases they may develop into more strategic schemes to control parking.

An allocation has also been made to develop the car club network and fund the development of EV charge infrastructure, not otherwise funded by external bodies.

#### Scheme development and review

This is a small programme to allow the Council to develop larger projects for future years and assess the impact of projects it has undertaken to inform future schemes. An allocation has also been made for the development of non-infrastructure projects such as working with Business Improvement Districts and costs associated with the delivery of new shared transport services.

### Road Safety education and behaviour change initiatives

These 'soft' are а package of changing measures aimed at rather behaviour than new infrastructure. They are important in encouraging mode shift and safer road supporting behaviour. infrastructure the Council is delivering to improve conditions for walking and cycling and reduce casualties. This includes Bikeability cycle training and road safety education in schools.

Behaviour change measures such as these have an important role supporting and promoting new cycling and walking infrastructure, which is anticipated to accelerate during the course of the LIP3 with the introduction of Quietways and local cycle routes. Therefore, this allocation will also allow for the delivery of behaviour change launch packages and mode shift marketing for major new active travel infrastructure.

Risks to the delivery of the three-year programme<sup>19</sup>

Table 5 shows the principal risks associated with delivery of the LIP together with possible mitigation actions for the three-year programme. The risk register summarises the

strategic risks identified that could impact on the three-year programme of schemes/initiatives.

<sup>&</sup>lt;sup>19</sup> Requirement R19: Boroughs are required to include a concise section on risk assessment and mitigation in preparing and considering options for their Delivery Plan.

TABLE 5 - LIP Risk Assessment for three-year programme 2019/20-2021/22					
Risk	Like	Likelihood		Potential mitigation measures	Impact if not mitigated
	Н	M	L		
Financial					
TfL business plan reduces LBB LIP formula funding		<b>✓</b>		Programme needs to be designed to priorities core investments so that it can be revised whilst still delivering local priorities.	Programme will exceed the allocation, impacting on efficient delivery
The Council"s Liveable Neighbourhood bid will not receive funding		1		Identify elements of the bid that can be delivered from LIP funding	May leave funding under spent if alternatives are not considered
Increases in programme or individual project costs.	✓			Use effective project management techniques to keep effective control of project costs. Where costs are unavoidable, reduce project scope or reprioritise funding from other projects or programmes	Project or programme may not fully meet objectives. Some aspects of LIP programmes may well not proceed if reprioritisation is necessary.
Statutory / Legal					
Council is required to "implement" its LIP under s151 of the GLA Act without		<b>✓</b>		Explore possibility for legal challenge, if possible jointly with other affected bodies.	Unknown, as this provision has never been challenged. In the worst case there could be a severe impact on other Council

sufficient external funding support.				services and reduced maintenance of highway infrastructure. Reduced maintenance might reduce the attractiveness of active transport options.
Third Party				
Partners or stakeholders do not implement projects for which they hold the lead responsibility.		✓	Engage in lobbying activity, jointly with other local authorities and others. Consider reprioritisation of Council' funding to support lower cost projects.	LIP and Mayoral objectives may not be achieved, with potential adverse impact on economic vitality, road congestion, public transport overcrowding etc.
Public / Political				
Political opposition to projects mean that they do not gain necessary approvals.		✓	Ensure adequate engagement at the earliest possible stage. Consider scheme redesign to overcome objections.	Scheme may not proceed. Impact will depend on original objectives of scheme.
Public opposition to projects at public consultation stage, particularly due to perceived investment in the 'wrong' travel mode infrastructure.	✓		Ensure adequate engagement at the earliest possible stage to understand local priorities and concerns. Consider scheme redesign to overcome objections. Work with all groups to address issues relating to behaviour/judgement of different modes of transport.	Scheme may not proceed. Impact will depend on original objectives of scheme.
Political opposition will impact upon the quality of infrastructure delivered.		<b>√</b>	Ensure adequate engagement at the earliest possible stage to understand political concerns and explain options available to develop high quality infrastructure.	Infrastructure delivered could be to a poor standard that reduces its effectiveness and means that it is poorly utilised or creates further issues.

Programme & Delivery				
Reduction in staff resources to plan and deliver the LIP programme	✓		Possibly use agency staff or consultants for individual projects.	Delivery period for the LIP programme may be extended, or projects may not proceed
Projects and programmes do not deliver expected outputs		<b>✓</b>	Scheme benefits need to be reviewed and confirmed at each stage of project or programme. Consider scheme or programme modifications if there is "early warning" of failure to deliver outputs.	LIP or Mayoral objectives may not be achieved.
Delays to individual projects or programmes for reasons other than those listed separately above.	✓		Reprogramme expenditure to bring forward other LIP projects to fill the "gap".	Depending on length of delay, programmes may still be achieved within the LIP period. Otherwise LIP delivery period will be extended.

# Annual programme of schemes and initiatives<sup>20</sup>

The annual programme of schemes for 2019/20 has been scrutinised by the committee and approved by the Portfolio Holder. Council officers have completed the necessary Proforma A and submitted to TfL via the Borough Portal. The programme of schemes will be updated annually, in line with the proposals of the LIP.

## Supporting commentary for the annual programme<sup>21</sup>

The annual programme of investment for 2019/20 has been derived through consideration of the approach to the MTS outcomes set out in this LIP3. The programme of investment is designed to deliver benefit to buses,

walking, cycling, road safety and interchange between public transport modes e.g. bus and rail, delivering the objectives of the MTS and this LIP. It has ten programme headings intended to contribute to Objectives 1-7 of the LIP.

The programme has been developed by assessing how the direction set out in the LIP can be translated into projects that will deliver against the outcomes of the MTS and contribute to local objectives. Funding has been prioritised by reviewing future challenges, LIP priorities and the cost previous schemes. Α description of the schemes and initiatives to be delivered in 2019/20 is provided below. Risks are identified in Table 6.

#### **Network Reliability**

Small scale schemes to reduce bus reliability hotspots and operational issues for buses will be identified in the year, working with bus operators, local stakeholders and TfL. These may include changes to/introduction waiting and loading restrictions to bus reliability improve and implementation of changes to the road layout brought to the Council's attention as part of the Bus route test process.

Bids for future schemes to be funded by the Bus Priority Programme will also be developed, addressing the reliability hotspots and bus lane timing review issues identified in Outcome 7.

<sup>&</sup>lt;sup>20</sup> Requirement R20: Boroughs are required to provide a detailed and costed programme of schemes and initiatives for the first year of the plan, with the programme to be updated in subsequent years. Boroughs should submit their Programme of Investment using Proforma A (as shown at Part three – Appendix F). Proformas will need to be uploaded to the Borough Portal.

<sup>&</sup>lt;sup>21</sup> Requirement R21: Boroughs are required to provide supporting commentary on: a. How the annual Programme of Investment has been derived, including how potential interventions have been identified and prioritised, and practical considerations relating to timescales, capacity and consultation b. The role of revenue-based investment, policy decisions, and third-party actions (including commitments outlined in TfL's Business Plan and investment programme) in delivering the borough's LIP objectives c. How the delivery of the Mayor's priorities will be supported at a local level

### Liveable Neighbourhood Match Funding

This is the LIP element of the Council's match funding contribution towards the Neighbourhood Liveable scheme called Shortlands Ravensbourne and Bromley Better Villages. The Council has submitted an ambitious bid to TfL for this project that will see conditions for active travel improved in Shortlands, place making within the village centre and facilitate realignment of the Lower Sydenham to Bromley Quietway onto a more optimal alignment than currently proposed.

### Casualty and Road danger reduction

In 2019/20 the Council will work to identify cluster sites in order to reduce causalities on the Borough's roads. The way these are prioritised has been set out in Outcome 2 of this LIP, including a simple cost-benefit analysis using the first year rate of return calculation. Skidding accident sites will also be identified and treated.

LIP As the first funded Local Neighbourhood scheme, proposals for improvements to pedestrian facilities including routes to school and road danger reduction will be delivered in Hayes Village, a response to local following initial concerns and engagement with key stakeholders in 2018/19.

If the bid to the MAQF for the Birkbeck Low Emission Neighbourhood is successful the Council will make the first of its match funding allocations to the project, however if it is unsuccessful this funding will be used for further development work of Local neighbourhood schemes across the Borough, with a view to potential implementation of a light version of the Birkbeck scheme in 2020/21.

At a more localised level, the Council will work to deliver speed reduction that directly address measures community concerns about road danger whilst still representing good value for resources. An allocation has also been made to begin the process of area-wide reviews of carriageway markings with a view to their safe reduction in order to reduce clutter and act as a low-cost speed management measure, the impact of this will be kept under review to inform future investment in this measure.

#### **Local Cycle infrastructure**

In 2019/20 proposals will be developed for the Bromley Town Centre to Grove Park Cycle route with delivery of the first phase of interventions completed in 2019/20, this will compliment TfL's delivery of the improved Tweedy Road (A21)/ Sherman Road junction.

An allocation is also made to continue the introduction of Bikehangers and cycle parking at key destinations. The locations for these will be based on demand from residents and usage of the existing network of Bikehangers.

Other small interventions such as cycle-contraflows or allowing cycles to

filter through streets that have been stopped up but do not currently allow cycle permeability will also developed, with the area around Crystal Palace Park a priority for intervention in 2019/20. Local schemes such as these and cycle parking are key to addressing barriers to cycling for short local trips and providing access to the developing strategic and local cycle networks proposed in Outcome 1.

#### **Active Corridors**

A key investment in 2019/20 is the completion of the Crofton Road segregated cycle corridor which began in 2018/19 although due to the size and cost of the scheme is being delivered over two years. This scheme will deliver 1.3km (c. 1 mile) of segregated off carriageway cycle tracks and will act as a cycle to rail route to Orpington station along with pedestrian improvements such as new zebra crossing and improved bus stops. This cycle to rail cycle route will be complemented by the Orpington station forecourt and cycle hub scheme that the Council Southeastern Railways are currently delivering. This route forms part of the Orpington Station to Locksbottom connector identified in TfL's SCA and supported in Outcome 1 of this LIP.

The Council will also complete work on the Beckenham Road corridor scheme between Clock House station and the Beckenham Road tram stop. This will improve conditions for walking and cycling between Kent House Station, Beckenham Road Tram Stop and Clock House Station. In doing so the area will be made a more attractive place to walk and spend time, improve interchange between modes including buses and upgrade the cycle facilities already provided as part of the NCN to link the Beckenham Road Corridor and surrounding residential streets to the Greenwich to Kent House Quietway. The project will also seek to address the cluster sites on the corridor.

#### Walking infrastructure development

In 2019/20 it is planned to investigate the demand and feasibility of new pedestrian crossings throughout the Borough with a view to delivering new and upgraded facilities. Locations to be considered include Crystal Palace Park Road, A222 in the vicinity of Chislehurst Common, Manor Road/ Bromley Road and Southend Road, Beckenham as part of a broader scheme to address cluster sites on this corridor. Other locations where severance is identified in will year will also be considered for new crossing facilities. Investment will be prioritised in areas of the highest potential to switch mode to walking and where there is strong local support for new walking infrastructure.

Improving conditions for active travel to school is a key area of investment for the Council's Local Transport Initiatives funding. This will be achieved through the deliverv of Routes Healthy to schools by delivering infrastructure enhancements that STARS Gold Accredited schools

have identified important in their travel plans as important for encouraging more pupils to walk or scoot to school. A school street may also be delivered on a trial basis as part of this. It is also intended to invest in technology to improve enforcement of School Keep Clear Markings, as part of the Healthy Routes to Schools programme, given the important contribution, these make to road safety.

During 2019/20 an audit of a section of both the Green Chain Walk and London Loop will be undertaken with a view to making small scale improvements to crossings and surfacing to enhance the utility and accessibility of this part of the Walk London network in the Borough.

### Public Transport Interchange and Access

In order to enhance the benefits of the Greenwich to Kent House Quietway, to be delivered by 2019/20, it is proposed to deliver a new secure cycle parking hub at Kent House station. This will be delivered with the new South Eastern rail franchisee and supports the Council's cycle to rail ambitions. An allocation has also been made to deliver improvements to accessibility, safety and the waiting environment at bus stops in accordance with the approach and target set out in Outcome 6.

### Parking Controls and Kerb space management

In 2019/20 it is proposed to continue to address local parking issues. An allocation has also been made to continue to review the effectiveness of CPZs in the Borough with a view to implementing changes where necessary in 2019/20. This will include a review of the Bromley town centre C Zone to assess and if appropriate reduce intra-zonal commuting and rail heading with a view to increasing active travel to stations and reducing traffic in the town centre.

It is intended to continue undertaking Individual Parking Assessments (IPAs) in 2019/20 to assess reports of unsafe or inconsiderate parking. If action is required IPAs may lead development of small scale reactive schemes such as corner protections at junctions, in other cases they may develop into more strategic schemes to control parking. The allocation **IPAs** will fund made for the assessments and implementation of small scale schemes. Where larger more strategic controls are required as an outcome of the assessment these are likely to be developed for implementation as part the allocation for CPZs or delivered in 2020/21.

A small allocation has been made to investigate how the car club network can be most effectively developed to deliver Outcome 3 of this LIP and to deliver residential EV charging infrastructure.

#### Scheme development

In 2019/20 this allocation will be used and for initial survevs feasibility/concept design work of larger schemes to be delivered in 2020/21 2021/22. Α and small allocation has also been made to non-infrastructure develop the interventions proposed in the LIP, for example, the work with BIDs and the bike micro-consolidation cargo scheme.

## Road Safety education and behaviour change initiatives

In 2019/20, the Council will continue to deliver targeted cycle training to areas where there is likely to be the most mode shift. This allocation will also allow the Cycle training team to deliver launch packages for new infrastructure to encourage use and promote safe cycling. This programme will also continue to deliver the Council's award road safety education in schools to promote safer road user behaviour from an early age alongside an increasing focus on mode shift. Finally, the School Travel Planning advisors will continue to work with schools to promote travel to school by non-car modes through the STARS programme and work with other teams within the council to reduce the impact of the school, expansion programme on travel.

# Risk assessment for the annual programme<sup>22</sup>

Table 6 below shows the principal risks associated with delivery of the LIP together with possible mitigation actions for the annual programme. The risk register summarises the strategic risks identified that could impact on the annual programme of schemes/initiatives. For individual projects within the programme, risks and mitigations will be identified to support effective delivery of the LIP programme to achieve the MTS outcomes.

of works and identify any mitigation measures for these high-risk projects.

<sup>&</sup>lt;sup>22</sup> Requirement R22: Boroughs are required to identify any projects that have significant potential of risk within the planned programme

TABLE 6 - LIP Risk Assessment for annual programme - 2019/20					
Risk	Like	Likelihood		Potential mitigation measures	Impact if not mitigated
	н	М	L		
Financial					
TfL business plan reduces LBB LIP formula funding		<b>✓</b>		Programme needs to be designed to priorities core investments so that it can be revised whilst still delivering local priorities.	Programme will exceed the allocation, impacting on efficient delivery
The Council's Liveable Neighbourhood bid will not receive funding	<b>✓</b>			Identify elements of the bid that can be delivered from LIP funding	May leave funding under spent if alternatives are not considered
Increases in programme or individual project costs.	<b>✓</b>			Use effective project management techniques to keep effective control of project costs. Where costs are unavoidable, reduce project scope or reprioritise funding from other projects or programmes	Project or programme may not fully meet objectives. Some aspects of LIP programmes may well not proceed if reprioritisation is necessary.
Statutory / Legal					

Council is required to "implement" its LIP under s151 of the GLA Act without sufficient external funding support.		✓	Explore possibility for legal challenge, if possible jointly with other affected bodies.	Unknown, as this provision has never been challenged. In the worst case there could be a severe impact on other Council services and reduced maintenance of highway infrastructure. Reduced maintenance might reduce the attractiveness of active transport options.
Third Party				
Partners or stakeholders do not implement projects for which they hold the lead responsibility.		✓	Engage in lobbying activity, jointly with other local authorities and others. Consider reprioritisation of Council funding to support lower cost projects.	LIP and Mayoral objectives may not be achieved, with potential adverse impact on economic vitality, road congestion, public transport overcrowding etc.
Public / Political				
Political opposition to projects mean that they do not gain necessary approvals.		✓	Ensure adequate engagement at the earliest possible stage. Consider scheme redesign to overcome objections.	Scheme may not proceed. Impact will depend on original objectives of scheme.
Public opposition to projects at public consultation stage, particularly due to perceived investment in the 'wrong' travel mode infrastructure.	✓		Ensure adequate engagement at the earliest possible stage to understand local priorities and concerns. Consider scheme redesign to overcome objections. Work with all groups to address issues relating to behaviour/judgement of different modes of transport.	Scheme may not proceed. Impact will depend on original objectives of scheme.
Political opposition will impact upon the		<b>✓</b>	Ensure adequate engagement at the earliest possible stage to understand political concerns and explain options available to	Infrastructure delivered could be to a poor standard that reduces its effectiveness

quality of infrastructure delivered.			develop high quality infrastructure.	and means that it is poorly utilised or creates further issues.
Programme & Delivery				
Reduction in staff resources to plan and deliver the LIP programme	✓		Possibly use agency staff or consultants for individual projects.	Delivery period for the LIP programme may be extended, or projects may not proceed
Projects and programmes do not deliver expected outputs		✓	Scheme benefits need to be reviewed and confirmed at each stage of project or programme. Consider scheme or programme modifications if there is "early warning" of failure to deliver outputs.	LIP or Mayoral objectives may not be achieved.
Delays to individual projects or programmes for reasons other than those listed separately above.	✓		Reprogramme expenditure to bring forward other LIP projects to fill the "gap".	Depending on length of delay, programmes may still be achieved within the LIP period. Otherwise LIP delivery period will be extended.

### Monitoring the delivery of the outcomes of the Mayor's Transport Strategy

# Overarching mode-share aim and outcome Indicators<sup>23</sup>

The overarching mode-share aim and outcome Indicators for the Borough are set out in table 8. There are two targets for each indicator, one for the lifetime of the LIP to 2021 and a longer-term target for 2041 which covers the panning horizon of the MTS.

#### **Delivery indicators** 24

The Council will monitor and record the delivery indicators and report to TfL once a year in June using Proforma C.

#### Local targets<sup>25</sup>

In addition to the Borough outcome indicator targets, the Council is working towards a number of local targets and objectives that are set out in table 7. Measurable targets are referred to in the table below as LTs and more general objectives are referred to as LOs. More generalised outcomes relating to Outcomes 8 and 9 are not included in table 7.

163

<sup>&</sup>lt;sup>23</sup> Requirement R23: Boroughs are required to set targets against the overarching mode share aim and the nine outcomes using their respective outcome indicators.

<sup>&</sup>lt;sup>24</sup> Requirement R24: Boroughs are required to collect this information and submit it to TfL using Proforma C on at least an annual basis.

<sup>&</sup>lt;sup>25</sup> See LIP Guidance p.62, paragraph 3.33.

TABLE 7	– Local Boroug	h targe	ts and objectives		
Number	MTS Outcome	Туре	Description	Metric/Assessment	Target year
L3LT 1.1	1	LT	2% of daily trips originating in the borough made by bicycle	TfL mode share data	2021/22
L3LT 1.2	1	LT	30% Daily trips originating in the borough made by foot	TfL mode share data	2021/22
L3LT 1.3	1	LT	Complete delivery of the Lower Sydenham to Bromley and Greenwich to Kent House Quietways	Completed routes	2021/22
L3LT 1.4	1	LT	Deliver at least one local cycle route by 2021	Completed route	2021/22
L3LT 1.5	1	LT	Introduced LCDS compliant cycle parking at all locations identified in the Local Plan Town Centre and Shopping Hierarchy	Cycle Parking Audit	2021/22
L3LO 1.1	1	LO	Successfully bid for Liveable Neighbourhoods funding for Shortlands for 2019/20	Award of Gate 2 funding	March 2019
	me 2 Local Boroug ng for all severities i		are indicative and may	be adjusted when furth	her back cast casualty
L3LT 2.1	2	LT	Reduce KSIs amongst vulnerable road user groups by 65% compared with the 2005-2009 baseline	Police collision data from STATS 19	2022
L3LT 2.2	2	LT	Reduce all collisions (Slight and KSI) by	Police collision data from STATS 19	2022

			10% from the 2005-	<u> </u>	<u> </u>
			10% from the 2005-		
L3LT 2.3	2	LT	Reduce all collisions (Slight and KSI) by 50% from the 2010- 14 baseline	Police collision data from STATS 19	2041
	_				
L3LT 3.1	3	LT	50% of travel to school trips to be by active modes and 20% by Public Transport	Hands up surveys	2021/22
L3LT 3.2	3	LT	the Council will aim to have increased the coverage of the car club network, compared to the 14 vehicles as of 2018	Number of car club bays on Borough highway and in car parks	2021/22
L3LT 3.3	3	LT	Average vehicle delay (mins/km) for Principal Roads	TfL data on Average vehicle delay (mins/km)	Ongoing
			below 0.7	,	
L3LO 4.1	4	LO		Approved intervention	March 2020
L3LO 4.1	4	LO	Develop an anti-idling education		March 2020 March 2022
			Develop an anti- idling education programme  Delivered a fast or rapid charge point provision for taxis in or near all major town centres or at/near all major stations in the	intervention  Installed charge	
L3LT 4.1	4	LT	Develop an anti- idling education programme  Delivered a fast or rapid charge point provision for taxis in or near all major town centres or at/near all major stations in the Borough  No diesels car club vehicles operating	Installed charge points v. taxi Ranks  Monitoring vehicles	March 2022

			of 50 new street trees each year as part of LIP, strategic cycle network and Liveable Neighbourhood projects	built	2021/22
L3LO 5.1	5	LO	Contribute to the delivery of studies that provide costed options for delivering the connectivity objectives.	Updates on new connectivity to PDS	2021/22
L3LO 5.2	5	LO	Reduced Journey time between Bromley town centre and Canary Wharf	N/A	2041
L3LO 5.3	5	LO	Higher frequency rail service on Southeastern Metro services to Lewisham	N/A	2041
L3LO 5.4	5	LO	Reduced Journey times between other Boroughs and Bromley to support regeneration and economic growth	N/A	2041
L3LT 5.1	5	LT	25% of the Borough's stations served by a new or upgraded cycle infrastructure (e.g. routes, crossings and area based schemes)	Report to PDS on benefits of cycle schemes	2021/22
L3LT 5.2	5	LT	Cycle parking upgrades at 25% of Borough stations	Report to PDS on benefits of cycle schemes	2021/22

L3LT 5.3	5	LT	Deliver at least 1 secure cycle hub	Scheme delivery	2021/22
L3LT6.1	6	LT	95% of urban bus stops are accessible	BSA assessment	2025
L3LT 6.2	6	LT	100% of Bus stops at station interchanges are fully accessible	BSA assessment	2021/22
L3LT 6.3	6	LT	Petts Wood and St Mary Cray Access for All schemes delivered	Scheme delivery	2024 (end of CP6)
L3LT 6.4	6	LT	Secure funding from the DfT for further Access for All (or similar) at Chislehurst or Elmstead Woods and Penge West	DfT funding announcements	March 2019
L3LT 7.1	7	LT	Maintain Excess Wait Time (EWT) annually at less than or equal to 1.0 minutes	TfL bus performance data	Ongoing

**TABLE 8 - Borough outcome indicator targets** 

Objective	Metric	Borough target	Target year	Additional commentary			
	Overarching mode share aim – changing the transport mix						
Londoners' trips to be on foot, by cycle or by public transport	Active, efficient and sustainable (walking, cycling and public transport) mode share (by borough resident) based on average daily trips. Base period 2013/14 - 2015/16.	47% 60%	2021	This will be dependent on TfL and other partner investment in the Borough, notably in new public transport connectivity, to fill connectivity gaps and make public transport an attractive alternative to the car.			
Healthy Streets and healthy people							
Outcome 1: London's streets will be healthy and more Londoners will travel actively							
Londoners to do at least the 20 minutes of active travel they need to stay healthy each day	Proportion of London residents doing at least 2x10 minutes of active travel a day (or a single block of 20 minutes or	38% 70%	2021 2041				

Objective	Metric	Borough target	Target year	Additional commentary	
	more).				
Londoners have access to a safe and pleasant cycle network	Proportion of Londoners living within 400m of the London-wide strategic cycle network.	5% 41%	2021 2041	This is dependent on TfL funding the delivery of the Strategic cycle connectors identified in the SCA, connectors in Bromley were identified as medium priority.	
Outcome 2: London's streets will be safe and secure					
Deaths and serious injuries from all road collisions to be eliminated from our streets	Deaths and serious injuries (KSIs) from road collisions base year 2010/14 (for 2022 target).	79 41 0	2022 2030 2041		

Objective	Metric	Borough target	Target year	Additional commentary	
Reduce the volume of traffic in London.	Vehicle kilometres (millions) in given year. Base year 2015. Reduce overall traffic levels by 10-15 per cent.	1,217 1,156	2021 2041		
Reduce car ownership in London.	Total cars owned and car ownership per household, borough residents. Quarter of a million fewer cars owned in London. Base period 2013/14 - 2015/16.	152,900 159,200	2021 2041		
Outcome 4: London's streets will be clean and green					
Reduced CO <sub>2</sub> emissions.	CO <sub>2</sub> emissions (in tonnes) from road transport within the borough. Base year 2015/16.	230,200 67,200	2021 2041		

Objective	Metric	Borough target	Target year	Additional commentary		
Reduced NO <sub>x</sub> emissions.	NO <sub>X</sub> emissions (in tonnes) from road transport within the borough. Base year 2013.	380 50	2021 2041			
Reduced particulate emissions.	PM <sub>10</sub> and PM <sub>2.5</sub> emissions (in tonnes) from road transport within borough. Base year 2013.	83 PM <sub>10</sub> 40 PM <sub>2.5</sub> 51 PM <sub>10</sub> 25 PM <sub>2.5</sub>	2021 2021 2041 2041			
A good public transport experience						
Outcome 5: The public transport network will meet the needs of a growing London						
More trips by public transport - 14-15 million trips made by public transport every day by 2041.	Trips per day by borough of residence. Reported as 3yr moving average. Base year 2013/14-2015/16'	178,000 249,000	2021 2041			

Objective	Metric	Borough target	Target year	Additional commentary			
Outcome 6: Public transp	Outcome 6: Public transport will be safe, affordable and accessible to all						
Everyone will be able to travel spontaneously and independently.	Reduce the difference between total public transport network journey time and total step-free public transport network	Time difference 5 minutes	2041	Trajectory 2041 Time difference (minutes) between using full network with average journey time using step-free network			
Outcome 7: Journeys by public transport will be pleasant, fast and reliable							
Bus journeys will be quick and reliable, an attractive alternative to the car	Annualised average bus speeds, base year 2015/16	13.1 14.5	2021 2041				