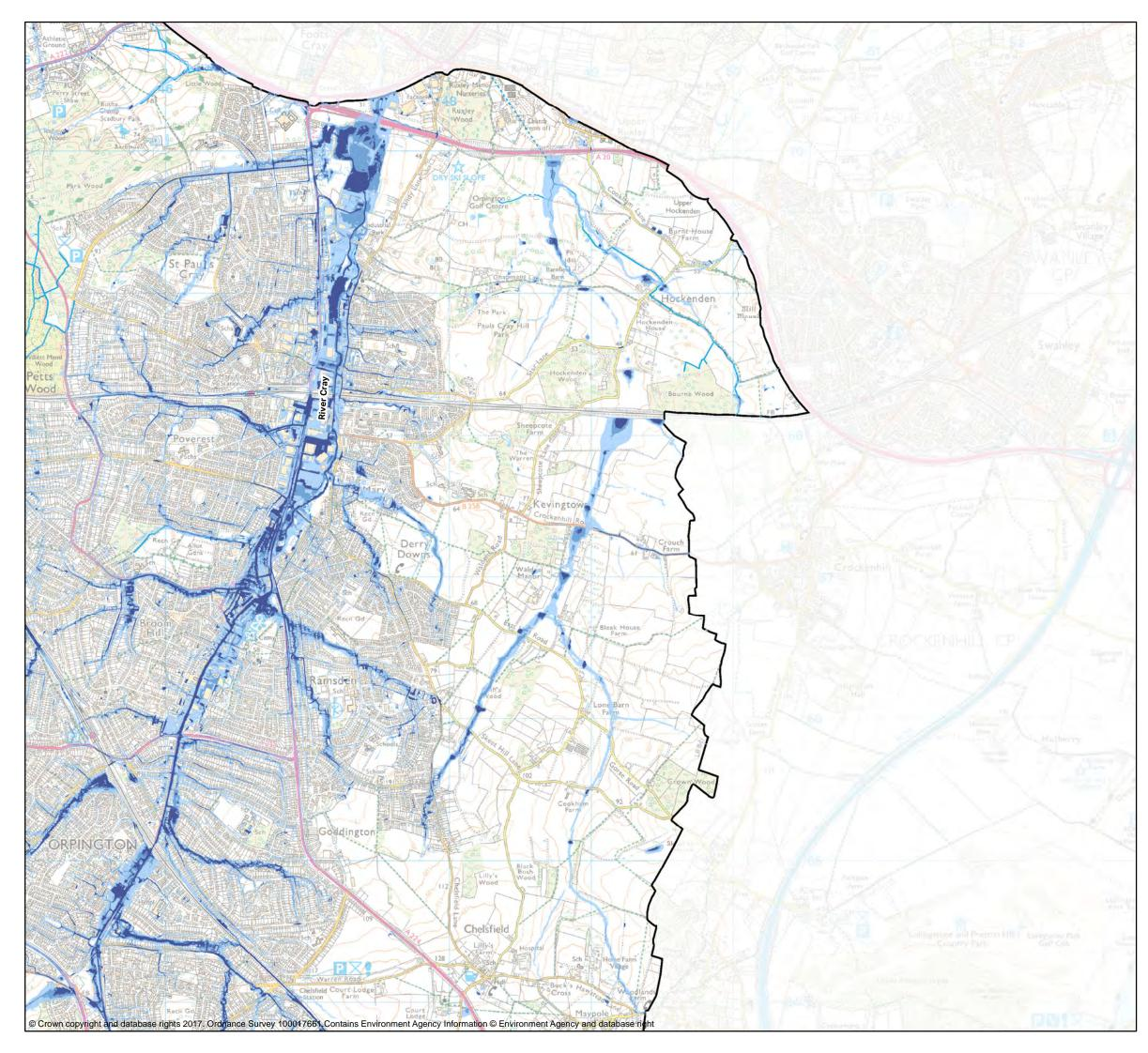
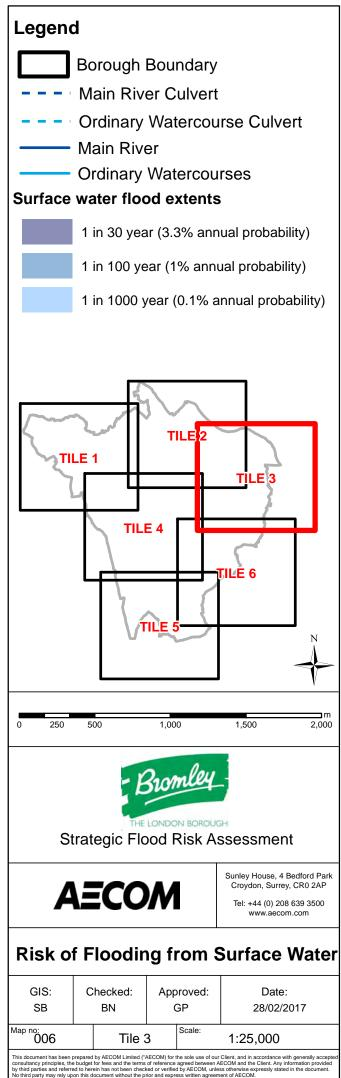
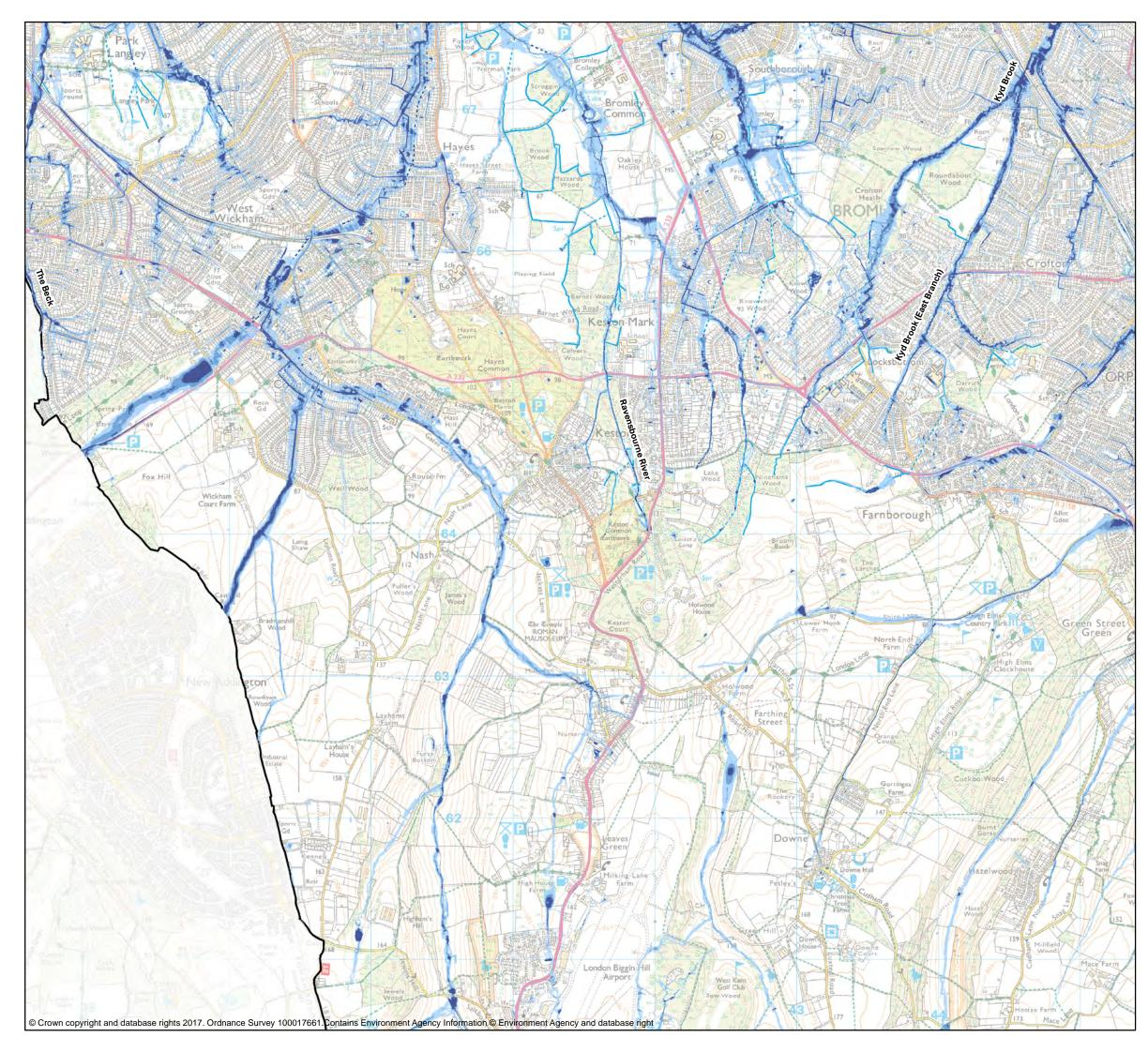
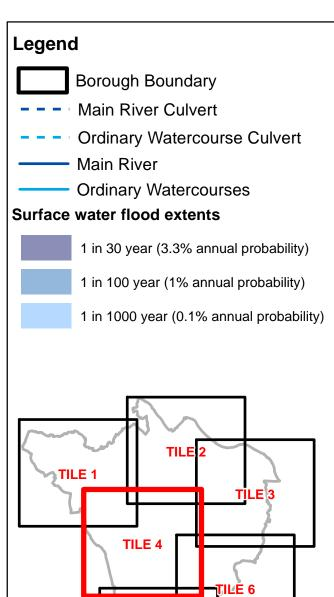


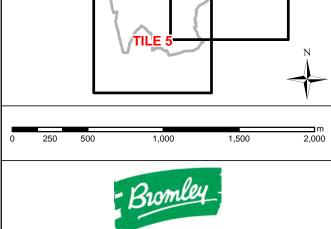
Risk of Flooding from Surface Water GIS: Checked: Approved: Date: GP 28/02/2017 SB ΒN Map no: 006 Scale Tile 2 1:25,000 cordance with generally accep d (*AECOM) for the sole use of our Client, and in a rms of reference agreed between AECOM and the hird parties and refe hecked or verified by AECOM, unles











LONDON BOROUGH Strategic Flood Risk Assessment



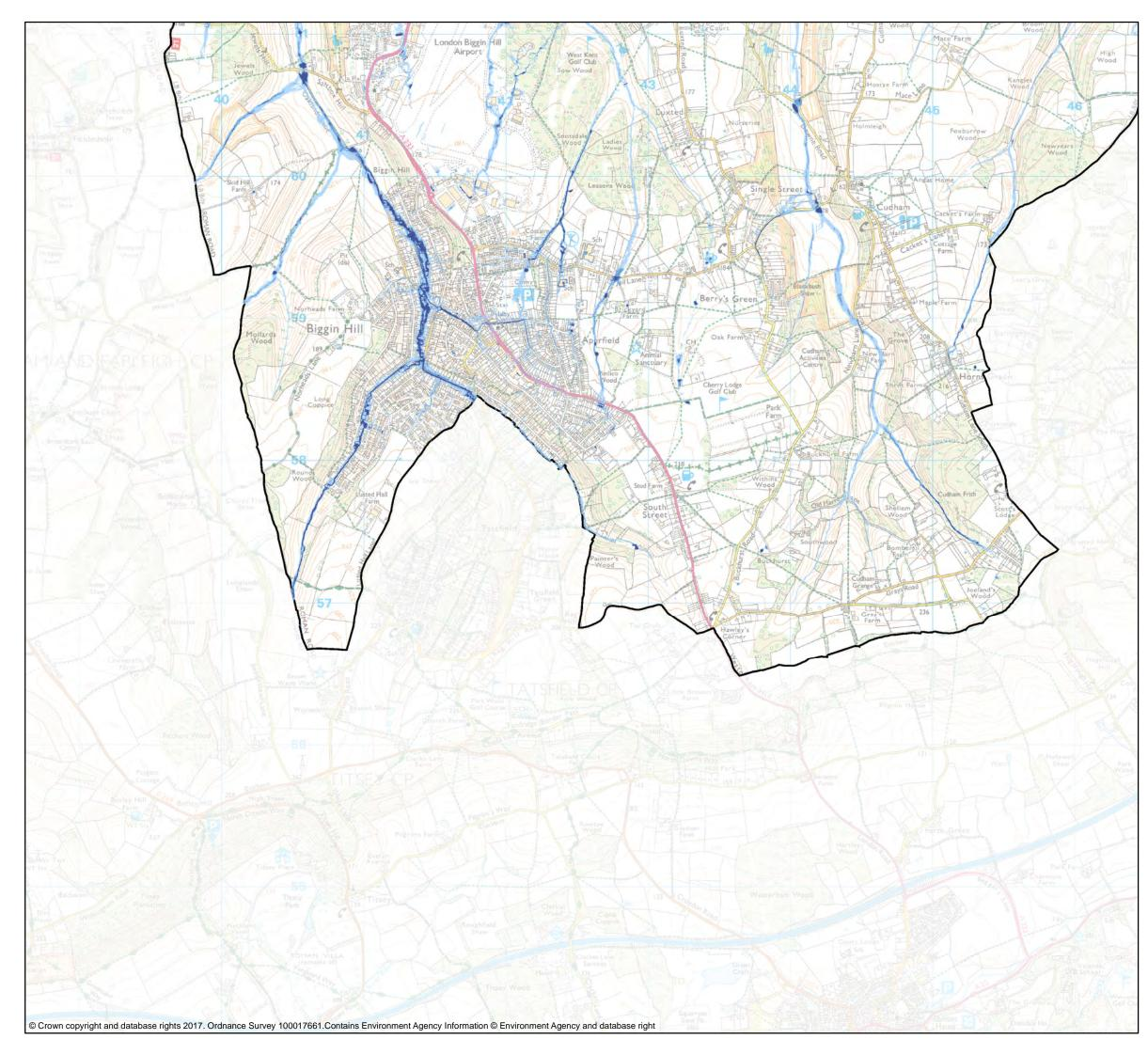
Sunley House, 4 Bedford Park Croydon, Surrey, CR0 2AP

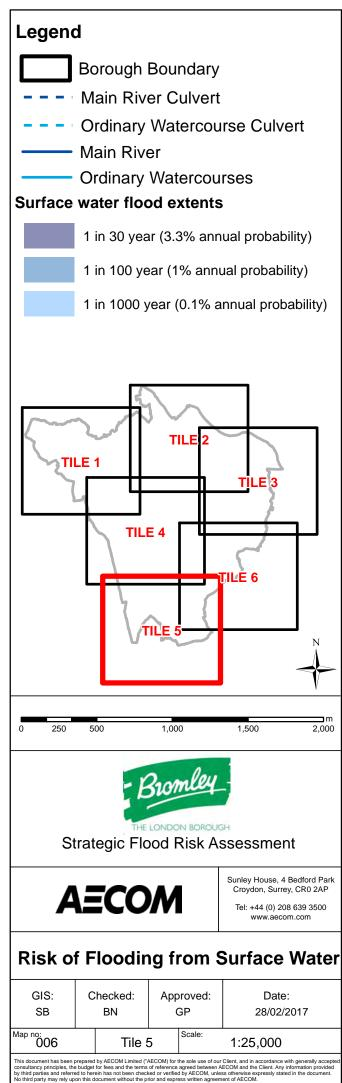
Tel: +44 (0) 208 639 3500 www.aecom.com

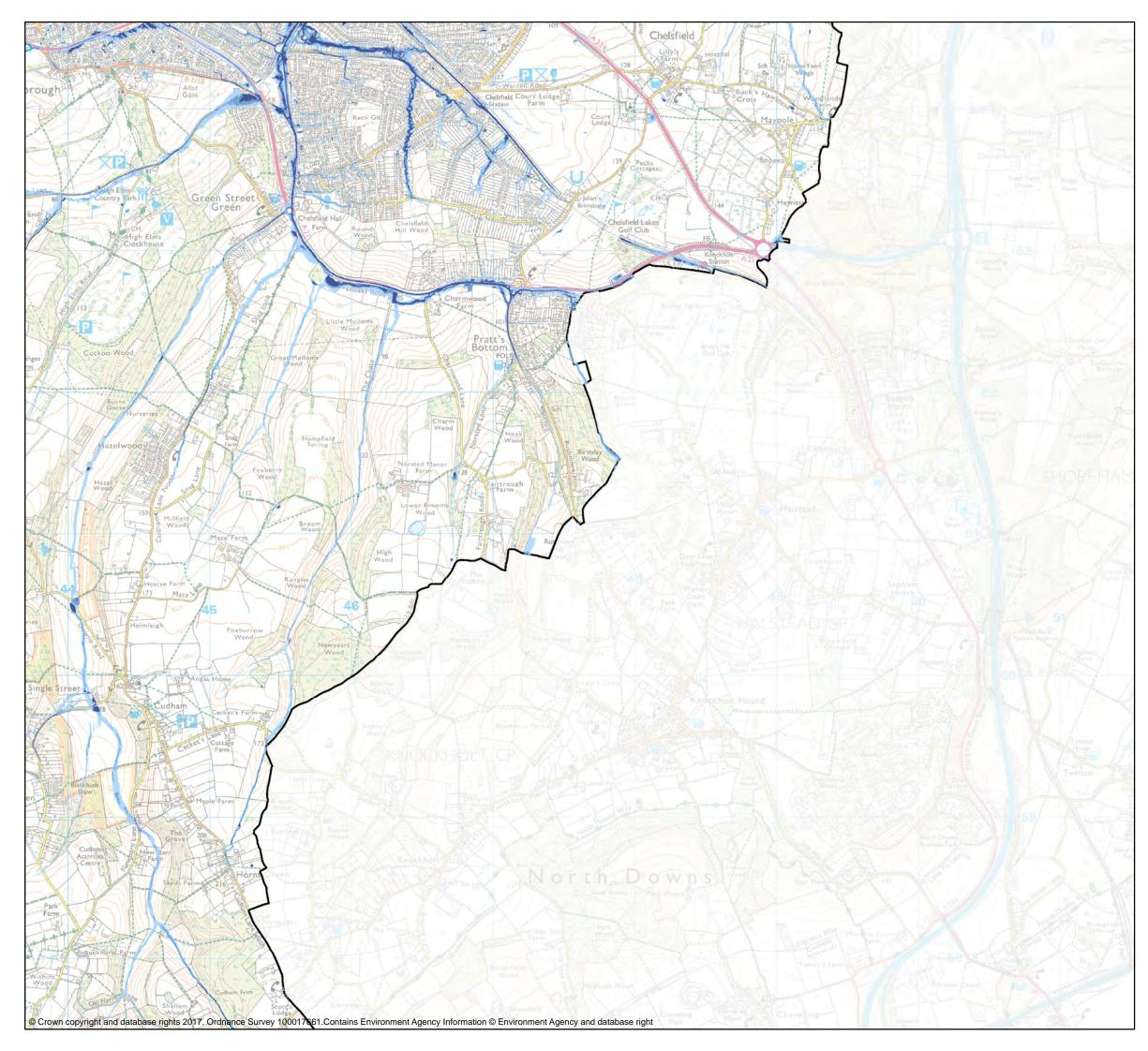
Risk of Flooding from Surface Water GIS: Checked: Approved: Date: 28/02/2017 SB ΒN GP

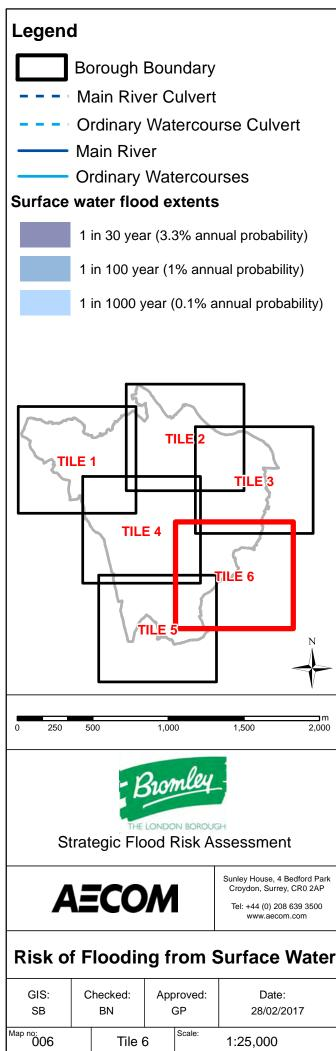
Scale:

Map no: 006 Tile 4 1:25,000 is document has been prepared by AECOM Limited ("AECOM) for the sole use of our Client, and in accordance with generally accept nsultancy principles, the budget for fees and the terms of reference agreed between AECOM and the Client. Any information provides third parties and referred to herein has not been checked or verified by AECOM, unless otherwise expressly stated in the document. third part may rely upon this document without the prior and express written agreement of AECOM.









This document has been prepared by AECOM Limited ("AECOM) for the sole use of our Client, and in accordance with generally accept consultancy principles, the budget for fees and the terms of reference agreed between AECOM and the Client. Any information provided by third parties and referred to herein has not been checked or verified by AECOM, unless otherwise expressly stated in the document. No third party may rely upon this document without the prior and express written agreement of AECOM.