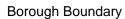


-



Main River Culvert

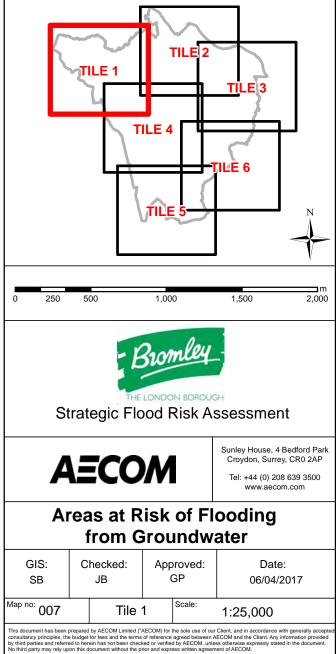
- Ordinary Watercourse Culvert
- Main River
- Ordinary Watercourses

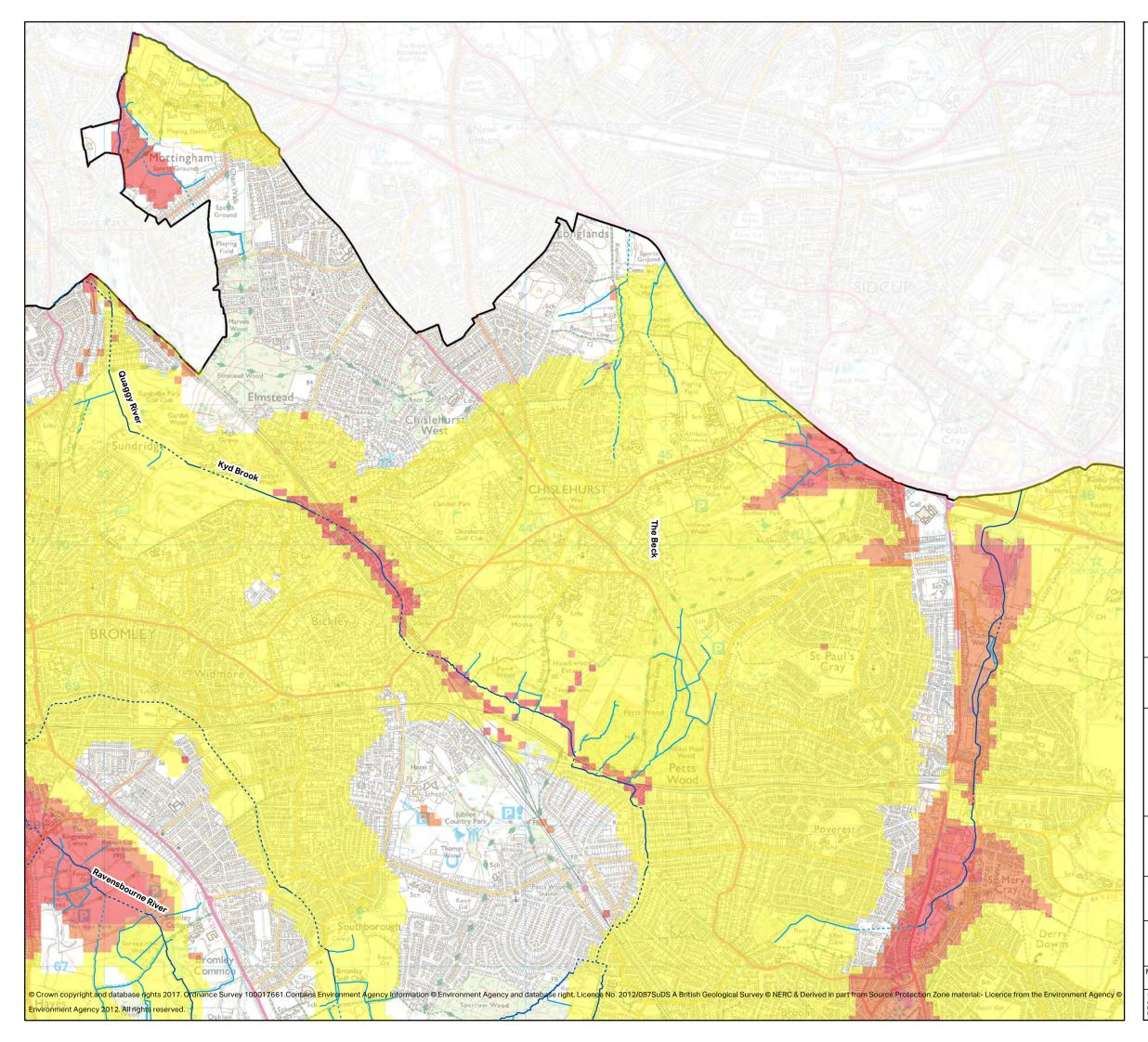
Risk of Groundwater Flooding



Limited potential for groundwater flooding to occur Potential for groundwater flooding of property situated below ground level Potential for groundwater flooding to occur at surface

NOTE:







.....

Main River Culvert

Ordinary Watercourse Culvert

Main River

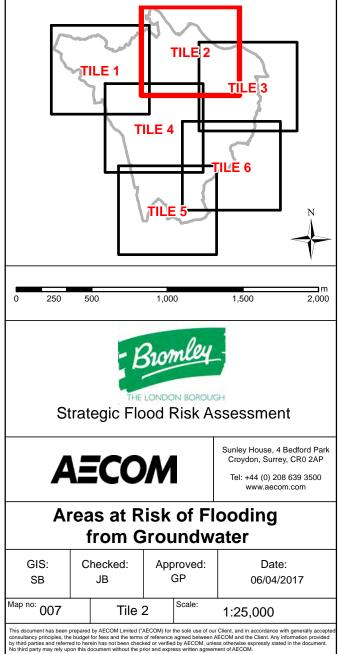
Ordinary Watercourses

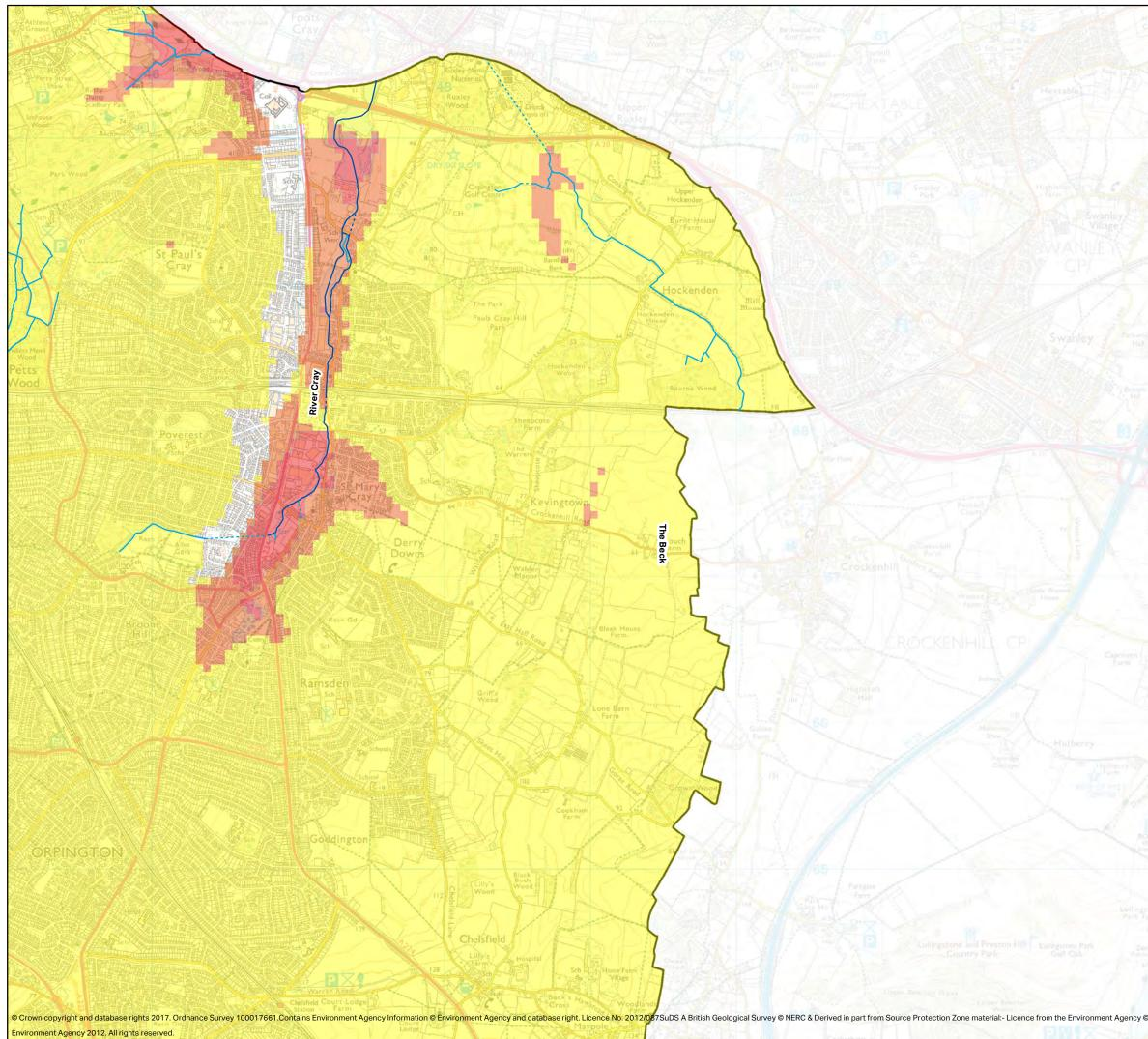
Risk of Groundwater Flooding



Limited potential for groundwater flooding to occur Potential for groundwater flooding of property situated below ground level Potential for groundwater flooding to occur at surface

NOTE:







- - - - I

Main River Culvert

- Ordinary Watercourse Culvert
- Main River
- Ordinary Watercourses

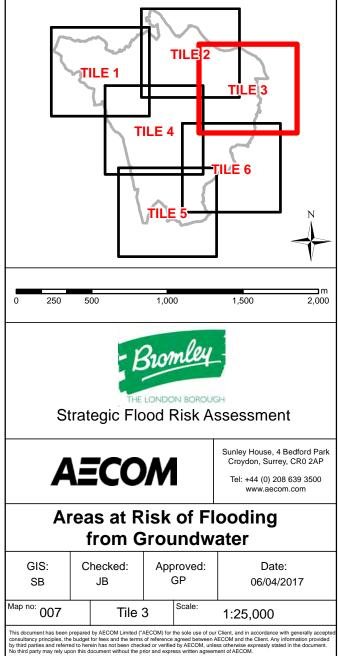
Risk of Groundwater Flooding



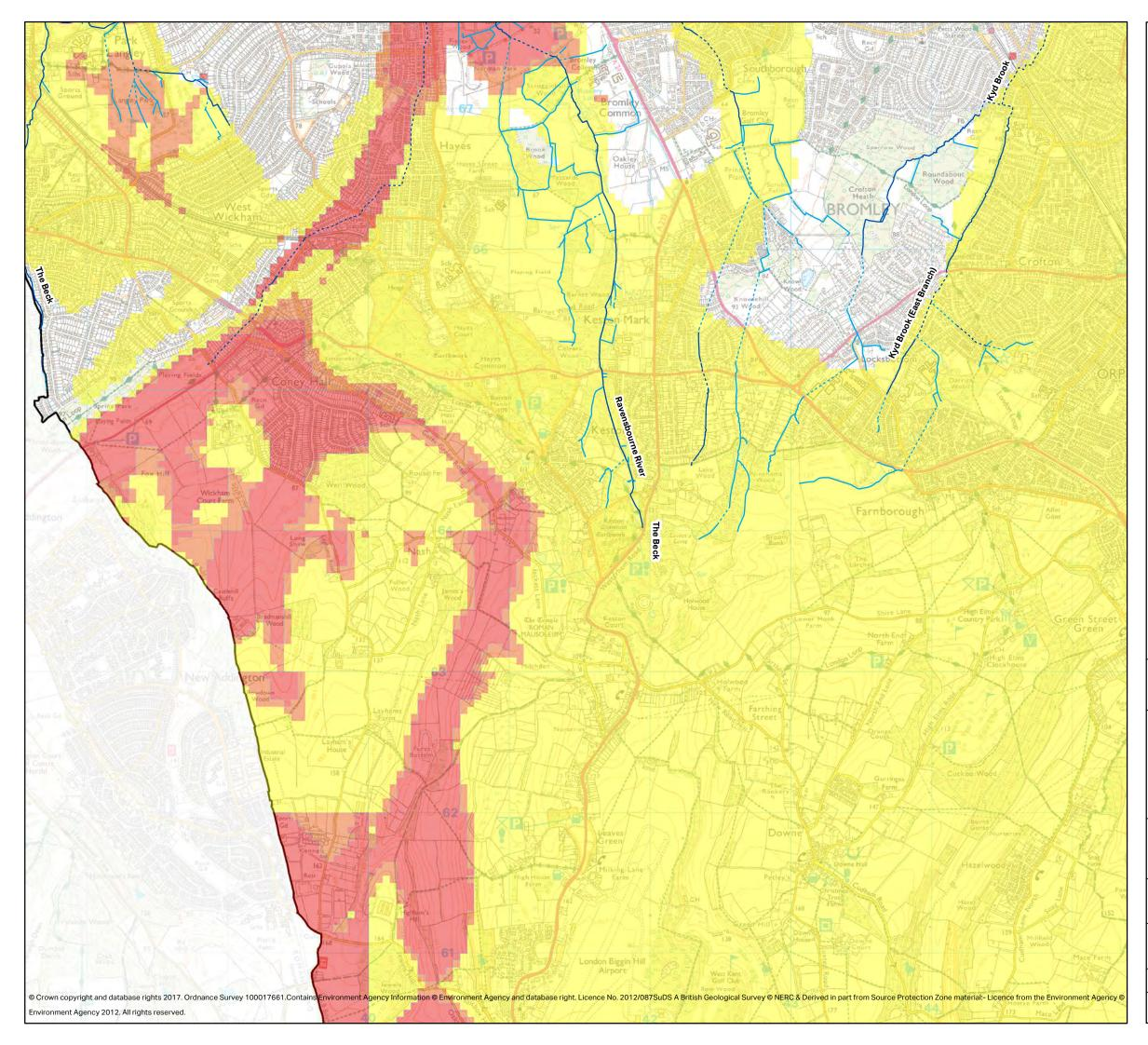
Limited potential for groundwater flooding to occur Potential for groundwater flooding of property situated below ground level Potential for groundwater flooding to occur at surface

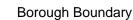
NOTE:

This map provides only a high level indication of groundwater flooding susceptibility, based on generic broad scale assumptions. This data should not be used in isolation to indicate risk of groundwater flooding, but should be considered in conjunction with other relevant information and site-specific investigation.



©






Main River Culvert

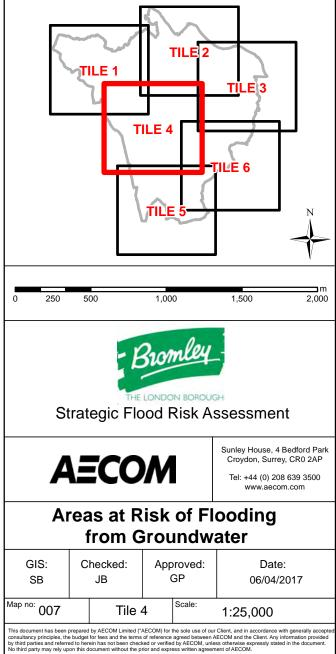
- Ordinary Watercourse Culvert
- Main River
- Ordinary Watercourses

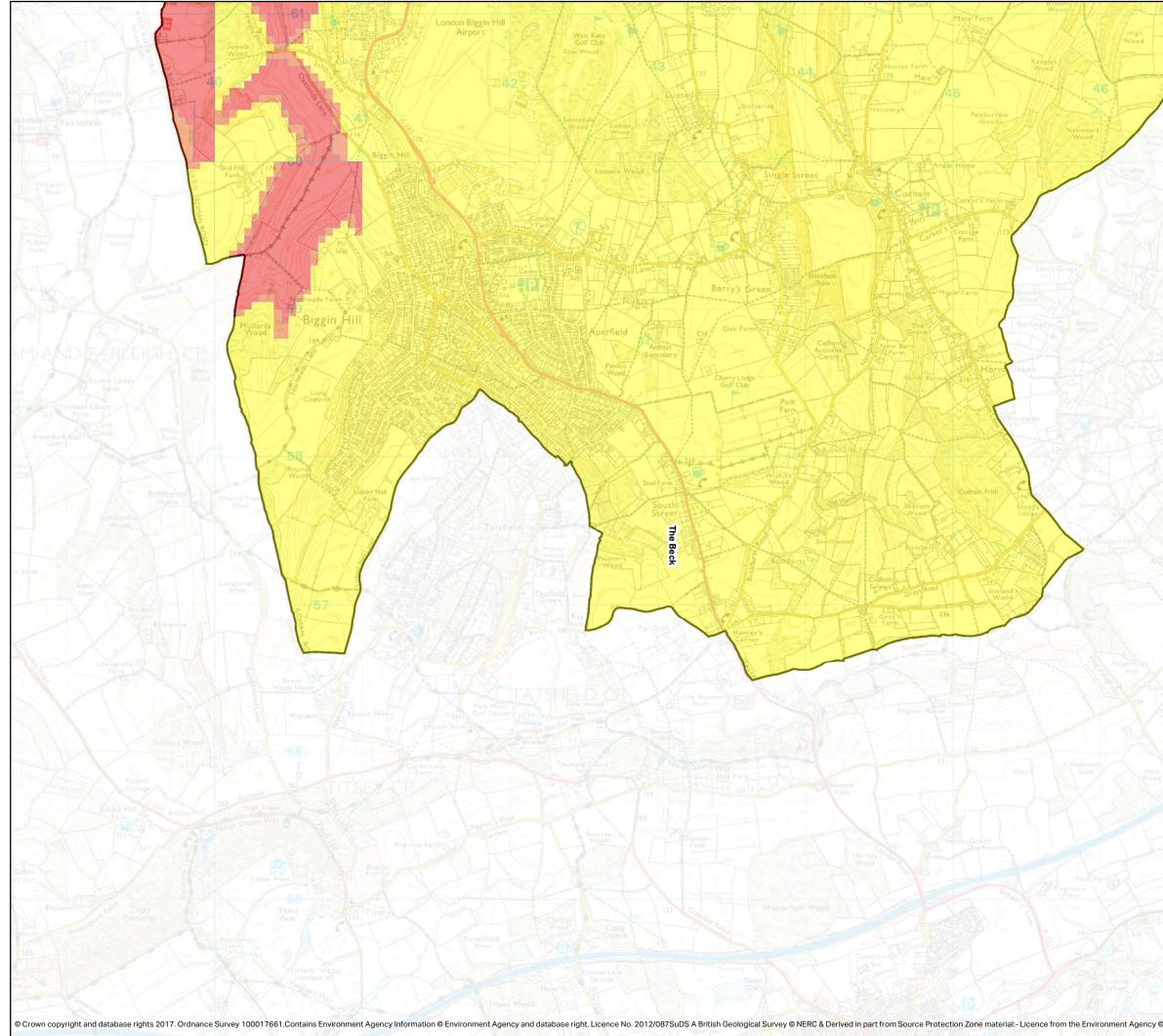
Risk of Groundwater Flooding



Limited potential for groundwater flooding to occur Potential for groundwater flooding of property situated below ground level Potential for groundwater flooding to occur at surface

NOTE:





Environment Agency 2012. All rights reserved.

LEGEND

_ _

_ _



Main River Culvert

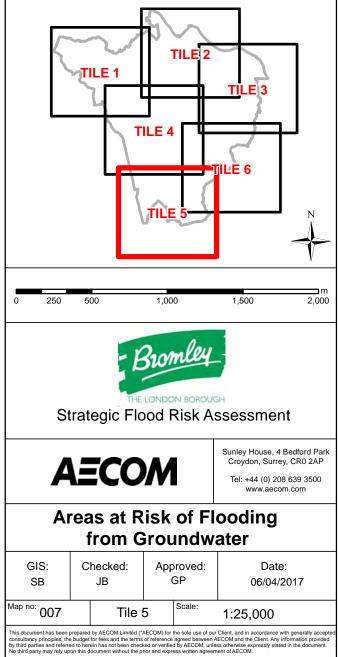
- Ordinary Watercourse Culvert
- Main River
- Ordinary Watercourses

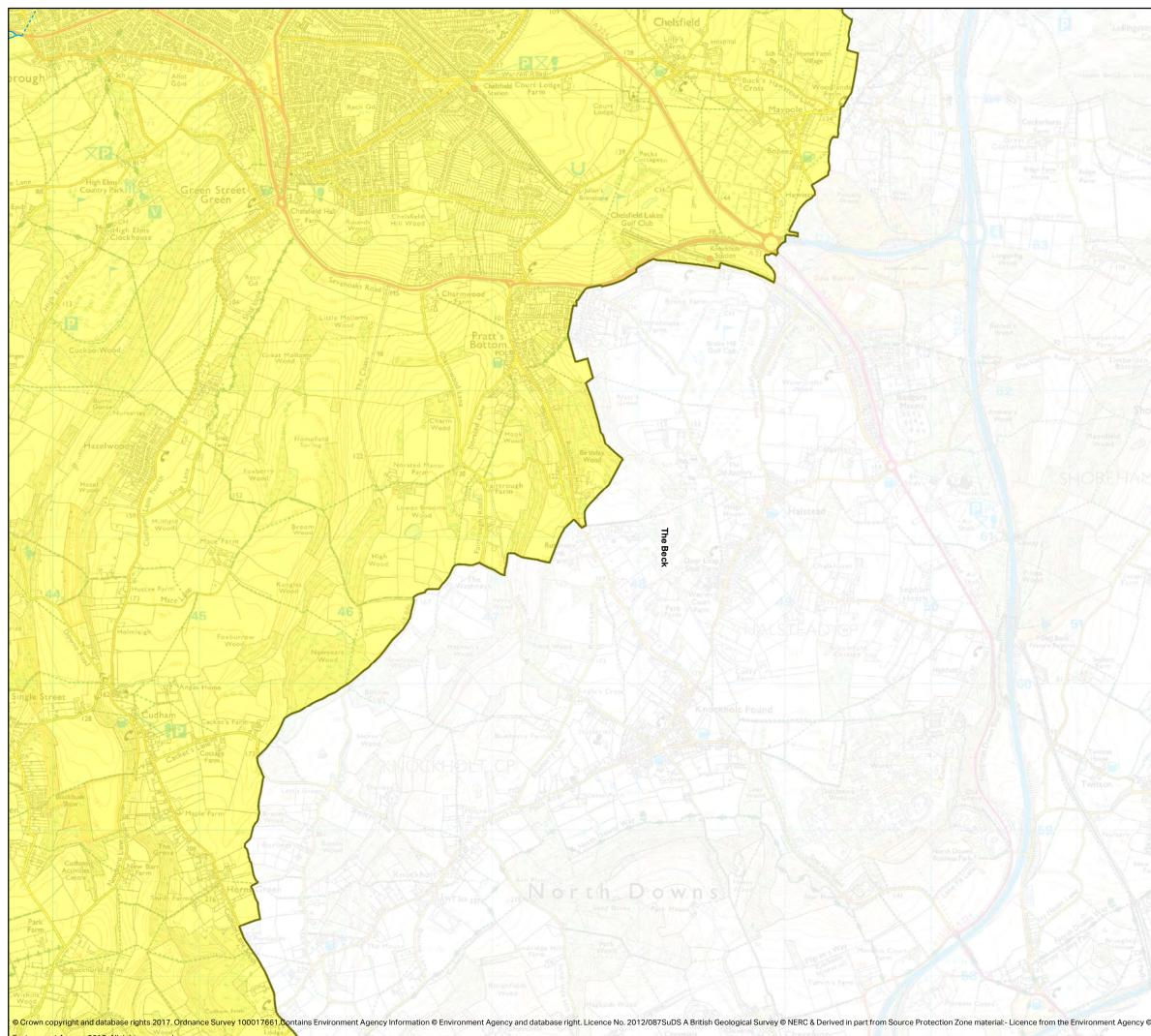
Risk of Groundwater Flooding



Limited potential for groundwater flooding to occur Potential for groundwater flooding of property situated below ground level Potential for groundwater flooding to occur at surface

NOTE:





Environment Agency 2012. All rights reserved.

Chevening

LEGEND



_

Borough Boundary

Main River Culvert

- Ordinary Watercourse Culvert
- Main River
- Ordinary Watercourses

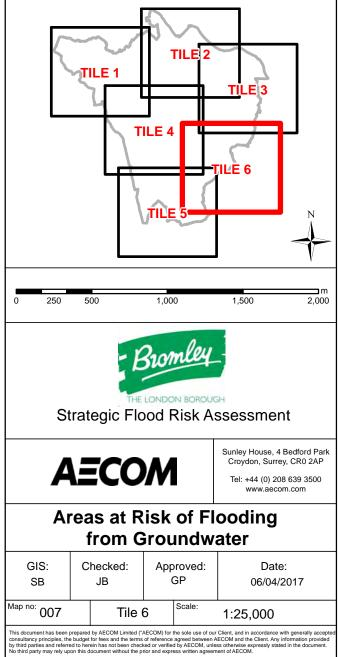
Risk of Groundwater Flooding



Limited potential for groundwater flooding to occur Potential for groundwater flooding of property situated below ground level Potential for groundwater flooding to occur at surface

NOTE:

This map provides only a high level indication of groundwater flooding susceptibility, based on generic broad scale assumptions. This data should not be used in isolation to indicate risk of groundwater flooding, but should be considered in conjunction with other relevant information and site-specific investigation.



D