



### Strategic Flood Risk Assessment



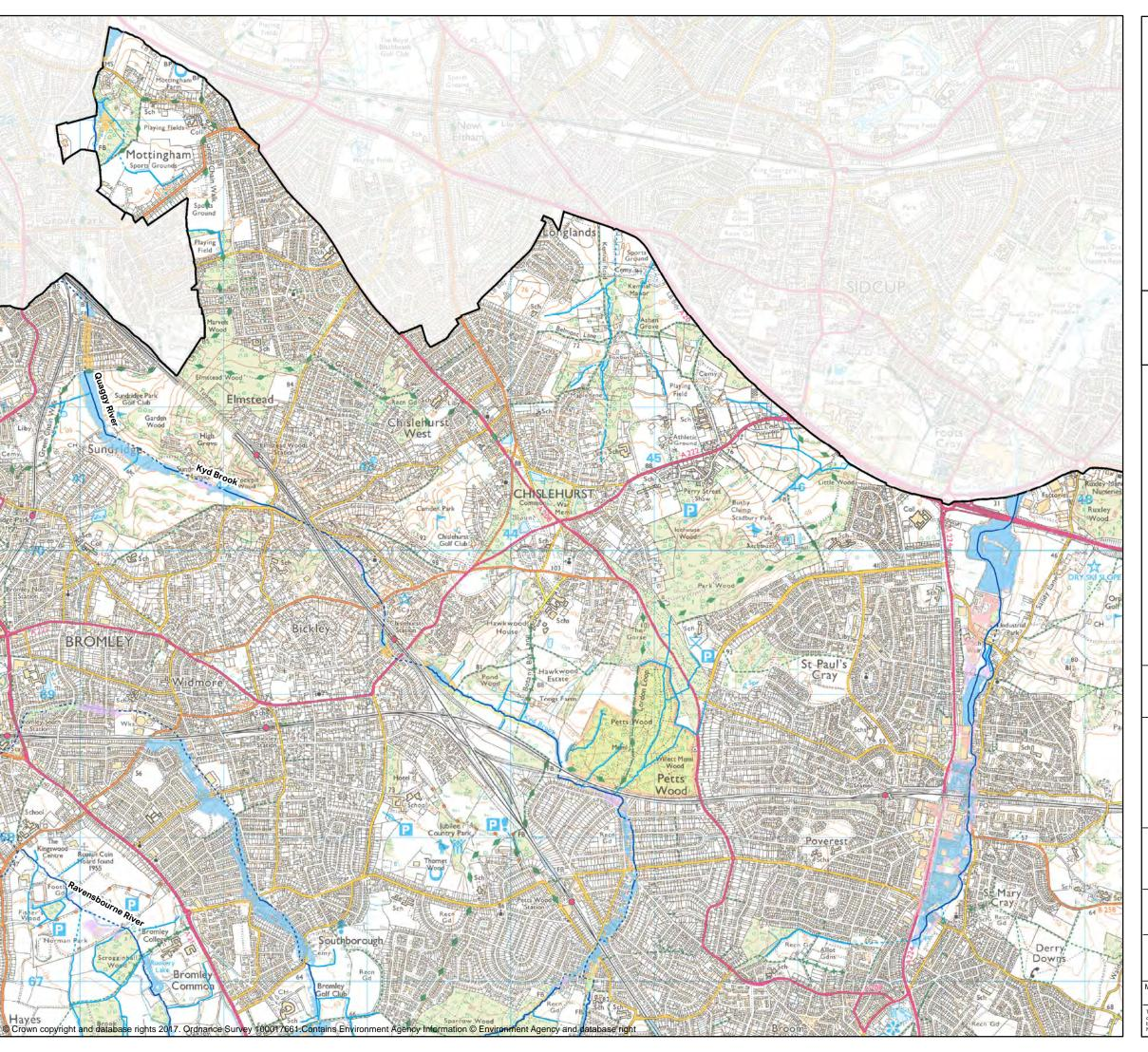
Sunley House, 4 Bedford Park Croydon, Surrey, CR0 2AP

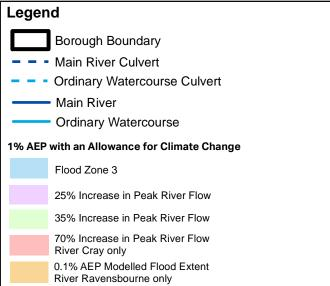
Tel: +44 (0) 208 639 3500 www.aecom.com

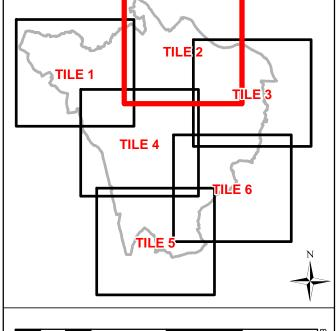
## Risk of Flooding from Rivers and Sea with an Allowance for Climate Change

	GIS: SB	С	hecked: BN	Арр	oroved: GP	Date: 18/05/2017
	Map no: 009 Tile		1	Scale:	1:25,000	

This document has been prepared by AECOM Limited ("AECOM) for the sole use of our Client, and in accordance with generally accepts consultancy principles, the budget for fees and the terms of reference agreed between AECOM and the Client. Any information provided by third parties and referred to herein has not been checked or verified by AECOM, unless otherwise expressly stated in the document. No third party may rely upon this document without the prior and express written agreement of AECOM.









Strategic Flood Risk Assessment



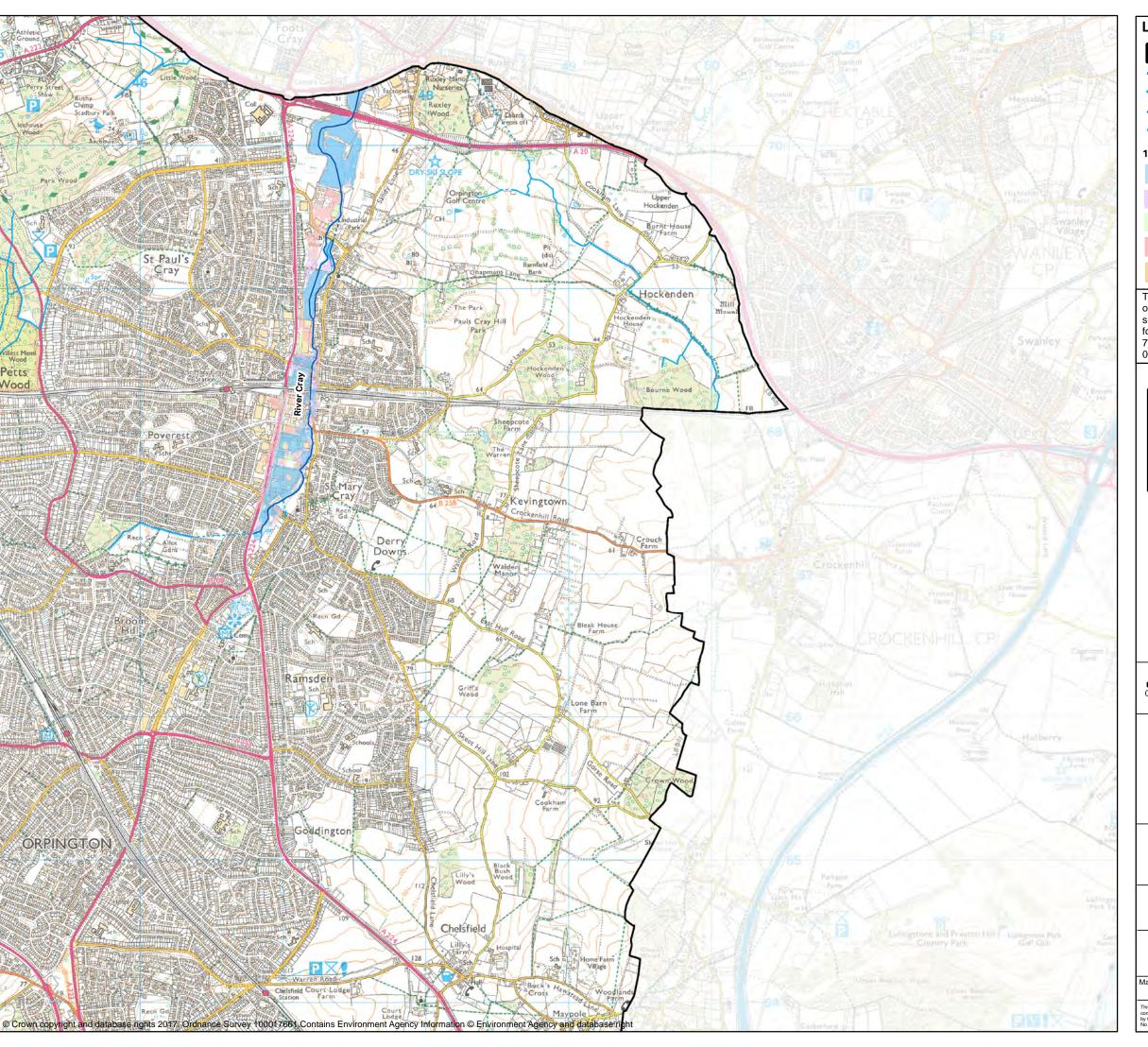
Sunley House, 4 Bedford Park Croydon, Surrey, CR0 2AP

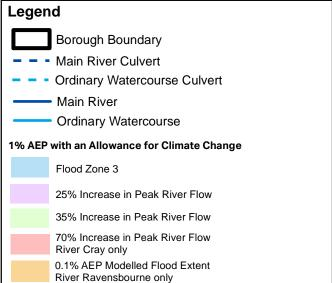
> Tel: +44 (0) 208 639 3500 www.aecom.com

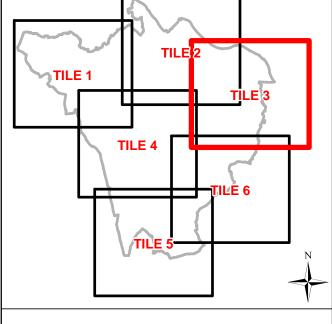
# Risk of Flooding from Rivers and Sea with an Allowance for Climate Change

1	GIS: SB	С	Checked: BN		oroved: GP	Date: 18/05/2017
ı	Map no: 009		Tile 2		Scale:	1:25,000

This document has been prepared by AECOM Limited ("AECOM) for the sole use of our Client, and in accordance with generally accepts consultancy principles, the budget for fees and the terms of reference agreed between AECOM and the Client. Any information provided by third parties and referred to herein has not been checked or verified by AECOM, unless otherwise expressly stated in the document. No third party may rely upon this document without the prior and express written agreement of AECOM.









Strategic Flood Risk Assessment



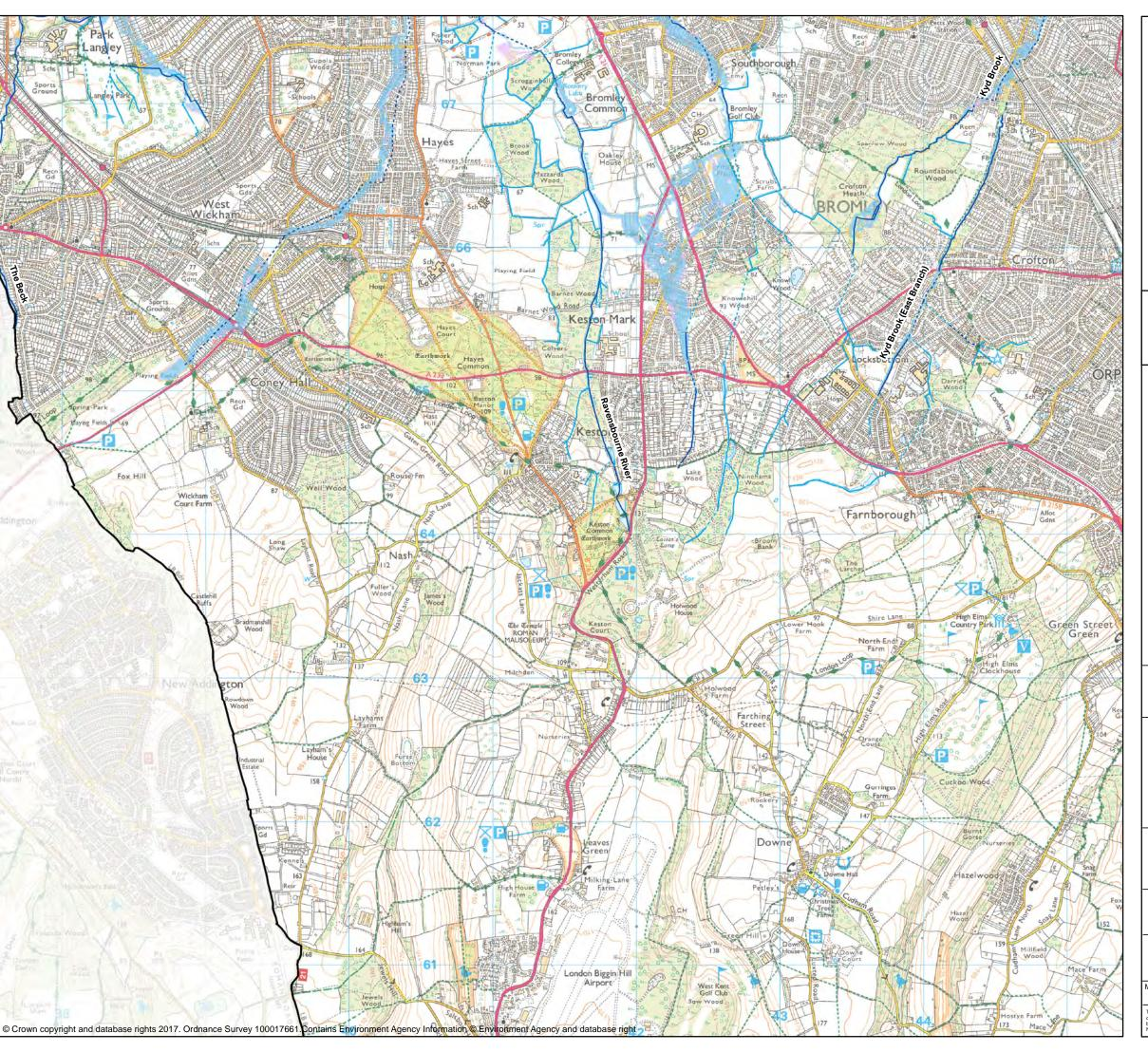
Sunley House, 4 Bedford Park Croydon, Surrey, CR0 2AP

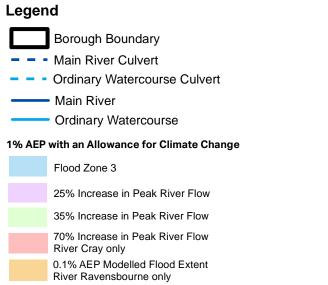
> Tel: +44 (0) 208 639 3500 www.aecom.com

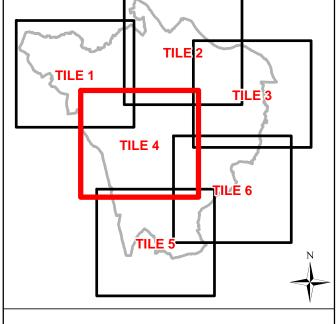
## Risk of Flooding from Rivers and Sea with an Allowance for Climate Change

	GIS: SB	С	hecked: BN	App	oroved: GP	Date: 18/05/2017
	Map no: Tile :		3	Scale:	1:25 000	

This document has been prepared by AECOM Limited ("AECOM) for the sole use of our Client, and in accordance with generally accepted consultancy principles, the budget for fees and the terms of reference agreed between AECOM and the Client. Any information provided by third parties and referred to herein has not been checked or verified by AECOM, unless otherwise expressly stated in the document. No third party may rely upon this document without the prior and express written agreement of AECOM.









Strategic Flood Risk Assessment



250

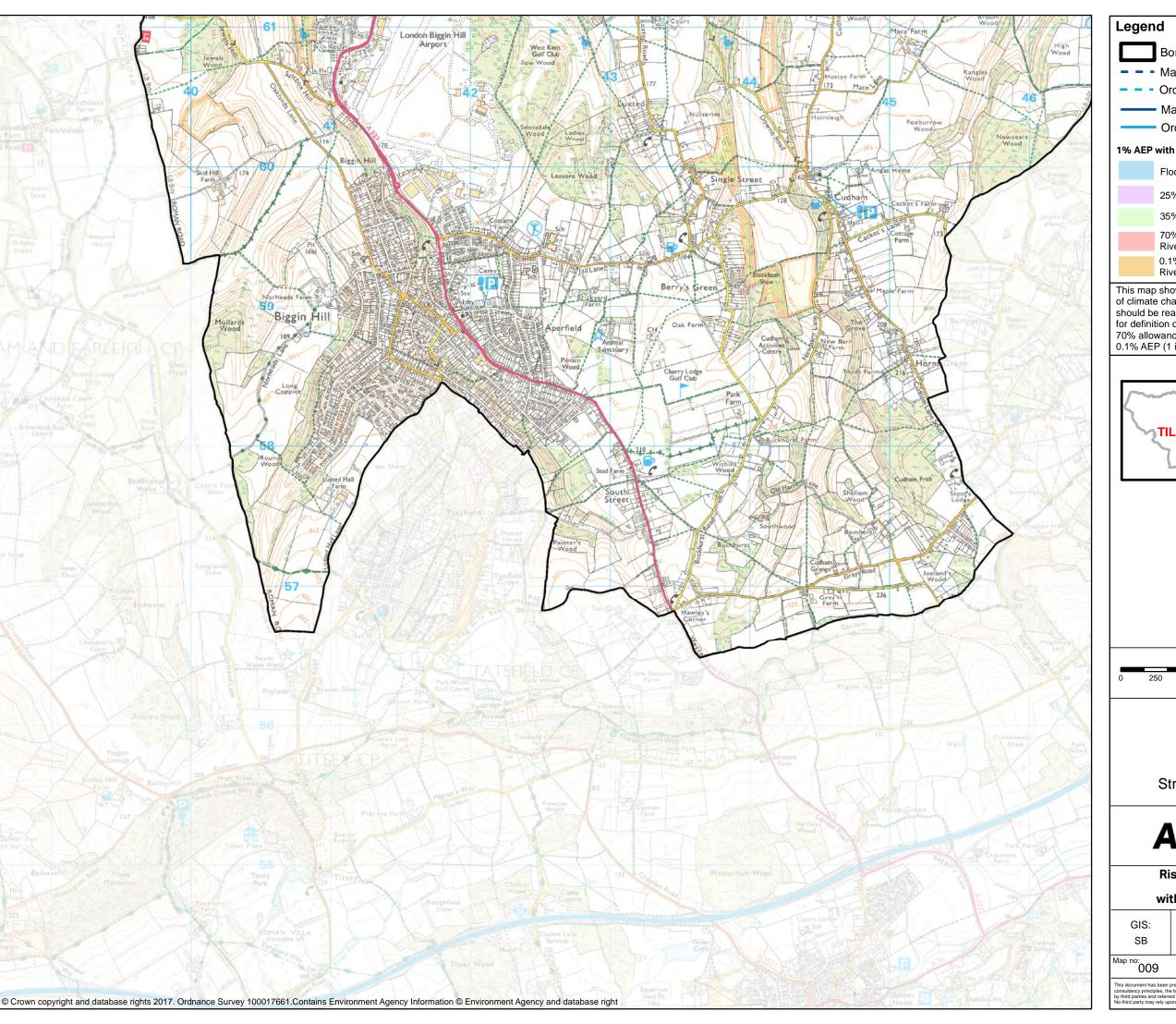
Sunley House, 4 Bedford Park Croydon, Surrey, CR0 2AP

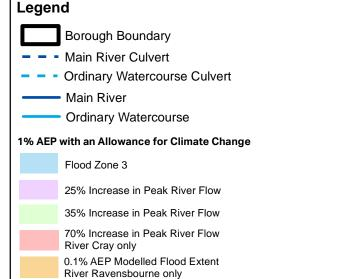
> Tel: +44 (0) 208 639 3500 www.aecom.com

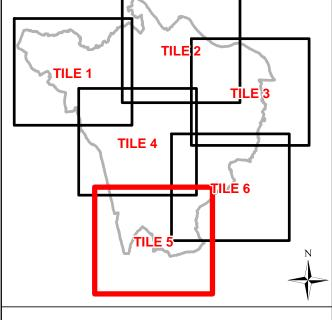
# Risk of Flooding from Rivers and Sea with an Allowance for Climate Change

GIS:	Checked:	Approved:	Date:	
SB	BN	GP	18/05/2017	
Map no: 009	Tile 4	Scale:		

This document has been prepared by AECOM Limited ("AECOM) for the sole use of our Client, and in accordance with generally accepted consultancy principles, the budget for fees and the terms of reference agreed between AECOM and the Client. Any information provided by third parties and referred to herein has not been checked or verified by AECOM, unless otherwise expressly stated in the document. No triting harmy are pluy on this document without the prior and express written agreement of AECOM.









Strategic Flood Risk Assessment



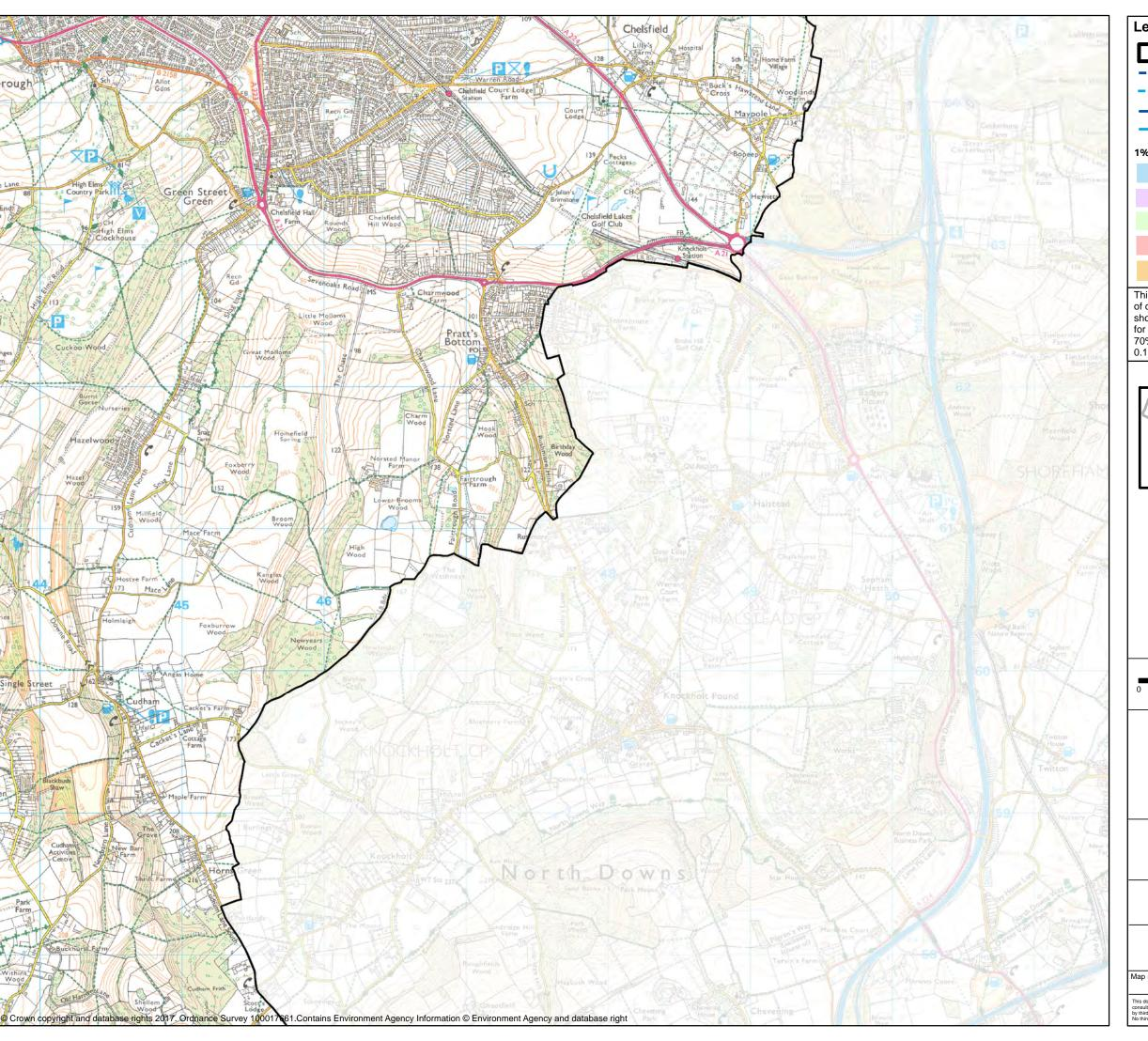
Sunley House, 4 Bedford Park Croydon, Surrey, CR0 2AP

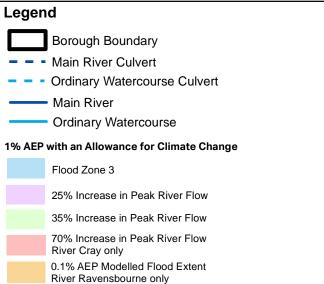
> Tel: +44 (0) 208 639 3500 www.aecom.com

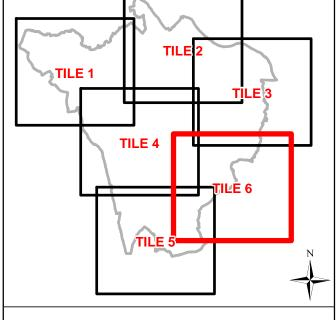
## Risk of Flooding from Rivers and Sea with an Allowance for Climate Change

Special Land	GIS: SB			roved: GP	Date: 18/05/2017
2	Map no:	Tile		Scale:	1:25 000

This document has been prepared by AECOM Limited ("AECOM) for the sole use of our Client, and in accordance with generally accept consultancy principles, the budget for fees and the terms of reference agreed between AECOM and the Client. Any information provided by third parties and referred to herein has not been checked or verified by AECOM, unless otherwise expressly stated in the document. No third party may rely upon this document without the prior and express written agreement of AECOM.









Strategic Flood Risk Assessment



Sunley House, 4 Bedford Park Croydon, Surrey, CR0 2AP

> Tel: +44 (0) 208 639 3500 www.aecom.com

## Risk of Flooding from Rivers and Sea with an Allowance for Climate Change

	GIS: SB	С	Checked: BN		oroved: GP	Date: 18/05/2017
	Map no: 009		Tile 6		Scale:	1:25,000

This document has been prepared by AECOM Limited ("AECOM) for the sole use of our Client, and in accordance with generally accept consultancy principles, the budget for fees and the terms of reference agreed between AECOM and the Client. Any information provided by third parties and referred to herein has not been checked or verified by AECOM, unless otherwise expressly stated in the document. No third party may rely upon this document without the prior and express written agreement of AECOM.