

#### **Contents**

Introduction	. 2
Kent House Station Railway Embankment	. 3
Richmal Crompton Fields	. 4
Glebe Way Highway Embankment	. 5
Crayfields Industrial Park	. 6



#### Introduction

As defined by the Environment Agency an informal flood defence is 'a structure that has not been specifically built to retain floodwater, and is not maintained for this specific purpose'. This appendix provides a high level assessment of the potential informal flood defences in the London Borough of Bromley which are not currently mapped in the Environment Agency (EA) Asset Information Management System (AIMS) dataset.

Four structures within the Borough, shown in Figure 1 have been identified as impacting the route of floodwater and a summary of each structure has been prepared using the EA Flood Zones, topography data and Google Satellite Imagery.

It should be noted that the identification of these structures has been undertaken through a high-level desk-based review of EA datasets. Further investigation of each structure would be required to get a better appreciation of the benefits and potential drawbacks they present from a flood risk perspective, as well as how robust they are.

Legend

Railway

Richmal Crayfields Industrial Park

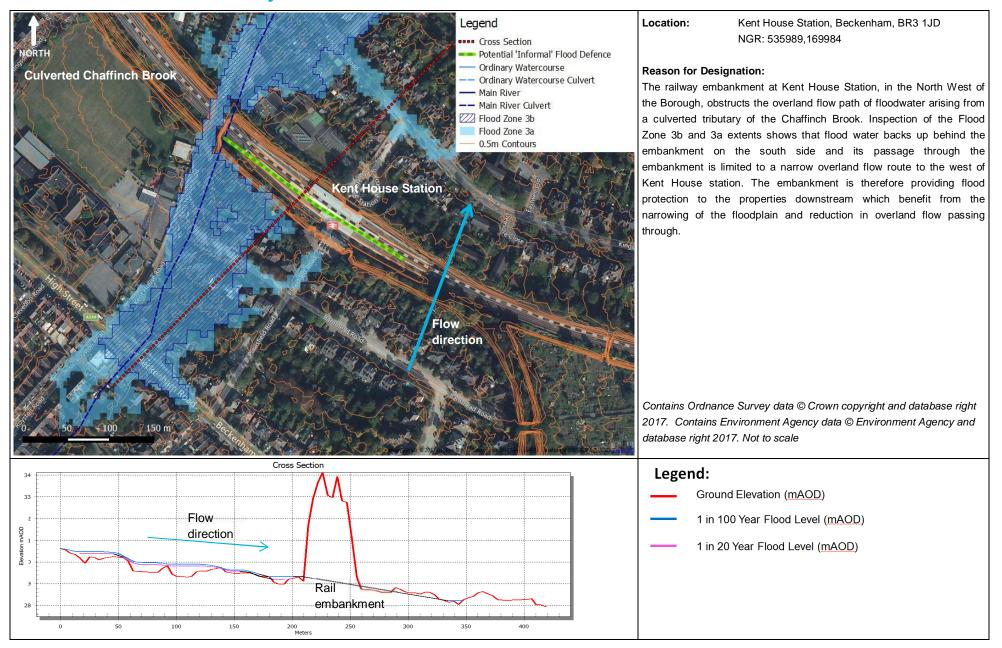
Richmal Crompton Fields

Ordinary Watercourse
Ordinary Watercourse Culvert
Main River Culvert
Flood Zone 3b
Flood Zone 3b
Flood Zone 3b
Flood Zone 3b
Flood Zone 3a
Borough Boundary

**Figure 1 Potential Informal Flood Defence Locations** 

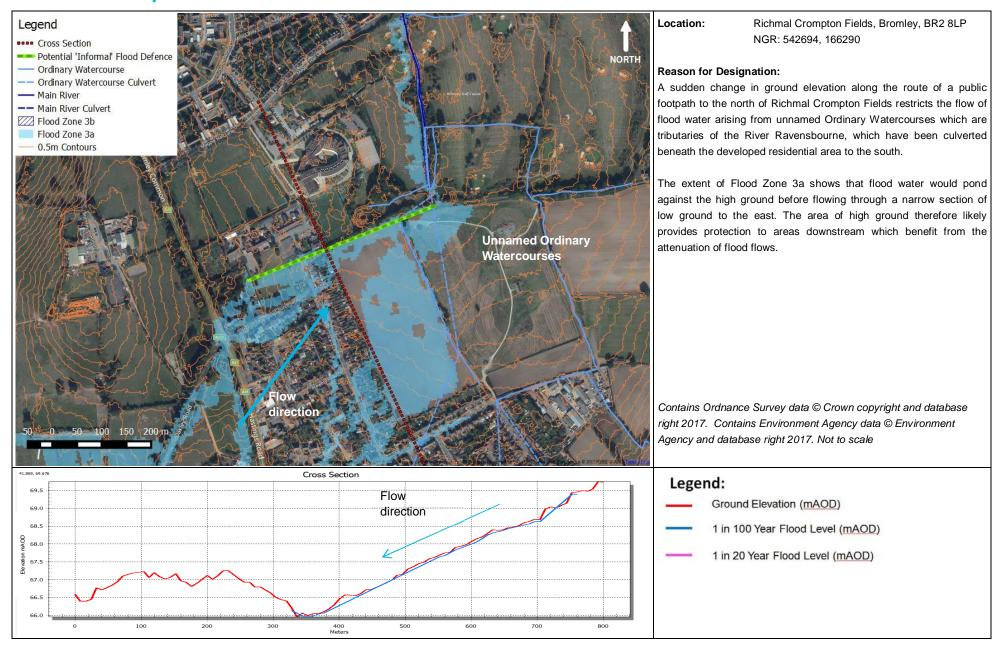


# **Kent House Station Railway Embankment**



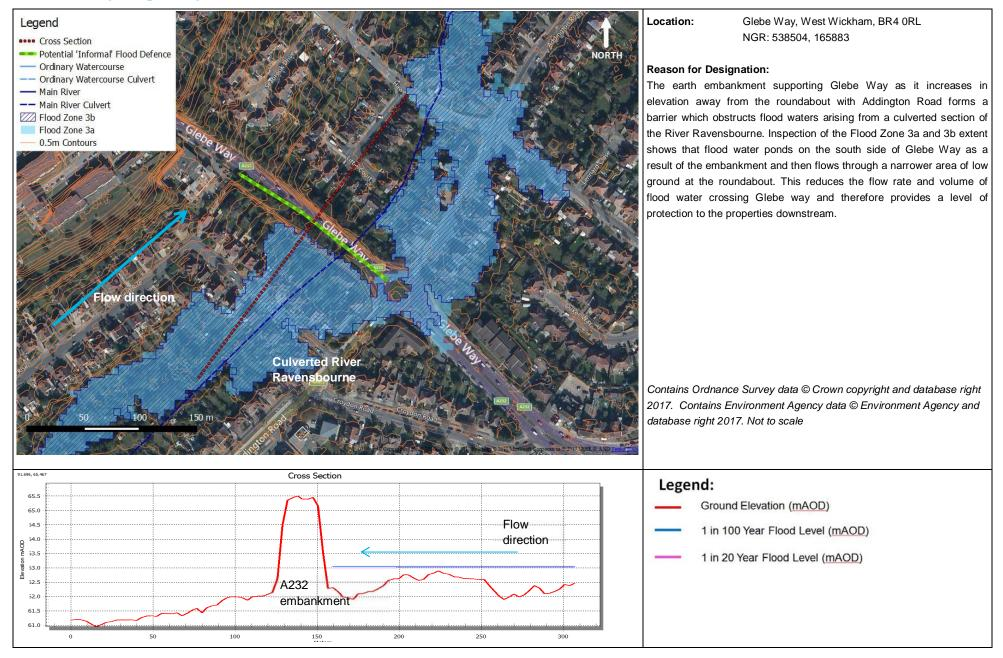


#### **Richmal Crompton Fields**



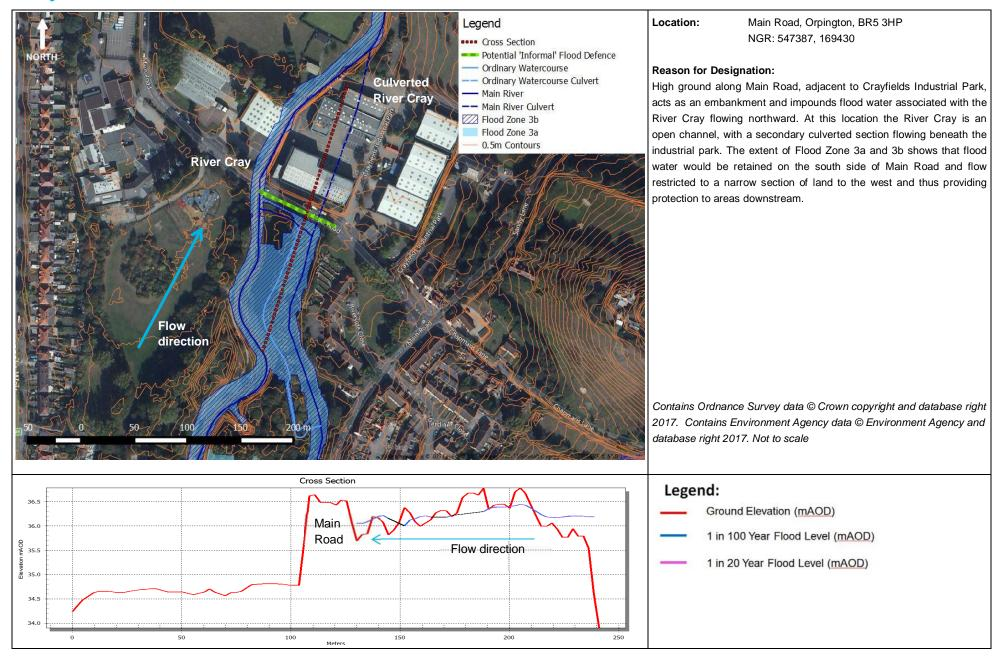


## **Glebe Way Highway Embankment**





### **Crayfields Industrial Park**



# **A**ECOM