

Department for Levelling Up, Housing & Communities Joanna Averley Chief Planner

Department for Levelling Up, Housing and Communities 3rd Floor, Fry Building 2 Marsham Street London SW1P 4DF

Ade Adetosoye CBE Chief Executive London Borough of Bromley Civic Centre Stockwell Close Bromley BR1 3UH

Your reference: Our reference:

12 September 2023

Dear Ade,

Re. Modification of 10 Article 4 directions in relation to Part 3, Class MA of Schedule 2 of the Town and Country Planning (General Permitted Development) (England) Order 2015 for sites within the London Borough of Bromley

Background

As you are aware, with effect from 1st August 2021 Class MA was inserted into Part 3 of Schedule 2 to the Town and Country Planning (General Permitted Development) (England) Order 2015 ("the General Permitted Development Order").

Class MA permits development consisting of a change of use of a building and any land within its curtilage from a use falling within Class E (commercial, business and service) of Schedule 2 to the Town and Country Planning (Use Classes) Order 1987 to a use falling within Class C3 (dwellinghouses) of Schedule 1 of that Order.

On 17th January 2022 the London Borough of Bromley made 10 non-immediate directions under Article 4(1) of the General Permitted Development Order disapplying Class MA for various sites within the London Borough of Bromley ("the Article 4 directions"). The sites relate to:

Main Road, Biggin Hill neighbourhood centre Old Hill, Chislehurst neighbourhood centre Higham Hill Farm Locally Significant Industrial Sites Kimberley Business Park Locally Significant Industrial Site Klingers Strategic Industrial Location Locksbottom Town Centre Lower Sydenham Locally Significant Industrial Site Mottingham Town Centre Leith Hill, St Pauls Cray neighbourhood centre Main Road, St Pauls Cray neighbourhood centre The Article 4 directions were confirmed on 1st December 2022 and came into force on 17th January 2023.

Consideration and Reasons

In considering the Article 4 directions the Secretary of State has had regard to national policy on Article 4 directions. Paragraph 53 of the National Planning Policy Framework provides that-

The use of Article 4 directions to remove national permitted development rights should:

• where they relate to change from non-residential use to residential use, be limited to situations where an Article 4 direction is necessary to avoid wholly unacceptable adverse impacts (this could include the loss of the essential core of a primary shopping area which would seriously undermine its vitality and viability, but would be very unlikely to extend to the whole of a town centre);

• in other cases, be limited to situations where an Article 4 direction is necessary to protect local amenity or the well-being of the area (this could include the use of Article 4 directions to require planning permission for the demolition of local facilities);

• *in all cases, be based on robust evidence, and apply to the smallest geographical area possible.*

Paragraph 050 of the Planning Practice Guidance provides that the Secretary of State will only intervene in Article 4 directions where there are clear reasons for doing so. The Secretary of State considers that there are clear reasons justifying his intervention in the Article 4 directions.

The Class MA permitted development right provides new opportunities for the conversion of vacant commercial buildings to support housing delivery, economic recovery and high street regeneration. The permitted development right includes a number of national safeguards: all new residential delivered through the permitted development right must meet nationally described space standards, the rights do not apply where the cumulative floor space of the building changing use exceeds 1,500 square metres, the building must have been vacant for at least 3 months, and there are prior approvals for, amongst other things, the ground floor of buildings in conservation areas.

The Article 4 directions, as made, do not take a sufficiently targeted approach in the assessment of the wholly unacceptable adverse impacts of the permitted development right in each location. Such an approach is necessary to ensure that Article 4 directions apply only to the smallest geographical area possible. The Secretary of State is therefore of the view that the boundaries must now be modified in accordance with the directions attached to this letter.

This will ensure that the Article 4 directions are focused on protecting the most significant employment sites, where the permitted development right would have a wholly unacceptable adverse impact through the loss of in-demand employment space, and on protecting retail centres, where the permitted development right would have a wholly unacceptable adverse impact on their vitality and viability, and on the communities that they serve.

These modifications will ensure that the Article 4 direction boundaries for areas within the London Borough of Bromley are justified by robust evidence and comply with national planning policy.

Decision

The Secretary of State has decided to modify the Article 4 directions to restrict the Article 4 directions to the areas shown on the attached maps and I attach directions to that effect.

Procedural issues

For the purposes of paragraph 1(13) and 1(16) of Schedule 3 of the General Permitted Development Order we hereby notify you of the modification of the Article 4 directions.

Under paragraph 1(17) of Schedule 3, you must give notice of the attached directions in accordance with the provisions of paragraphs 1(1) to 1(3) of Schedule 3 of the General Permitted Development Order. You are required to give notice of these directions as soon as reasonably practicable after receipt of this letter. Although it is a matter for you, it is suggested that you give notice of the directions in the same manner as for the original form of the directions. In due course, please confirm when and where the notice is published or served so we know the date the directions come into force.

The Secretary of State notes that the London Borough of Bromley may make new Article 4 directions in future if justified by further evidence. Any new directions will be considered by the Secretary of State following notification by the London Borough of Bromley.

Journa Annung

Joanna Averley Chief Planner Department for Levelling Up, Housing and Communities

Modification of the Article 4 direction made by the London Borough of Bromley on 17th January 2022 in relation to development consisting of Class MA change of use from commercial, business and service (Class E) use to residential (Class C3) for Main Road, Biggin Hill neighbourhood centre

The Secretary of State for Levelling Up, Housing and Communities, in exercise of the powers conferred by paragraph 1(13) of Schedule 3 of the Town and Country Planning (General Permitted Development) (England) Order 2015 (as amended) and of all other powers enabling him in that behalf, makes the following direction:

Interpretation

- 1. In this Direction-
- " General Permitted Development Order" means the Town and Country Planning (General Permitted Development) (England) Order 2015 (as amended); and

"Article 4 direction" means the Direction made by the London Borough of Bromley under Article 4 of the General Permitted Development Order on 17th January 2022 in respect of development consisting of a change of use of a building and any land within its curtilage from a use falling within Class E (commercial, business and service) of Part A, Schedule 2 to the Town and Country Planning (Use Classes) Order 1987 to a use falling within Class C3 (dwellinghouses) of Schedule 1 of that Order, namely development which is permitted by Class MA as inserted into Part 3 of Schedule 2 to the General Permitted Development Order. The Article 4 direction relates to Main Road, Biggin Hill neighbourhood centre within the London Borough of Bromley.

Direction

- 2. The Secretary of State hereby directs that the Article 4 direction is modified as follows:
- 3. Instead of the Article 4 direction applying to land described in the plan attached to that direction, comprising Main Road, Biggin Hill neighbourhood centre within the London Borough of Bromley, it shall apply only to the land specified in this Direction.
- 4. The specified land is the areas outlined in red on the attached map.
- 5. For the avoidance of doubt, any land outside the areas outlined is not covered by this Direction.

Entry into force

Jooma Awrey

Joanna Averley Chief Planner

Map showing Article 4 direction coverage of Main Road, Biggin Hill neighbourhood centre within the London Borough of Bromley



Modification of the Article 4 direction made by the London Borough of Bromley on 17th January 2022 in relation to development consisting of Class MA change of use from commercial, business and service (Class E) use to residential (Class C3) for Old Hill, Chislehurst neighbourhood centre

The Secretary of State for Levelling Up, Housing and Communities, in exercise of the powers conferred by paragraph 1(13) of Schedule 3 of the Town and Country Planning (General Permitted Development) (England) Order 2015 (as amended) and of all other powers enabling him in that behalf, makes the following direction:

Interpretation

1. In this Direction-

" General Permitted Development Order" means the Town and Country Planning (General Permitted Development) (England) Order 2015 (as amended); and

"Article 4 direction" means the Direction made by the London Borough of Bromley under Article 4 of the General Permitted Development Order on 17th January 2022 in respect of development consisting of a change of use of a building and any land within its curtilage from a use falling within Class E (commercial, business and service) of Part A, Schedule 2 to the Town and Country Planning (Use Classes) Order 1987 to a use falling within Class C3 (dwellinghouses) of Schedule 1 of that Order, namely development which is permitted by Class MA as inserted into Part 3 of Schedule 2 to the General Permitted Development Order. The Article 4 direction relates to Old Hill, Chislehurst neighbourhood centre within the London Borough of Bromley.

Direction

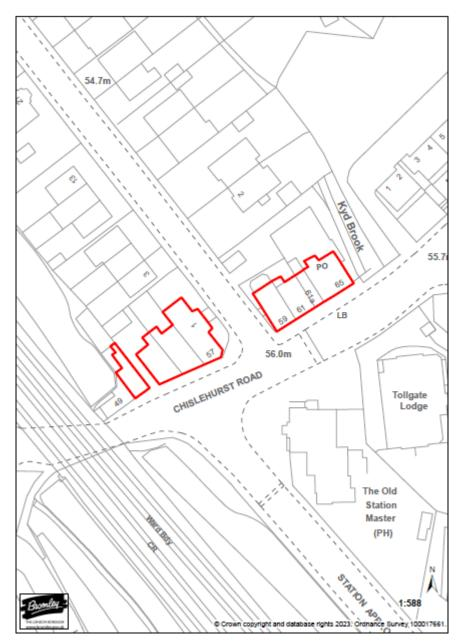
- 2. The Secretary of State hereby directs that the Article 4 direction is modified as follows:
- 3. Instead of the Article 4 direction applying to land described in the plan attached to that direction, comprising Old Hill, Chislehurst neighbourhood centre within the London Borough of Bromley, it shall apply only to the land specified in this Direction.
- 4. The specified land is the areas outlined in red on the attached map.
- 5. For the avoidance of doubt, any land outside the areas outlined is not covered by this Direction.

Entry into force

Jooma Awrey

Joanna Averley Chief Planner

Map showing Article 4 direction coverage of Old Hill, Chislehurst neighbourhood centre within the London Borough of Bromley



Modification of the Article 4 direction made by the London Borough of Bromley on 17th January 2022 in relation to development consisting of Class MA change of use from commercial, business and service (Class E) use to residential (Class C3) for Higham Hill Farm Locally Significant Industrial Sites

The Secretary of State for Levelling Up, Housing and Communities, in exercise of the powers conferred by paragraph 1(13) of Schedule 3 of the Town and Country Planning (General Permitted Development) (England) Order 2015 (as amended) and of all other powers enabling him in that behalf, makes the following direction:

Interpretation

- 1. In this Direction-
- " General Permitted Development Order" means the Town and Country Planning (General Permitted Development) (England) Order 2015 (as amended); and

"Article 4 direction" means the Direction made by the London Borough of Bromley under Article 4 of the General Permitted Development Order on 17th January 2022 in respect of development consisting of a change of use of a building and any land within its curtilage from a use falling within Class E (commercial, business and service) of Part A, Schedule 2 to the Town and Country Planning (Use Classes) Order 1987 to a use falling within Class C3 (dwellinghouses) of Schedule 1 of that Order, namely development which is permitted by Class MA as inserted into Part 3 of Schedule 2 to the General Permitted Development Order. The Article 4 direction relates to Higham Hill Farm Locally Significant Industrial Sites within the London Borough of Bromley.

Direction

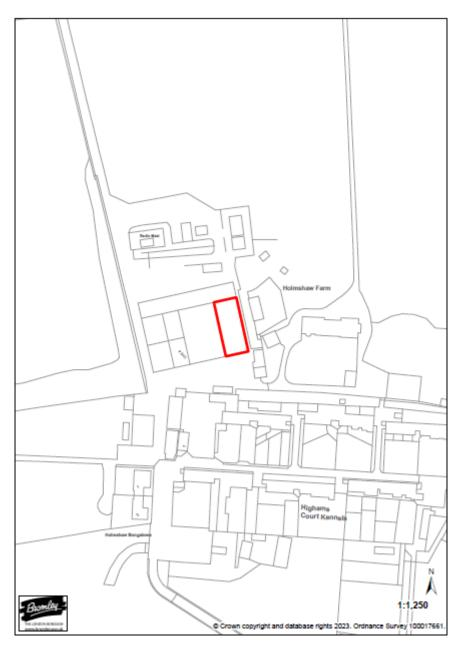
- 2. The Secretary of State hereby directs that the Article 4 direction is modified as follows:
- 3. Instead of the Article 4 direction applying to land described in the plan attached to that direction, comprising Higham Hill Farm Locally Significant Industrial Sites within the London Borough of Bromley, it shall apply only to the land specified in this Direction.
- 4. The specified land is the areas outlined in red on the attached map.
- 5. For the avoidance of doubt, any land outside the areas outlined is not covered by this Direction.

Entry into force

Jooma Awrey

Joanna Averley Chief Planner

Map showing Article 4 direction coverage of Higham Hill Farm Locally Significant Industrial Sites within the London Borough of Bromley



Modification of the Article 4 direction made by the London Borough of Bromley on 17th January 2022 in relation to development consisting of Class MA change of use from commercial, business and service (Class E) use to residential (Class C3) for Kimberley Business Park Locally Significant Industrial Site

The Secretary of State for Levelling Up, Housing and Communities, in exercise of the powers conferred by paragraph 1(13) of Schedule 3 of the Town and Country Planning (General Permitted Development) (England) Order 2015 (as amended) and of all other powers enabling him in that behalf, makes the following direction:

Interpretation

- 1. In this Direction-
- " General Permitted Development Order" means the Town and Country Planning (General Permitted Development) (England) Order 2015 (as amended); and

"Article 4 direction" means the Direction made by the London Borough of Bromley under Article 4 of the General Permitted Development Order on 17th January 2022 in respect of development consisting of a change of use of a building and any land within its curtilage from a use falling within Class E (commercial, business and service) of Part A, Schedule 2 to the Town and Country Planning (Use Classes) Order 1987 to a use falling within Class C3 (dwellinghouses) of Schedule 1 of that Order, namely development which is permitted by Class MA as inserted into Part 3 of Schedule 2 to the General Permitted Development Order. The Article 4 direction relates to Kimberley Business Park Locally Significant Industrial Site within the London Borough of Bromley.

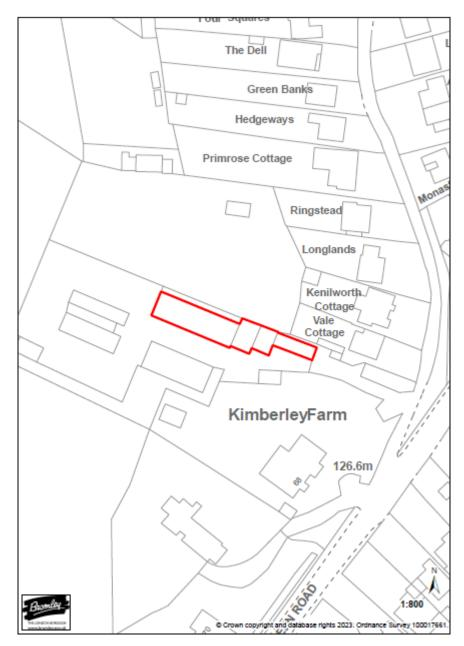
Direction

- 2. The Secretary of State hereby directs that the Article 4 direction is modified as follows:
- 3. Instead of the Article 4 direction applying to land described in the plan attached to that direction, comprising Kimberley Business Park Locally Significant Industrial Site within the London Borough of Bromley, it shall apply only to the land specified in this Direction.
- 4. The specified land is the areas outlined in red on the attached map.
- 5. For the avoidance of doubt, any land outside the areas outlined is not covered by this Direction.

Entry into force

Jooma Annuz

Joanna Averley Chief Planner



Map showing Article 4 direction coverage of Kimberley Business Park Locally Significant Industrial Site within the London Borough of Bromley

Modification of the Article 4 direction made by the London Borough of Bromley on 17th January 2022 in relation to development consisting of Class MA change of use from commercial, business and service (Class E) use to residential (Class C3) for Klingers Strategic Industrial Location

The Secretary of State for Levelling Up, Housing and Communities, in exercise of the powers conferred by paragraph 1(13) of Schedule 3 of the Town and Country Planning (General Permitted Development) (England) Order 2015 (as amended) and of all other powers enabling him in that behalf, makes the following direction:

Interpretation

- 1. In this Direction-
- " General Permitted Development Order" means the Town and Country Planning (General Permitted Development) (England) Order 2015 (as amended); and

"Article 4 direction" means the Direction made by the London Borough of Bromley under Article 4 of the General Permitted Development Order on 17th January 2022 in respect of development consisting of a change of use of a building and any land within its curtilage from a use falling within Class E (commercial, business and service) of Part A, Schedule 2 to the Town and Country Planning (Use Classes) Order 1987 to a use falling within Class C3 (dwellinghouses) of Schedule 1 of that Order, namely development which is permitted by Class MA as inserted into Part 3 of Schedule 2 to the General Permitted Development Order. The Article 4 direction relates to Klingers Strategic Industrial Location within the London Borough of Bromley.

Direction

- 2. The Secretary of State hereby directs that the Article 4 direction is modified as follows:
- 3. Instead of the Article 4 direction applying to land described in the plan attached to that direction, comprising Klingers Strategic Industrial Location within the London Borough of Bromley, it shall apply only to the land specified in this Direction.
- 4. The specified land is the areas outlined in red on the attached map.
- 5. For the avoidance of doubt, any land outside the areas outlined is not covered by this Direction.

Entry into force

Jooma Awrey

Joanna Averley Chief Planner

Map showing Article 4 direction coverage of Klingers Strategic Industrial Location within the London Borough of Bromley



Modification of the Article 4 direction made by the London Borough of Bromley on 17th January 2022 in relation to development consisting of Class MA change of use from commercial, business and service (Class E) use to residential (Class C3) for Locksbottom Town Centre

The Secretary of State for Levelling Up, Housing and Communities, in exercise of the powers conferred by paragraph 1(13) of Schedule 3 of the Town and Country Planning (General Permitted Development) (England) Order 2015 (as amended) and of all other powers enabling him in that behalf, makes the following direction:

Interpretation

- 1. In this Direction-
- " General Permitted Development Order" means the Town and Country Planning (General Permitted Development) (England) Order 2015 (as amended); and

"Article 4 direction" means the Direction made by the London Borough of Bromley under Article 4 of the General Permitted Development Order on 17th January 2022 in respect of development consisting of a change of use of a building and any land within its curtilage from a use falling within Class E (commercial, business and service) of Part A, Schedule 2 to the Town and Country Planning (Use Classes) Order 1987 to a use falling within Class C3 (dwellinghouses) of Schedule 1 of that Order, namely development which is permitted by Class MA as inserted into Part 3 of Schedule 2 to the General Permitted Development Order. The Article 4 direction relates to Locksbottom Town Centre within the London Borough of Bromley.

Direction

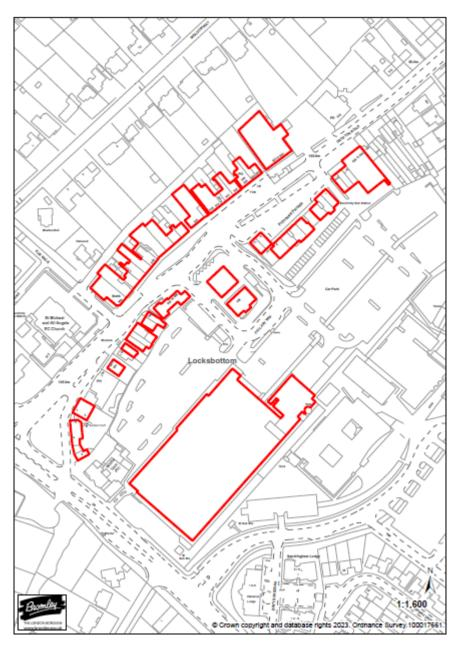
- 2. The Secretary of State hereby directs that the Article 4 direction is modified as follows:
- 3. Instead of the Article 4 direction applying to land described in the plan attached to that direction, comprising Locksbottom Town Centre within the London Borough of Bromley, it shall apply only to the land specified in this Direction.
- 4. The specified land is the areas outlined in red on the attached map.
- 5. For the avoidance of doubt, any land outside the areas outlined is not covered by this Direction.

Entry into force

Jooma Awrey

Joanna Averley Chief Planner

Map showing Article 4 direction coverage of Locksbottom Town Centre within the London Borough of Bromley



Modification of the Article 4 direction made by the London Borough of Bromley on 17th January 2022 in relation to development consisting of Class MA change of use from commercial, business and service (Class E) use to residential (Class C3) for Lower Sydenham Locally Significant Industrial Site

The Secretary of State for Levelling Up, Housing and Communities, in exercise of the powers conferred by paragraph 1(13) of Schedule 3 of the Town and Country Planning (General Permitted Development) (England) Order 2015 (as amended) and of all other powers enabling him in that behalf, makes the following direction:

Interpretation

- 1. In this Direction-
- " General Permitted Development Order" means the Town and Country Planning (General Permitted Development) (England) Order 2015 (as amended); and

"Article 4 direction" means the Direction made by the London Borough of Bromley under Article 4 of the General Permitted Development Order on 17th January 2022 in respect of development consisting of a change of use of a building and any land within its curtilage from a use falling within Class E (commercial, business and service) of Part A, Schedule 2 to the Town and Country Planning (Use Classes) Order 1987 to a use falling within Class C3 (dwellinghouses) of Schedule 1 of that Order, namely development which is permitted by Class MA as inserted into Part 3 of Schedule 2 to the General Permitted Development Order. The Article 4 direction relates to Lower Sydenham Locally Significant Industrial Site within the London Borough of Bromley.

Direction

- 2. The Secretary of State hereby directs that the Article 4 direction is modified as follows:
- 3. Instead of the Article 4 direction applying to land described in the plan attached to that direction, comprising Lower Sydenham Locally Significant Industrial Site within the London Borough of Bromley, it shall apply only to the land specified in this Direction.
- 4. The specified land is the areas outlined in red on the attached map.
- 5. For the avoidance of doubt, any land outside the areas outlined is not covered by this Direction.

Entry into force

Jooma Awrey

Joanna Averley Chief Planner

1:2,250 right and database rights 2023. Ordnance Survey 1000 ed

Map showing Article 4 direction coverage of Lower Sydenham Locally Significant Industrial Site within the London Borough of Bromley

Modification of the Article 4 direction made by the London Borough of Bromley on 17th January 2022 in relation to development consisting of Class MA change of use from commercial, business and service (Class E) use to residential (Class C3) for Mottingham Town Centre

The Secretary of State for Levelling Up, Housing and Communities, in exercise of the powers conferred by paragraph 1(13) of Schedule 3 of the Town and Country Planning (General Permitted Development) (England) Order 2015 (as amended) and of all other powers enabling him in that behalf, makes the following direction:

Interpretation

- 1. In this Direction-
- " General Permitted Development Order" means the Town and Country Planning (General Permitted Development) (England) Order 2015 (as amended); and

"Article 4 direction" means the Direction made by the London Borough of Bromley under Article 4 of the General Permitted Development Order on 17th January 2022 in respect of development consisting of a change of use of a building and any land within its curtilage from a use falling within Class E (commercial, business and service) of Part A, Schedule 2 to the Town and Country Planning (Use Classes) Order 1987 to a use falling within Class C3 (dwellinghouses) of Schedule 1 of that Order, namely development which is permitted by Class MA as inserted into Part 3 of Schedule 2 to the General Permitted Development Order. The Article 4 direction relates to Mottingham Town Centre within the London Borough of Bromley.

Direction

- 2. The Secretary of State hereby directs that the Article 4 direction is modified as follows:
- 3. Instead of the Article 4 direction applying to land described in the plan attached to that direction, comprising Mottingham Town Centre within the London Borough of Bromley, it shall apply only to the land specified in this Direction.
- 4. The specified land is the areas outlined in red on the attached map.
- 5. For the avoidance of doubt, any land outside the areas outlined is not covered by this Direction.

Entry into force

Jooma Awrey

Joanna Averley Chief Planner

Map showing Article 4 direction coverage of Mottingham Town Centre within the London Borough of Bromley



Modification of the Article 4 direction made by the London Borough of Bromley on 17th January 2022 in relation to development consisting of Class MA change of use from commercial, business and service (Class E) use to residential (Class C3) for Leith Hill, St Pauls Cray neighbourhood centre

The Secretary of State for Levelling Up, Housing and Communities, in exercise of the powers conferred by paragraph 1(13) of Schedule 3 of the Town and Country Planning (General Permitted Development) (England) Order 2015 (as amended) and of all other powers enabling him in that behalf, makes the following direction:

Interpretation

- 1. In this Direction-
- " General Permitted Development Order" means the Town and Country Planning (General Permitted Development) (England) Order 2015 (as amended); and

"Article 4 direction" means the Direction made by the London Borough of Bromley under Article 4 of the General Permitted Development Order on 17th January 2022 in respect of development consisting of a change of use of a building and any land within its curtilage from a use falling within Class E (commercial, business and service) of Part A, Schedule 2 to the Town and Country Planning (Use Classes) Order 1987 to a use falling within Class C3 (dwellinghouses) of Schedule 1 of that Order, namely development which is permitted by Class MA as inserted into Part 3 of Schedule 2 to the General Permitted Development Order. The Article 4 direction relates to Leith Hill, St Pauls Cray neighbourhood centre, within the London Borough of Bromley.

Direction

- 2. The Secretary of State hereby directs that the Article 4 direction is modified as follows:
- 3. Instead of the Article 4 direction applying to land described in the plan attached to that direction, comprising Leith Hill, St Pauls Cray neighbourhood centre, within the London Borough of Bromley, it shall apply only to the land specified in this Direction.
- 4. The specified land is the areas outlined in red on the attached map.
- 5. For the avoidance of doubt, any land outside the areas outlined is not covered by this Direction.

Entry into force

Jooma Awrey

Joanna Averley Chief Planner

Map showing Article 4 direction coverage of Leith Hill, St Pauls Cray neighbourhood centre, within the London Borough of Bromley



Modification of the Article 4 direction made by the London Borough of Bromley on 17th January 2022 in relation to development consisting of Class MA change of use from commercial, business and service (Class E) use to residential (Class C3) for Main Road, St Pauls Cray neighbourhood centre

The Secretary of State for Levelling Up, Housing and Communities, in exercise of the powers conferred by paragraph 1(13) of Schedule 3 of the Town and Country Planning (General Permitted Development) (England) Order 2015 (as amended) and of all other powers enabling him in that behalf, makes the following direction:

Interpretation

- 1. In this Direction-
- " General Permitted Development Order" means the Town and Country Planning (General Permitted Development) (England) Order 2015 (as amended); and

"Article 4 direction" means the Direction made by the London Borough of Bromley under Article 4 of the General Permitted Development Order on 17th January 2022 in respect of development consisting of a change of use of a building and any land within its curtilage from a use falling within Class E (commercial, business and service) of Part A, Schedule 2 to the Town and Country Planning (Use Classes) Order 1987 to a use falling within Class C3 (dwellinghouses) of Schedule 1 of that Order, namely development which is permitted by Class MA as inserted into Part 3 of Schedule 2 to the General Permitted Development Order. The Article 4 direction relates to Main Road, St Pauls Cray neighbourhood centre, within the London Borough of Bromley.

Direction

- 2. The Secretary of State hereby directs that the Article 4 direction is modified as follows:
- 3. Instead of the Article 4 direction applying to land described in the plan attached to that direction, comprising Main Road, St Pauls Cray neighbourhood centre, within the London Borough of Bromley, it shall apply only to the land specified in this Direction.
- 4. The specified land is the areas outlined in red on the attached map.
- 5. For the avoidance of doubt, any land outside the areas outlined is not covered by this Direction.

Entry into force

Jooma Awrey

Joanna Averley Chief Planner

Map showing Article 4 direction coverage of Main Road, St Pauls Cray neighbourhood centre, within the London Borough of Bromley

